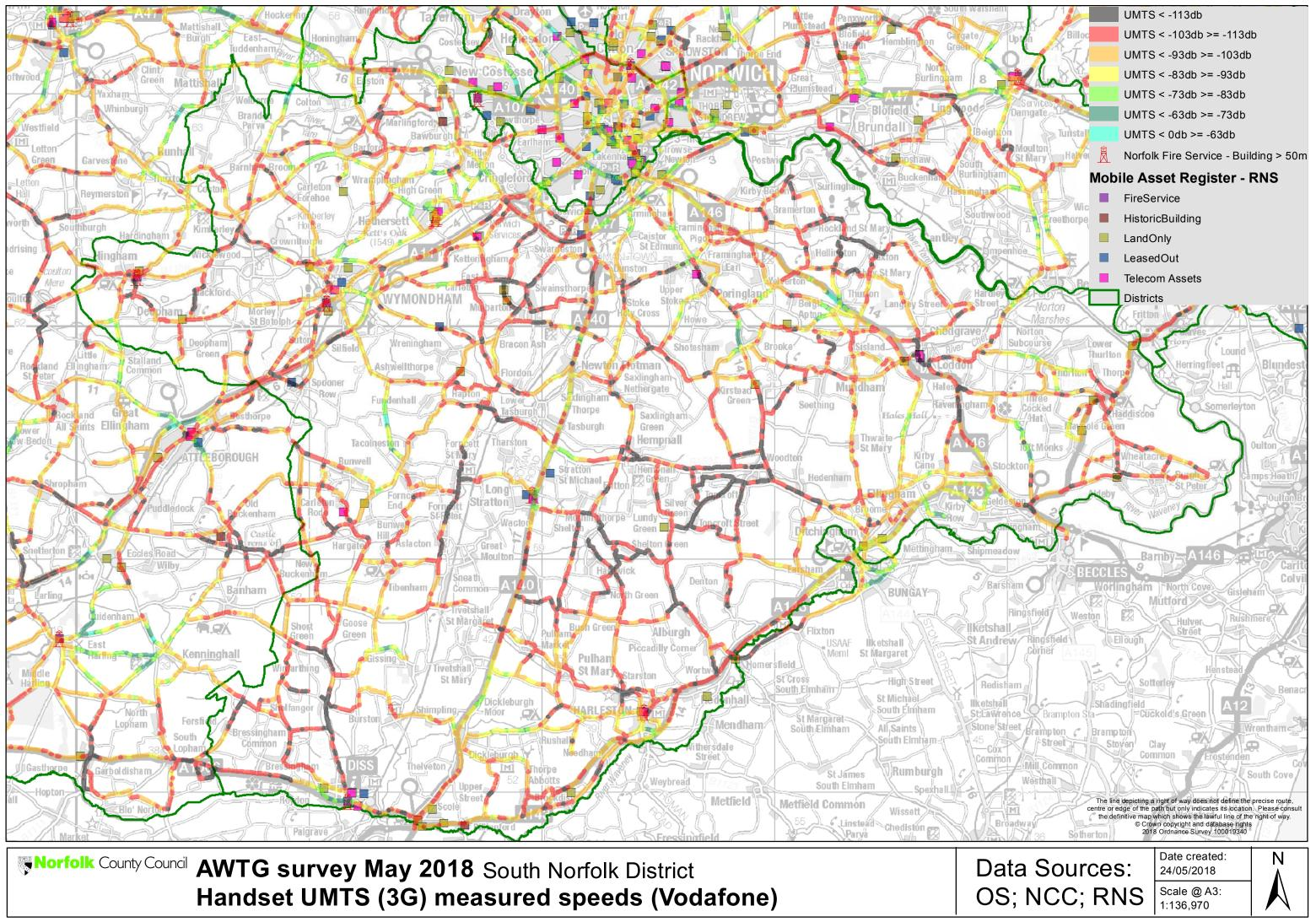
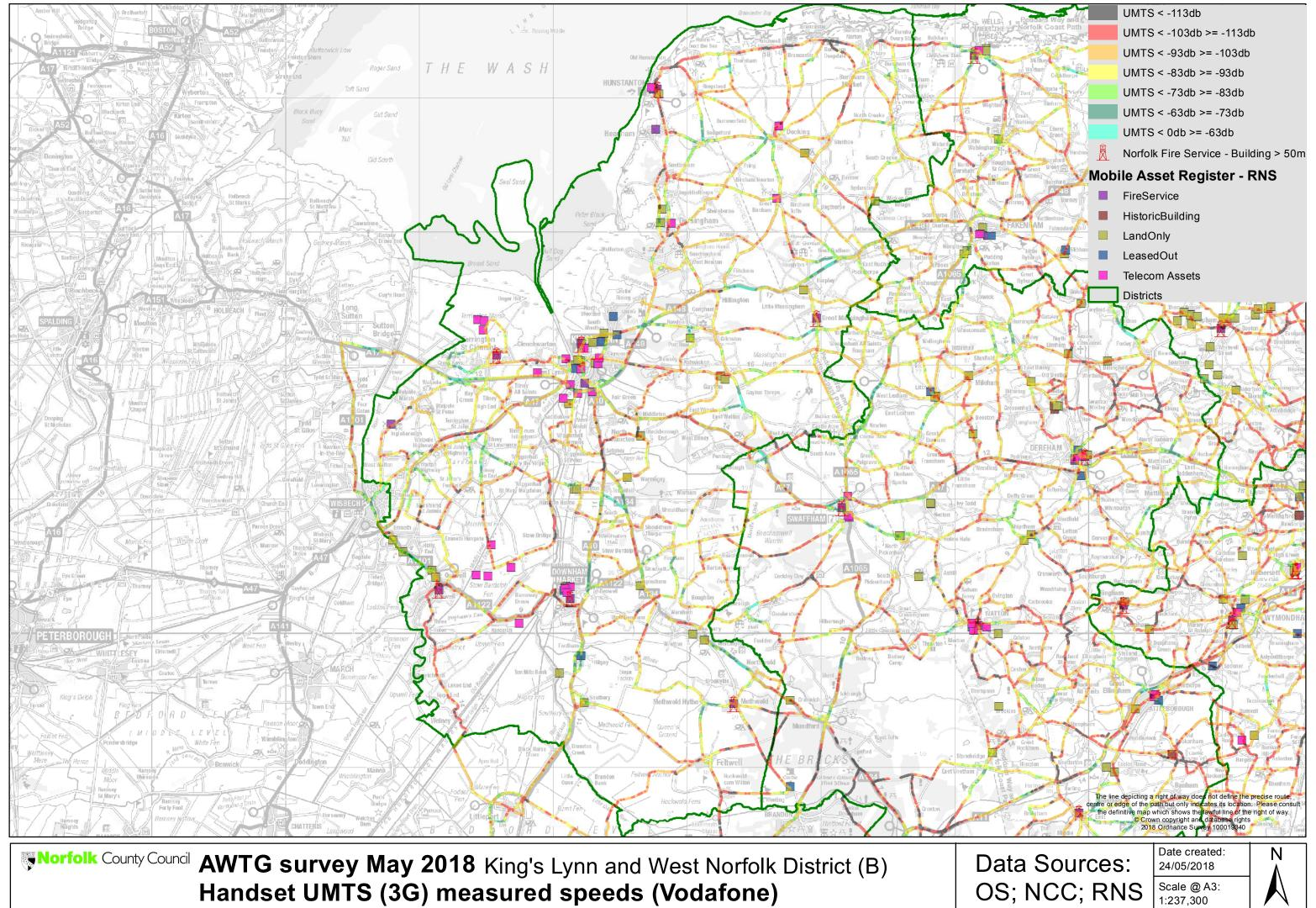
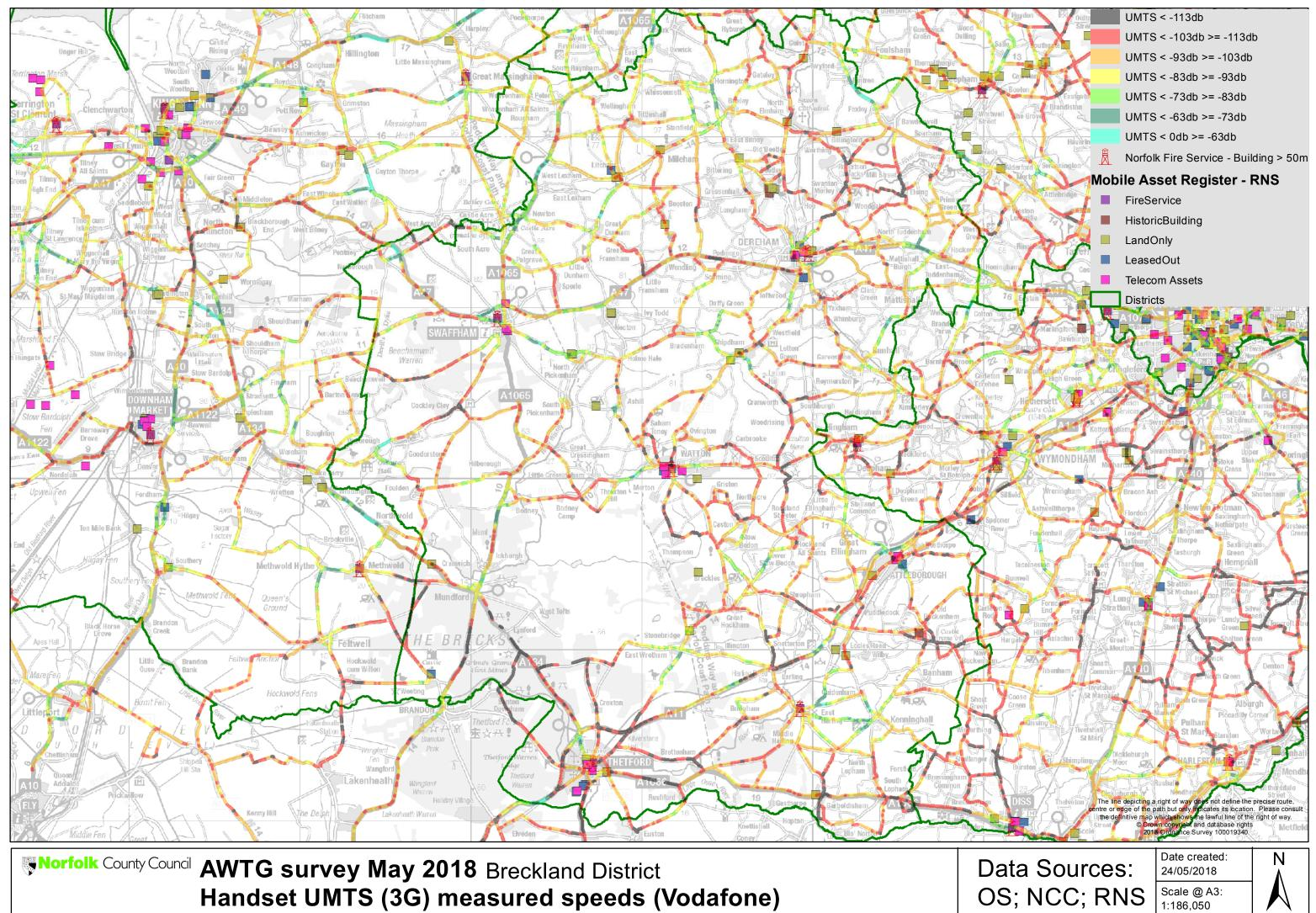


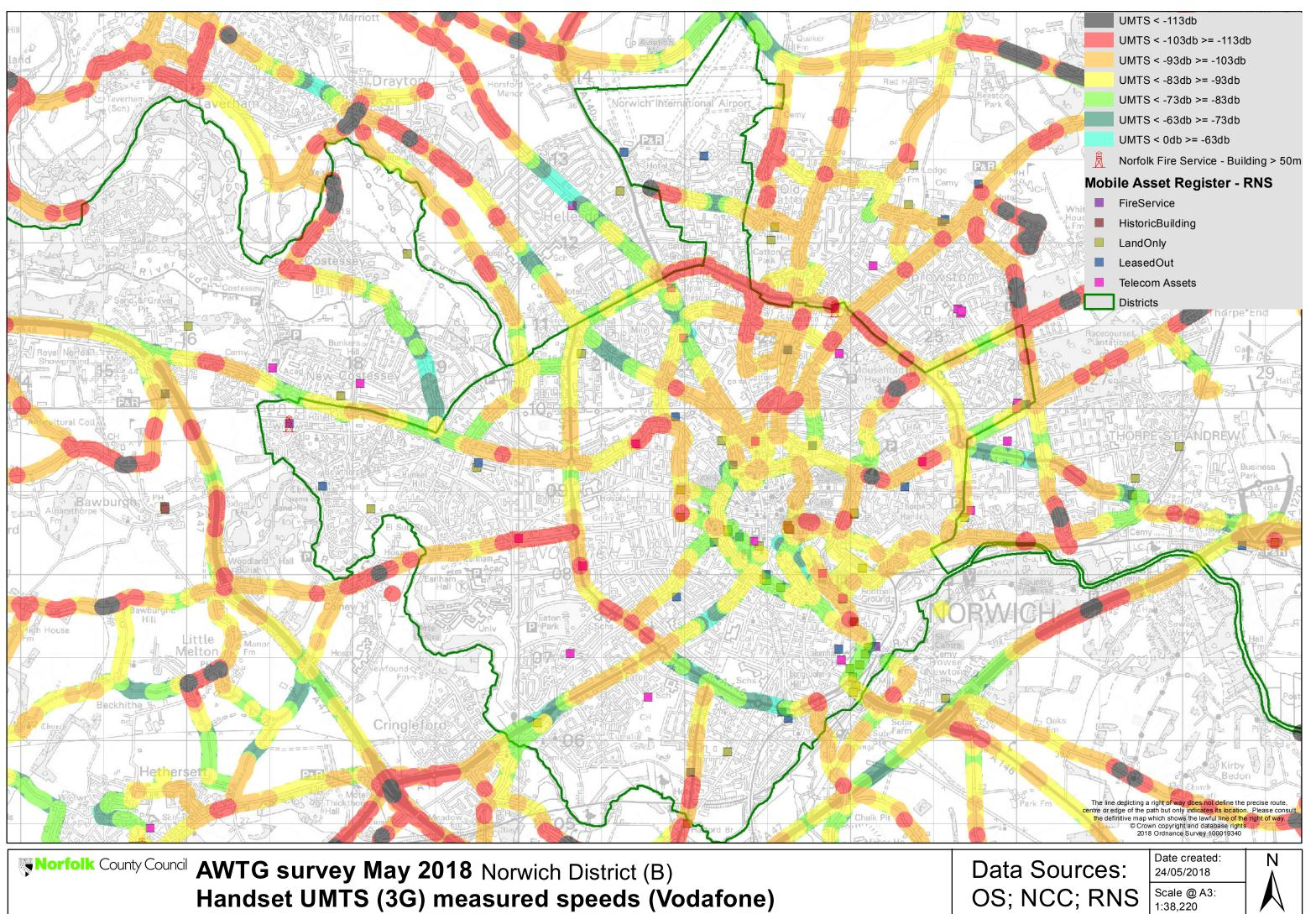
	UMTS < -113db
	UMTS < -103db >= -113db
	UMTS < -93db >= -103db
	UMTS < -83db >= -93db
	UMTS < -73db >= -83db
	UMTS < -63db >= -73db
	UMTS < 0db >= -63db
Â	Norfolk Fire Service - Building > 50m
Mobi	ile Asset Register - RNS
	FireService
	HistoricBuilding
	LandOnly
	LeasedOut
	Telecom Assets
	Districts
Coroby Sands	
Wind Farm	
< <u> </u>	
YARMOUTH	
ent	
Sea	
Sea	
	depicting a right of way does not define the precise route, dge of the path but only indicates its location. Please consult
	initive map which shows the lawful line of the right of way. © Crown copyright and database rights
	2018 Ordnance Survey 100019340
ata Sources	Date created: N 24/05/2018
S; NCC; RN	IS Scale @ A3: 1:92,580

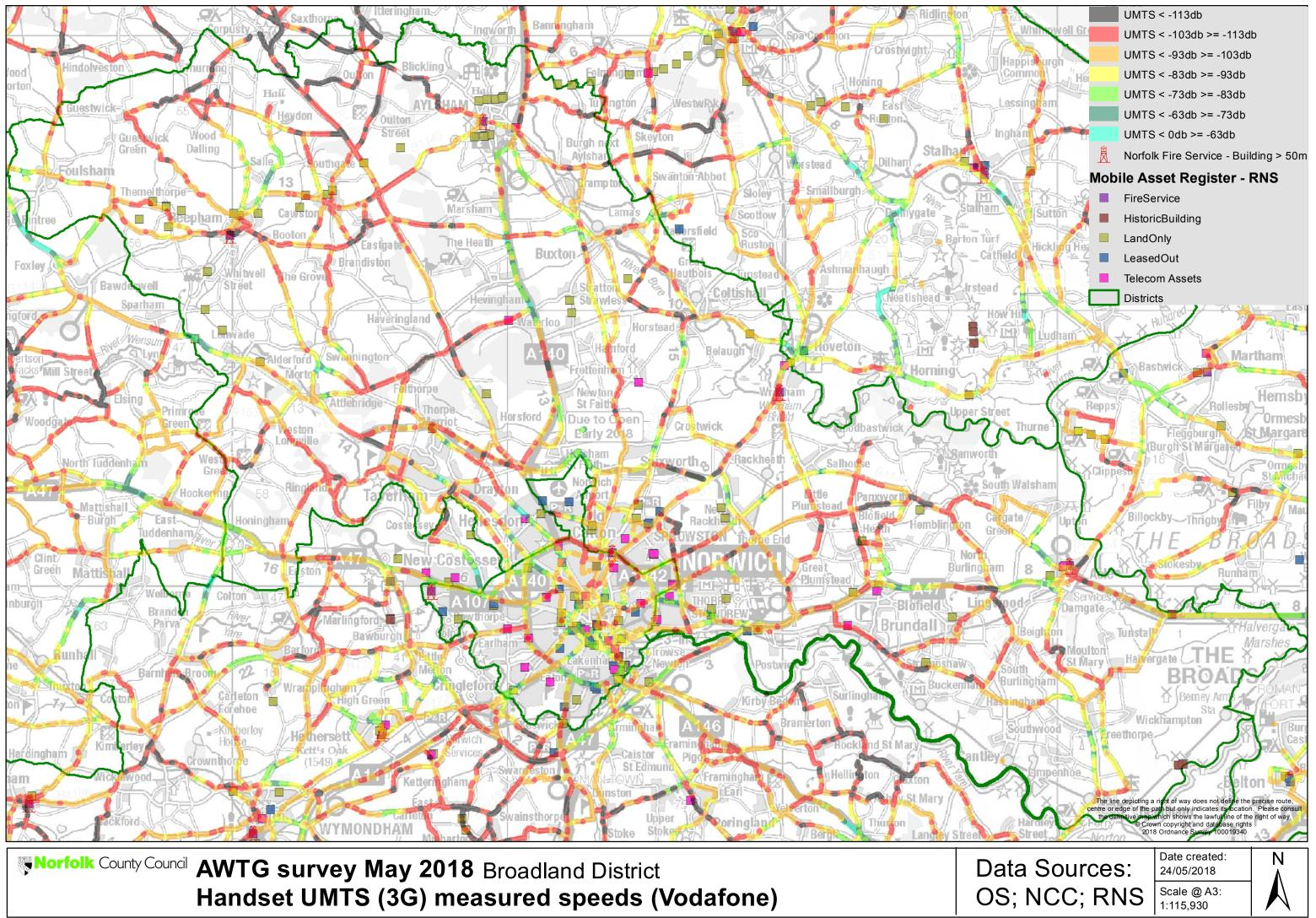


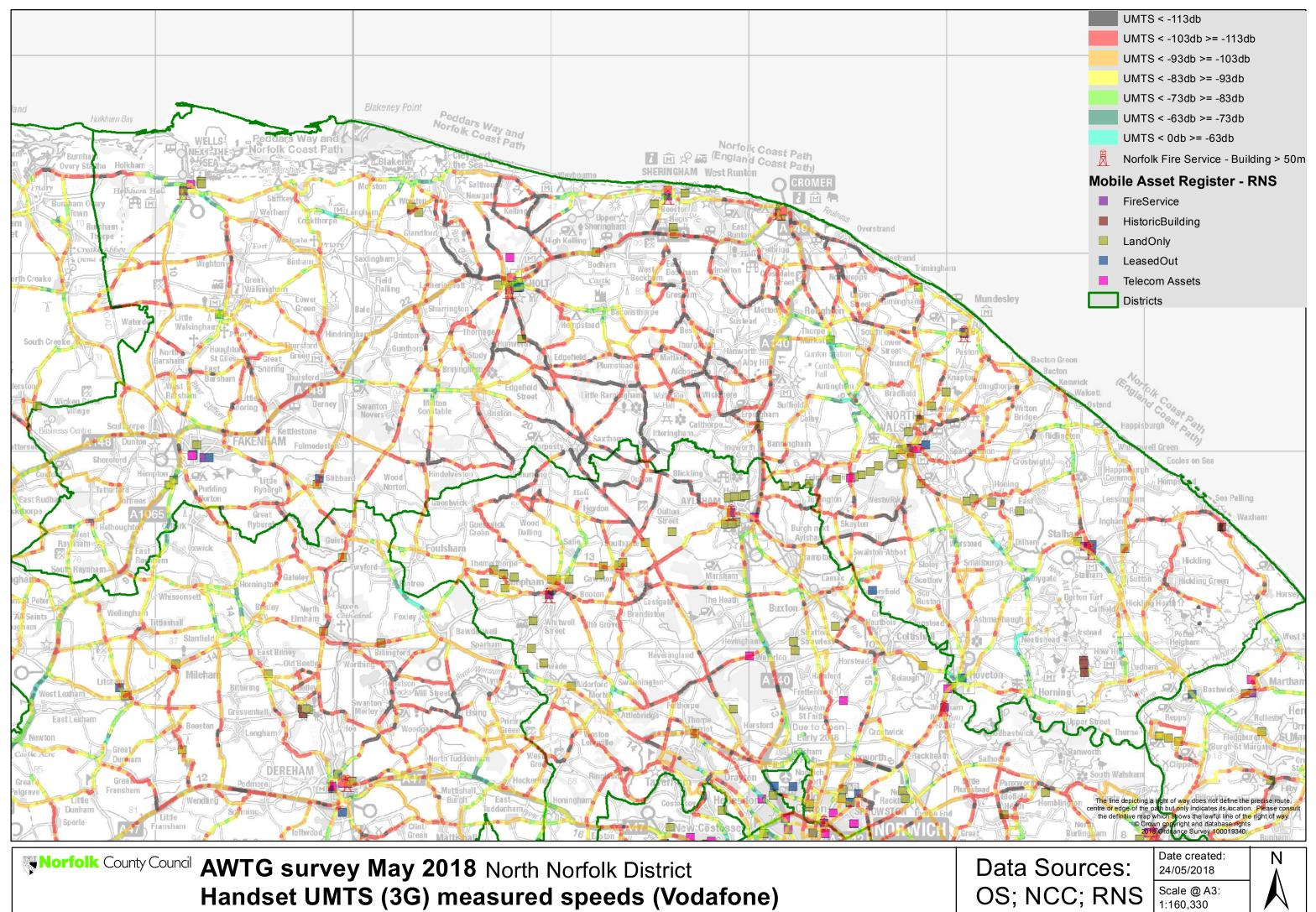




Handset UMTS (3G) measured speeds (Vodafone)







Handset UMTS (3G) measured speeds (Vodafone)