Norfolk Coast Path Gorleston to Great Yarmouth

Access Tested

2017

Route Summary

A 3 mile section of the coast path, connecting Gorleston seafront to the bustling town of Great Yarmouth by a route alongside the River Yare

Route Description

This stretch of the coast path has been audited to support people accessing the countryside and improve quality of life. The walk audit checked for potential accessibility difficulties along the route. Maps are provided on p6-9 showing point numbers which correspond to photos and descriptions of these areas so that you can decide if this walk is suitable for you.

Start at Gorleston Beach and follow the sea wall along Quay Road until you reach the Lifeboat Station, then continue north along Riverside Road. We suggest wheelchair users divert onto the High Street via Dock Tavern Lane. From the top of the lookout you are back on the Coast Path, continue north along the High Road until you reach Southtown Road. Finally head north along the footway of Southtown Road for two miles until the section ends at Haven Bridge.

The surfaces are man-made and firm, although road repairs have made some stretches of Southtown Road uneven.

This entirely urban route runs alongside or close to the River Yare's flood defence wall, with steps at various points over this defensive structure, also there are forty steps at Williamson's Lookout.

Steps are an absolute barrier to wheelchair users, so we have suggested two alternative routes shown in pink. The first avoids the steps near the lifeboat station and wheelchair users are diverted along Riverside Road.

The other diversion uses Dock Tavern Lane to avoid the steps at Williamson's Lookout. This is the least steep way up from the riverside but still presents a sustained 1:11 gradient.

Start point: Gorleston Beach Car Park, Grid Ref: TG5308 0359

Distance: 3 mile linear

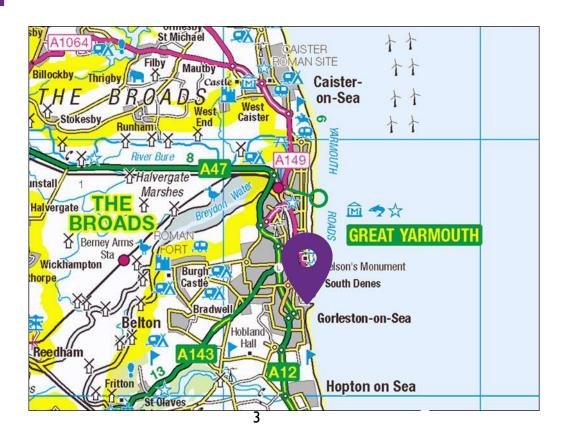
Accessible facilities

Gorleston beach, Lifeboat station and Southtown Road


By car: Gorleston beach car park and near the Lifeboat station

By bus: Gorleston High Street:

travelineeastanglia.co.uk



Points of Interest





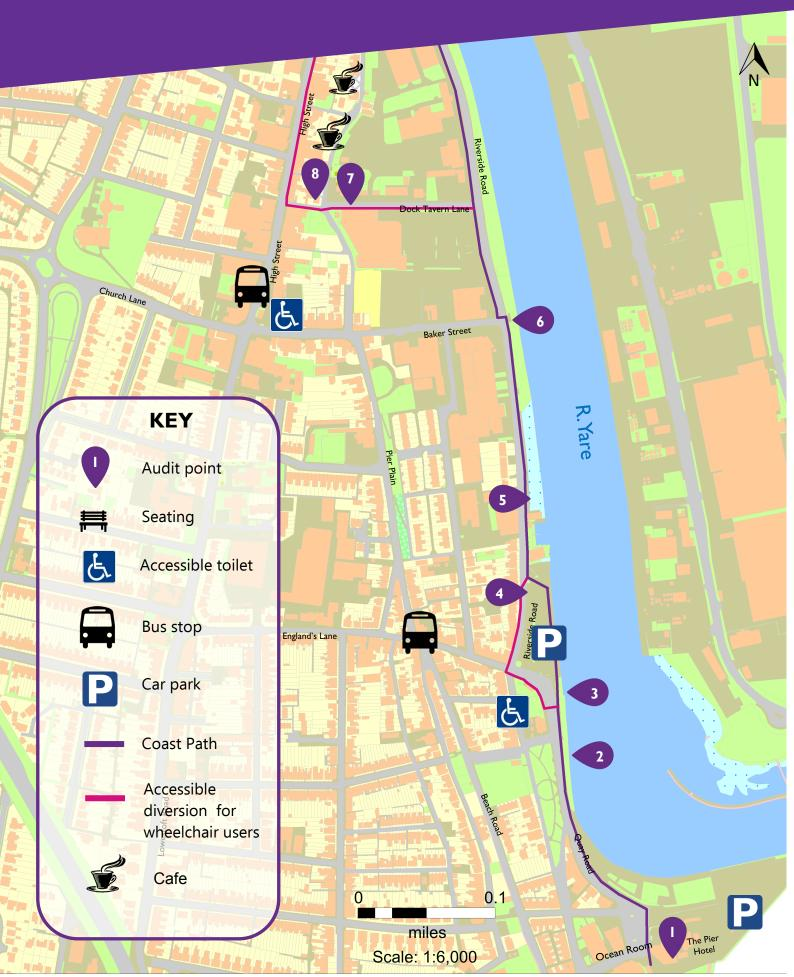
Seaman's Mission

Haven Bridge & Town Hall

e Priory Gardens

ľ

Gorleston Beach & High St



High St & Beccles Rd



Beccles Rd & Southtown Rd



Southtown Rd & Haven Bridge



Accessibility Information



Start point looking north towards Gorleston Lighthouse



Here the coast path is orientated between the sea walls, but wheelchair users must use the roadside pavement as there are steps at the far end



Steps with handrails. Wheelchair users to detour along route shown in pink



Route follows Riverside Road. Take care as there is shared use with traffic with only narrow pavement to the eastern side of the road.



Obstruction on footway. Wheelchair users will have to share the road with traffic



Wheelchair users to detour along High Street via Dock Tavern Lane to avoid steps and steep gradients



The gradient on the dropped and blistered kerb is 1:8



Gradient on Horsey Lane averages 1:11. This is sustained for 42m




Short stretch of 1:7 gradient before a dropped kerb



View from Williamson's Lookout, where the detour joins the coast path proper. There are 2 steps down to the lookout point



Width restriction of 820mm



Step over 15mm and obstruction on footway



Walkway along Bollard Quay. There are five width restrictions of 650mm with surface breaks

15

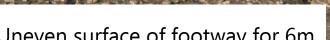
Width restriction of 800mm



Width restriction of 950mm with uneven surface



Sustained cross gradient of 1:11 for 32m



Uneven surface of footway for 6m

| 7

9

Uneven surface at road crossing of Southtown Road with step of 40mm on dropped kerb



Uneven surface for 8m

Nigers.

8

Very uneven potholed road surface on the junction on Southtown Road and Sefton Lane



Disclaimer

The information given for this route is based on findings on the day of the audit and may vary according to the time of year and the weather. This document gives information about the condition of trails in order to help people choose routes to explore, but it is up to the individual to decide whether or not the route is suitable for their ability.

Try more Trails

Four long-distance trails leave from Great Yarmouth. As well as the coast path, three other routes traverse the edges of Breydon Water - The Wherryman's Way, Weavers Way and Angles Way. Find out more at **www.norfolktrails.co.uk**



111111

Norfolk County Council

To find out more about Norfolk Trails visit www.norfolk.gov.uk/trails

© Crown copyright & database rights 2017 Ordnance Survey 100019340

