Appendix A

UNCERTAINTY LOG





Norwich Western Link Project No.: 70067230 | Our Ref No.: 70067230-003 Norfolk County Council **WSP** March 2021

Model Reference	Application Number	Site Name	Easting	Northing	District	Uncertainty	Landuse	Site Type	Unit	Total Size	Total Jobs	TotalDwell / Beds / Area	2025Jobs	2025Dwell / Beds / Sqm	2040Jobs	2040Dwell / Beds / Sqm	2050Jobs	2050Dwells / Beds / Sqn	Associated Infrastructure
A1	3PL/2017/0996/O	Attleborough Sue (emp)	603995	293679	Breckland	Near Certain	A1	Retail	SQM	2600	173	0	0	0	173	0	173	0	New link road between London Road and Buckenham road to south of Attleborough with roundabout junctions
A2	3PL/2017/0996/O	Attleborough Sue (emp)	603995	293679	Breckland	Near Certain	A2	Financial	SQM	1400	88	0	0	0	88	0	88	0	New link road between London Road and Buckenham road to south of Attleborough with roundabout junctions
A3	3PL/2017/0996/O	Attleborough Sue (emp)	603995	293679	Breckland	Near Certain	D1	Leisure	SQM	2100	8	0	0	0	8	0	8	0	New link road between London Road and Buckenham road to south of Attleborough
A4	3PL/2017/0996/O	Attleborough Sue (res)	603995	293679	Breckland	Near Certain	C3	Residential	Dwellings	4000	0	4000	0	1320	0	4000	0	4000	with roundabout junctions New link road between London Road and Buckenham road to south of Attleborough
A5	3PL/2015/0546/O	Former Grampian Food Site	605582	294976	Breckland	Near Certain	C3	Residential	Dwellings	165	0	165	0	54	0	165	0	165	with roundabout junctions Priority junction onto Buckenham Road
A6 A7	3PL/2012/0958/H 3PL/2017/1615/D	Land at London Road Land North of Norwich Road	603220 605798	293628 296177	Breckland Breckland	Near Certain Near Certain	C3	Residential Residential	Dwellings Dwellings	375 327	0	375 327	0	375 82	0	375 327	0	375 327	Priority junction onto London Road Priority junctions onto Norwich Road
A8	3PL/2016/0325/F	Land at Haverscroft House Farm	603402	294093	Breckland	Near Certain	C3	Residential	Dwellings	200	0	200	0	50	0	200	0	200	Priority junction onto London Road
A9 A10	3PL/2016/1454/H 3PL/2017/0563/O	Former Malthouse Westfield Road	599490 599482	313161 311559	Breckland Breckland	Near Certain Near Certain	C3	Residential Residential	Dwellings Dwellings	127 100	0	127 100	0	32 25	0	127 100	0	127 100	#N/A priority junction onto Westfield Road
A11 A12	3PL/2015/1487/O 3PL/2016/1397/F	Land off Swanton Road Land at Greenfields Road	599514 600321	314166 312841	Breckland Breckland	Near Certain Near Certain	C3	Residential Residential	Dwellings Dwellings	216 279	0	216 279	0	54 70	0	216 279	0	216 279	Access from new roundabout on Swanton Road Completion of link between Greenfields Road and Wheatcroft Way
A13	3PL/2015/1155/O	Land off Sporle Road	582546	309510	Breckland	Near Certain	C3	Residential	Dwellings	130	0	130	0	40 46	0	130	0	130	Priority junction on Sporle Road
A14 A15	3PL/2015/0917/0 3PL/2017/1487/0	Norwich Road, Swaffham Land to the West of Brandon Road	582975 581911	309061 307314	Breckland Breckland	Near Certain Near Certain	C3 A1	Residential Retail	Dwellings SQM	185 650	43	185 0	9	0	0 43	185 0	43	185 0	Priority junction on Norwich Road Access from creation of 4th leg onto existing roundabout
A16 A17	3PL/2017/1487/O 3PL/2017/1487/O	Land to the West of Brandon Road Land to the West of Brandon Road	581911 581911	307314 307314	Breckland Breckland	Near Certain Near Certain	C2 C3	Residential Residential	Beds Dwellings	104 160	21 0	104 160	0	0 40	0	0 160	0	104	Access from creation of 4th leg onto existing roundabout Access from creation of 4th leg onto existing roundabout
A18	3PL/2019/0270/D	Land to the north of Norwich Road Swaffham	582844	309080	Breckland	Near Certain	C3	Residential	Dwellings	165	0	165	0	41	0	165	0	165	Priority junction on Norwich Road
A19	3PL/2019/0713/D	Land to the west of Watton Road Swaffham	582559	307511	Breckland	Near Certain	C3	Residential	Dwellings	175	0	175	0	44	0	175	0	175	Access through earlier phase and existing priority junctions onto Brandon Road
A20	3PL/2011/0805/O	Land North of Red House Norwich Road, Thetford, Croxton & Kilverstone	587697	284986	Breckland	Near Certain	C3	Residential	Dwellings	5000	0	5000	0	1250	0	5000	0	5000	3 x Traffic signals at A1075 Norwich Rd, signals at Croxton Rd, priority at Kilverstone Rd. Improvement at A1075/A1066 roundabout and at A11 junctions.
A21	3PL/2011/0805/O	Land North of Red House Norwich Road, Thetford, Croxton & Kilverstone	587697	284986	Breckland	Near Certain	B1,B2,B8	Mixed Business	SQM	22500	360	0	72	0	360	0	360	0	3 x Traffic signals at A1075 Norwich Rd, signals at Croxton Rd, priority at Kilverstone Rd. Improvement at A1075/A1066 roundabout and at A11 junctions.
A22	3PL/2017/1576/D	Land North of Red House Norwich Road, Thetford, Croxton & Kilverstone	588421	284311	Breckland	Near Certain	C3	Residential	Dwellings	343	0	343	0	69	0	343	0	343	Part of Thetford SUE - application from new signal junction onto Norwich Road - built
A23 A24	3PL/2018/0952/O 3PL/2015/0254/O	Land at Thetford Road Land south of Mallard Road	591708 590754	300673 300332	Breckland Breckland	Near Certain Near Certain	C3	Residential Residential	Dwellings Dwellings	180 177	0	180 177	0	36 35	0	180 177	0	180 177	Access from new roundabout and priority junction on Thetford Road. Access through existing housing estate to Mallard Road roundabout
A25	3PL/2011/0088/D	Former RAF Radar Site	592322	300498	Breckland	Near Certain	C3	Residential	Dwellings	113	0	113	0	113	0	113	0	113	access from mini-roundabout on Norwich Road - built
A26 A27	3PL/2016/0084/F LP[025]011	Lancaster Avenue Land to the west of Shipdham Road	593402 595539	300512 311802	Breckland Breckland	Near Certain More than likely	C3 C3	Residential Residential	Dwellings Dwellings	106 130	0	106 130	0	21 80	0	106 130	0	106 130	Access from existing roundabout and priority junction onto Norwich Road. #N/A
A28 A29	LP[025]023 LP[025]030	Land off Shipdham Road Land to the east of Shipdham Road	595539 595539	311802 311802	Breckland Breckland	More than likely More than likely	C3	Residential Residential	Dwellings Dwellings	210 290	0	210 290	0	60 115	0	210 290	0	210 290	#N/A #N/A
A30	LP[097]009	Land to the east of Brandon Road	581933	306859	Breckland	More than likely	C3	Residential	Dwellings	175	0	175	0	75	0	175	0	175	#N/A
A31 A32	LP[097]010 LP[097]018	Land to the south of Norwich Road Land to the north of Norwich Road	582667 582380	308865 309562	Breckland Breckland	More than likely More than likely	C3	Residential Residential	Dwellings Dwellings	185 165	0	185 165	0	85 65	0	185 165	0	185 165	#N/A #N/A
A33 A34	3PL/2019/0722/F 3PL/2017/1552/F	Shipdham Airfield Industrial Estate Trox UK Ltd,Caxton Way Thetford	598093 585439	307117 282462	Breckland Breckland	Near Certain Near Certain	B2 B8	Industrial Warehouse	SQM SQM	980 1841	11 9	0	11 9	0	11 9	0	11 9	0	#N/A #N/A
A35	3PL/2017/0840/O	Tulip Viking, Caxton Road, Thetford	585439	282462	Breckland	Near Certain	B1a	Office	SQM	557	19	0	19	0	19	0	19	0	#N/A
A36 A37	3PL/2017/0840/O 3PL/2019/1167/O	Tulip Viking, Caxton Road, Thetford Land to the west of Caxton Way Thetford	585439 585439	282462 282462	Breckland Breckland	Near Certain Near Certain	B1,B8 B1	Mixed Business Business	SQM SQM	13338 5000	85 44	0	17 9	0	85 44	0	85 44	0	#N/A #N/A
A38 A39	3PL/2019/1167/O 3PL/2019/1167/O	Land to the west of Caxton Way Thetford Land to the west of Caxton Way Thetford	585439 585439	282462 282462	Breckland Breckland	Near Certain Near Certain	B2 B8	Industrial Warehouse	SQM SQM	5000 5000	56 25	0	11 5	0	56 25	0	56 25	0	#N/A #N/A
A40	3PL/2012/1045/O, 3PL/2017/0773/D	Quantrill Structural Engineers Ltd Church Road, Griston IP25 6QA	594279	299152	Breckland	Near Certain	B2	Industrial	SQM	270	3	0	3	0	3	0	3	0	#N/A
A41 B1	3PL/2012/1045/O, 3PL/2017/0773/D 20140787	Quantrill Structural Engineers Ltd Church Road, Griston IP25 6QA Land to North of, Springfield, Acle, Norwich, NR13 3JW	594279 640498	299152 310435	Breckland Broadland	Near Certain Near Certain	B1 C3	Business Residential	SQM Dwellings	390 6	3	6	0	1	0	6	0	6	#N/A N/A
B2 B3	20152044 20172189	Land to North of, Springfield, Acle, Norwich, NR13 3JW Land north of Norwich Road, Acle, Norwich	640608 639738	310555 310382	Broadland Broadland	Near Certain Near Certain	C3	Residential Residential	Dwellings Dwellings	4 140	0	4 140	0	1 132	0	4 140	0	4 140	N/A Access from creation of 4th leg onto existing roundabout
B4	20180941	Land Adj. Hillside Farm,,,, Reedham Road, Acle, Norwich, NR13 3DF	640113	310009	Broadland	Near Certain	C3	Residential	Dwellings	30	0	30	0	30	0	30	0	30	N/A
B5 B6	20140298 20161711	Land North of, Sir William's Lane,, Aylsham, Norwich Aegel House, Burgh Road, Aylsham, Norwich, NR11 6AS	619925 619959	326947 326643	Broadland Broadland	Near Certain Near Certain	C3	Residential Residential	Dwellings Dwellings	40 22	0	40 22	0	40 22	0	40 22	0	40 22	N/A N/A
B7	20141710	Land Adj. 20, Yarmouth Road, Blofield, Norwich, NR13 4JS	633095	309389	Broadland	Near Certain	C3	Residential	Dwellings	6	0	6	0	6	0	6	0	6	N/A
B8 B9	20150262 20150700	Former Piggeries, Manor Farm, Yarmouth Road, Blofield, Norwich, NR13 4JS Garden Farm, Land South of Yarmouth Road and North of Lingwood Road, Blofield, Norw	632881 634055	_	Broadland Broadland	Near Certain Near Certain	C3	Residential Residential	Dwellings	13 21	0	13 21	0	13 21	0	13 21	0	13 21	N/A
B10 B11	20150794 20162199	Garden Farm, Phase 2, Land South of Yarmouth Road, Blofield, Norwich, NR13 4JG Land off Blofield Corner Road, Blofield Heath, Norwich	634044 632415	309591 311326	Broadland Broadland	Near Certain Near Certain	C3	Residential Residential	Dwellings Dwellings	20 36	0	20 36	0	20 36	0	20 36	0	20 36	N/A
B12	20172131	Land to the north of Yarmouth Road, Blofield, Norwich	632897	309699	Broadland	Near Certain	C3	Residential	Dwellings	163	0	163	0	163	0	163	0	163	Access from new priority junction on Yarmouth Road
B13 B14	20161483 20150082	Land at Yarmouth Road, Postwick/Brundall, Norwich Land North of Mead Close, Buxton With Lamas, Norwich, NR10 5EL	632163 622834	309115 322532	Broadland Broadland	More than Likely More than Likely	C3	Residential Residential	Dwellings Dwellings	155 20	0	155 20	0	88 20	0	155 20	0	155 20	Access from new priority junction on Yarmouth Road and link to Berryfields N/A
B15	CAW2	Land East of Gayford Road Land adj former Railway Line, Rectory Road, Coltishall, Norwich, NR12 7HR	613892	323813	Broadland	Reasonably Foreseeable	C3	Residential	Dwellings	20	0	20	0	0	0	20	0	20	N/A N/A
B16 B17	20170075 COL2	Land at Jordan's Scrapyard	627167 626864	320392 320101	Broadland Broadland	Near Certain Reasonably Foreseeable	C3	Residential Residential	Dwellings Dwellings	30 30	0	30 30	0	30 30	0	30 30	0	30 30	N/A
B18 B19	20150991 20170196	Land adj St Marys Care Home, North Walsham Road, Spixworth, Norwich, NR12 7BZ Former David Rice Hospital Site, Drayton High Road, Drayton, Norwich	625330 618971	315119 313031	Broadland Broadland	Near Certain Near Certain	C3	Residential Residential	Dwellings Dwellings	18 29	0	18 29	0	18 10	0	18 29	0	18 29	N/A requires construction of right turn lane at former hospital access
B20	20170212	Land off Drayton High Road, Drayton, Norwich	618329	313346	Broadland	Near Certain	C3	Residential	Dwellings	71	0	71	0	71	0	71	0	71	access from new priority junction onto Drayton High Road
B21	DRA1	Land Adj., Hall Lane, Drayton, Norwich	618149	314151	Broadland	Near Certain	C3	Residential	Dwellings	200	0	200	0	25	0	200	0	200	Access from new priority junctions onto Hall Lane and School Road with connecting link road
B22 B23	DRA2 20160632	Land East of School Road Aitchison Brothers Garage, 75 The Green, Freethorpe, Norwich, NR13 3NY	618150 640946		Broadland Broadland	Hypothetical Near Certain	C3	Residential Residential	Dwellings Dwellings	20 19	0	20 19	0	0	0	20 19	0	20 19	N/A N/A
B24	FRE1	Land north of Palmers Lane	641074	305422	Broadland	More than Likely	C3	Residential	Dwellings	10	0	10	0	9	0	10	0	10	N/A
B25 B26	20130906 20160808	Land at Former Little Plumstead Hospital, Hospital Road, Great Little Plumstead, Norwicl Little Plumstead Hospital West, Hospital Road, Little Plumstead, Norwich, NR13 5EW	630676 630676	310735 310735	Broadland Broadland	Near Certain Near Certain	C3	Residential Residential	Dwellings Dwellings	21 35	0	21 35	0	0 35	0	21 35	0	21 35	N/A N/A
B27 B28	20161151 20171999	Land to the North East Side of, Church Road, Great Plumstead, Norwich Land off Rosebery Road, Great Plumstead, Norwich, NR13 5EA	630041 630396	310186 309924	Broadland Broadland	Near Certain Near Certain	C3	Residential Residential	Dwellings Dwellings	11 22	0	11 22	0	11 22	0	11 22	0	11 22	N/A N/A
B29	20171514	Phase 1, Royal Norwich Golf Club, Drayton High Road, Hellesdon, Norwich, NR6 5AH	620504		Broadland	Near Certain	C3	Residential	Dwellings	95	0	95	0	95	0	95	0	95	Accessed from new junction onto Drayton High Road - built
B30	20151770	Royal Norwich Golf Club, Drayton High Road, Hellesdon, Norwich, NR6 5AH	620504	311520	Broadland	Near Certain	C3	Residential	Dwellings	892	0	892	0	267	0	892	0	892	Post phase 1 accessed via traffic signal cross road junction at A1067 west of existing new access and a priority junction (more likely than consented roundabout) at Hospital Lane. A1067/Middleton's Lane signals to be improved & A1067 right turn to Sweetbriar Rd to be improved.
B31		Land at Hospital Grounds, southwest of Drayton Road	619863 618787		Broadland	Reasonably Foreseeable	C3 C3	Residential	Dwellings Dwellings	300	0	300 254	0	25	0	300	0	300	Principal access via priority junction with right turn facility east of Hammond Rd. Em Accessed from new roundabout on Holt Road - built
	20161770 20181136	Land West of Holt Road, Horsford, Norwich	619519	315462	Broadland Broadland	Near Certain Near Certain	C3	Residential Residential	Dwellings	254 84	0	84	0	254 84	0	254 84	0	254 84	N/A
B34 B35	HNF1 20160525	Land East of Manor Road Offices, Atlas Works, Norwich Road, Lenwade, Norwich, NR9 5SL	621924 611331		Broadland Broadland	Near Certain Hypothetical	C3	Residential Residential	Dwellings Dwellings	69 22	0	69 22	0	69 0	0	69 22	0	69 22	N/A N/A
B36	20171116	Oaks Lane, Postwick, Norwich, NR13 5HD	629418	307952	Broadland	Near Certain	C3	Residential	Dwellings	12	0	12	0	12	0	12	0	12	N/A
B37 B38	20151061 871709	Land at Station Road, Reedham, Norwich New Road, Reepham	610102 610293	323497 323399	Broadland Broadland	Near Certain Reasonably Foreseeable	C3	Residential Residential	Dwellings Dwellings	19 9	0	19 9	0	19 0	0	19 9	0	19 9	N/A N/A
B39	REP1	Land off Broomhill Lane	609508	322498	Broadland	More than Likely	C3	Residential	Dwellings	120	0	120	0	20	0	120	0	120	Access from existing junction - no additional infrastructure
B40 B41	20161643 20150188	Land West of Burlingham Road, South Walsham, Norwich, NR13 6DN Former Hamper People, 31, Norwich Road, Strumpshaw, Norwich, NR13 4AG	636011 635350	312863 308039	Broadland Broadland	Near Certain Near Certain	C3	Residential Residential	Dwellings Dwellings	21 10	0	21 10	0	21 10	0	21 10	0	21 10	N/A N/A
B42	20171622	Land at Mill Road, Strumpshaw, Norwich	635137	307809	Broadland	Near Certain	C3	Residential	Dwellings	10	0	10	0	10	0	10	0	10	N/A
B43	20181400	1-4 Station Road, Swannington, Norwich, NR9 5SY	613090	31/852	Broadland	Near Certain	C3	Residential	Dwellings	6	0	6	0	6	0	6	0	6	N/A

						T													I have a second and a second an
B44	20172148	Land off Beech Avenue, Taverham, Norwich	615325	314396	Broadland	Near Certain	C3	Residential	Dwellings	93	0	93	0	93	0	93	0	93	Accessed from new junction onto Beech Avenue and change of priority of junction with Ringland Lane
B45	20151132	Oasis Sport and Leisure Centre, 4 Pound Lane, Thorpe St Andrew, Norwich, NR7 0UB	627435	310098	Broadland	Hypothetical	C3	Residential	Dwellings	27	0	27	0	0	0	27	0	27	N/A
B46	20160423	Land at Griffin Lane,, Thorpe St Andrew, Norwich	627521		Broadland	More than Likely	C3	Residential	Dwellings	71	0	71	0	0	0	71	0	71	Requires construction of new roundabout and closure of existing junction between
B47 B48	20160425 20170811	Pinebanks,9, Yarmouth Road, Thorpe St Andrew, Norwich, NR7 0EA 27 Yarmouth Road, Thorpe St Andrew, Norwich, NR7 0EE	625810 625648		Broadland Broadland	More than Likely Near Certain	C3	Residential Residential	Dwellings Dwellings	231 25	0	231 25	0	0 25	0	231 25	0	231 25	Access from existing junction - no additional infrastructure N/A
B49	20090886	Land at Brook Farm & Laurel Farm, Green Lane, Thorpe St Andrew, Norwich	628362		Broadland	More than Likely	C3	Residential	Dwellings	600	0	600	0	22	0	600	0	600	Roundabout & - construction of link road from Middle Road to Plumstead Road
B50	20161058	Land to the North of Sprowston and Old Catton, Btn Wroxham Road & St Faiths Road, Sp	625086		Broadland	More than Likely	C3	Residential	Dwellings	733	0	733	0	600	0	733	0	733	creation of link road between Wroxham Road and St Faiths Lane with new junctions
B51	20161058	Land to the North of Sprowston and Old Catton, Btn Wroxham Road & St Faiths Road, Sp			Broadland	More than Likely	C3	Residential	Dwellings	2787	0	2787	0	18	0	2787	0	2787	creation of link road between Wroxham Road and St Faiths Lane with new junctions
B52	20142051	Phase 4, Blue Boar Lane, Sprowston, Norwich	625746		Broadland	Near Certain	C3	Residential	Dwellings	66	0	66	0	66	0	66	0	66	accessed from existing infrastructure
B53	20131787	Phase 5, Blue Boar Lane, Sprowston, Norwich	625792	312326	Broadland	Near Certain	C3	Residential	Dwellings	1	0	1	0	1	0	1	0	1	accessed from existing infrastructure accessed from link road constructed between Salhouse Road (traffic signals) and
B54	20130209	Phase 1a - Part 1, Land at Blue Boar Lane, Sprowston, Norwich	626245	311767	Broadland	Near Certain	C3	Residential	Dwellings	115	0	115	0	102	0	115	0	115	Wroxham Road (roundabout)
B55	20130224	Phase 1a - Part 2, Land at Blue Boar Lane, Sprowston, Norwich	626245	311767	Broadland	Near Certain	C3	Residential	Dwellings	54	0	54	0	48	0	54	0	54	see above
B56	20160751	HH3 & HH4, Land at Blue Boar Lane, Sprowston, Norwich	626245	311767	Broadland	Near Certain	C3	Residential	Dwellings	254	0	254	0	226	0	254	0	254	see above
B57	20160912	Parcel P3, Land at Blue Boar Lane, Sprowston, NR7 8RT	626245	_	Broadland	Near Certain	C3	Residential	Dwellings	144	0	144	0	128	0	144	0	144	see above
B58	20160911 20160928	Parcel P4, Land at Blue Boar Lane, Sprowston, Norwich, NR7 8RT	626245		Broadland	Near Certain	C3	Residential	Dwellings	109 150	0	109	0	97	0	109	0	109	see above
B59 B60	20160928	Parcel TW2, Land at Blue Boar Lane, Sprowston, Norwich, NR7 8RN Parcels TW3 & TW4, Land at Blue Boar Lane, Sprowston, Norwich, NR7 8RN	626245 626245	_	Broadland Broadland	Near Certain Near Certain	C3	Residential Residential	Dwellings	128	0	150 128	0	134 114	0	150 128	0	150 128	see above
B61	20141725	Land East of, Buxton Road, Spixworth, Norwich	624070		Broadland	Near Certain	C3	Residential	Dwellings	225	0	225	0	20	0	225	0	225	accessed from priority junction onto Buxton Road
B62	20151591	Land off Salhouse Road, Rackheath	628982	313082	Broadland	Near Certain	C3	Residential	Dwellings	29	0	29	0	29	0	29	0	29	N/A
B63	20171906	Land off Salhouse Road, Rackheath, Norwich, NR13 6PE	628982		Broadland	Near Certain	C3	Residential	Dwellings	10	0	10	0	10	0	10	0	10	N/A
B64	20152035	Land South of Moorsticks, Buxton Road, Spixworth, Norwich	624050		Broadland	Near Certain	C3	Residential	Dwellings	19	0	19	0	19	0	19	0	19	N/A
B65 B66	20152081 20160395	Land off Green Lane West, Rackheath, Norwich Land South of Green Lane East, Rackheath, Norwich	628041 628514	313375 312256	Broadland Broadland	More than Likely Near Certain	C3	Residential Residential	Dwellings	50 157	0	50 157	0	25 147	0	50 157	0	50 157	N/A accessed from new priority junction onto Salhouse Road
500	20100373	Earla South of Green Earle East, Nachheam, Norwich	020314	312230	Dioddidila	Near certain	- 03	Residential	Direnings	137		107		147	Ů	157		137	
B67	20160498	Land South of Salhouse Road, Sprowston, Norwich P1	627269	311370	Broadland	Near Certain	C3	Residential	Dwellings	243	0	243	0	200	0	243	0	243	accessed from new priority junctions onto Salhouse Road and creation of part of link
																			road between Salhouse Road and Plumstead Road via signal controlled junction
B68	20160498	Land South of Salhouse Road, Sprowston, Norwich P2	627269	311370	Broadland	Near Certain	C3	Residential	Dwellings	560	0	560	0	410	0	560	0	560	see above
B69	20170104	Land South of Salhouse Road, Sprowston, Norwich	627277	311153	Broadland	Near Certain	C3	Residential	Dwellings	380	0	380	0	190	0	380	0	380	requires construction of signal junction onto Salhouse Road and partial creation of link road between Salhouse Road and Plumstead Road
B70	20161896	Racecourse Plantation, Plumstead Road East, Thorpe St Andrew, Norwich, NR7 9LW	626731	310425	Broadland	More than Likely	C3	Residential	Dwellings	300	0	300	0	290	0	300	0	300	Accessed from new prioty junctions onto Plumstead Road East
B71			628693	309709		Near Certain	C3		Dwellings		0	272	0		0	272	0		, , ,
D/I	20180193	Land North of Smee Lane, Great Plumstead, Norwich	020093	307707	Broadland	ivedi Certaifi	LS.	Residential	Dweilings	272	U	212	U	20	U	212	U	272	Creation of replacement for Green Lane with access from existing roundabout
B72	20180194	Land North of Smee Lane, Great Plumstead, Norwich	628693	309709	Broadland	Near Certain	C3	Residential	Dwellings	11	0	11	0	2	0	11	0	11	Creation of replacement for Green Lane with access from existing roundabout
B73	20180920	Land at St Faiths Road, Old Catton, Norwich	622976		Broadland	Near Certain	C3	Residential	Dwellings	328	0	328	0	295	0	328	n	328	access from new link road between Meteor Close and St Faiths Road
B73 B74	GT11	Land at Straiths Road, Old Catton, Norwich Land East of Broadland Business Park	628660		Broadland	More than Likely	C3	Residential	Dwellings	328	0	328	0	295	0	328	0	315	Link between new junction at Middle Road Road and Smee Lane roundabout
B75	GT11	Land East of Broadland Business Park	628660	_	Broadland	More than Likely	C3	Residential	Dwellings	235	0	235	0	0	0	235	0	235	Link between new junction at Middle Road Road and Smee Lane roundabout
B76	GT13	Norwich RFU	624616	313483	Broadland	Reasonably Foreseeable	C3	Residential	Dwellings	250	0	250	0	20	0	250	0	250	Access via Beeston Park link road/infrastructure
B77	GT16	North Rackheath		314297	Broadland	Reasonably Foreseeable	C3	Residential	Dwellings	3000	0	3000	0	50	0	2539	0	3834	requires new roundabout onto Wroxham Road and link road to Green Lane.
B78 B79	GT18	Land South of Green Lane West	628159 626860		Broadland	More than Likely	C3	Residential	Dwellings	322 516	0	322	0	75 458	0	322 516	0	322	1 piority access at Salhouse Rd, 2 priority accesses at Green Lane West Phase 2 access all from Atlantic Ave via 2 existing roundabouts and 4 new priority ju
B80	GT20 GT21	White House Farm (North East) Land East of Broadland Business Park (North)	628644		Broadland Broadland	More than Likely Reasonably Foreseeable	C3	Residential Residential	Dwellings	350	0	516 350	0	20	0	350	0	516 350	No additional infrastructure, accessed via existing roundabout
B81	GT8	Land North of Plumstead Road	627597		Broadland	Reasonably Foreseeable	C3	Residential	Dwellings	45	0	45	0	45	0	45	0	45	New roundabout at Plumstead Rd, ultimately linking to Salhouse Rd at Atlantic Ave
B82	639643-309893	Acle, west of Acle Sation (ACL2), B1, B2, B8 employment element 1	639643	309893	Broadland	Reasonably Foreseeable	B1	Business	SQM	181	2	0	0	0	1	0	2	0	Priority access at Beighton Rd
B83		Acle, former station yard (ACL3) B2 1ha min	639643		Broadland	Reasonably Foreseeable	B2	Industrial	SQM	10000	111	0	0	0	74	0	111	0	Priority access at Beighton Rd
B84		Aylsham, Dunkirk Industrial Estate east, south of Banningham Roa	620566		Broadland	Reasonably Foreseeable	B2	Industrial	SQM	30000	333	0	0	0	222	0	333	0	Right turn lane improvement at A140
B85 B86	620007-327705 632897-309699	Aylsham, Dunkirk Industrial Estate west, south of Banningham Roa Blofield, South of A47/north of Yarmouth Road, employment elem	620007 632897	327705 309699	Broadland Broadland	Reasonably Foreseeable Reasonably Foreseeable	B2 B1	Industrial Business	SQM SQM	10000 4000	111 36	0	0	0	74 24	0	111	0	Right turn lane improvement at A140 accessed from priority junction provided by adjacent residential development
B87	602674-324280	Foulsham, Old Railway Yard, Station Road (FOU2), 1.1ha	602674		Broadland	Reasonably Foreseeable	B1.B2.B8	Mixed Business	SQM	11000	176	0	0	0	117	0	176	0	N/A
B88	627219-311301	Growth Triangle (GT7) Land south of salhouse Road Non residentia	627219	311301	Broadland	Reasonably Foreseeable	A1	Retail	SQM	0	0	0	0	0	0	0	0	0	Not known
B89	621014-314536	Horsham St Faith, North of Norwich Airport (HNF2) B1, B2, B8; 35h	621014		Broadland	Reasonably Foreseeable	B1,B2,B8	Mixed Business		350000	5600	0	0	0	3733	0	5600	0	NDR/A140 north roundabout
B90	621272-315278	Horsham St Faith, Abbey Farm (HNF3) B1, B2, B8, 2.9ha	621272		Broadland	Reasonably Foreseeable	B1,B2,B8	Mixed Business	SQM	29000	464	0	0	0	309	0	464	0	#N/A
B91 B92	610102-323497 610102-323497	Reepham, former station yard (REP2), employment element Reepham, former station yard (REP2), employment element	610102 610102	323497 323497	Broadland Broadland	Near Certain Near Certain	A1 C2	Retail Residential	SQM SQM	418 148	28 12	0	0	0	0	0	28 12	0	Existing access at Station Rd Existing access at Station Rd
B93	628391-309029	Thorpe St Andrew, Thorpe Business Park (TSA1) B1, B2, B8, 45.9ha	628391	309029	Broadland	Reasonably Foreseeable	B1,B2,B8	Mixed Business	SQM	459000	7344	0	1469	0	7344	0	7344	0	Existing access Existing access
B94	628297-309770	Growth Triangle, Broadland Business Park north (GT9)	628297	309770	Broadland	Reasonably Foreseeable	B1	Business	SQM	7800	69	0	0	0	69	0	69	0	N/A
B95	0	Growth Triangle, Broadland Business Park north (GT9)	628297	309770	Broadland	Reasonably Foreseeable	B2,B8	Mixed Business	SQM	49700	343	0	0	0	343	0	343	0	N/A
B96	628988-308874	Growth Triangle, Broadland Gate (GT10)	628988	308874	Broadland	Reasonably Foreseeable	B1,B8	Mixed Business	SQM	42000	269	0	67	0	269	0	269	0	N/A
B97 B98	0	Growth Triangle, Broadland Gate (GT10) Growth Triangle, Broadland Gate (GT10)	628988	308874 308874	Broadland Broadland	Reasonably Foreseeable Reasonably Foreseeable	A1,A2,A3,A4 C1	Retail Residential	SQM Beds	4500 100	109 20	0	27	0	109 20	0	109 20	0	N/A N/A
B99	0	Growth Triangle, Broadland Gate (GT10)		308874	Broadland	Near certain	A1	Retail	SQM	1200	80	0	80	0	80	0	80	0	N/A
B100	0	Growth Triangle, Broadland Gate (GT10)	628988	308874	Broadland	Reasonably Foreseeable	C1,A3,A4,D	Mixed Retail		2100	19	0	5	0	19	0	19	0	N/A
B101	628988-308874	Growth Triangle, Land East of Broadland Business Park (GT11)	628988		Broadland	Reasonably Foreseeable	Primary School	Primary School		20000		20000	0	0	0	0	0	20000	No additional infrastructure, accessed via existing roundabout
B102	GT12	GT12 North Sprowston and Old Catton	625807		Broadland	Reasonably Foreseeable	B1,B2,B8	Mixed Business		16000	256	0	41	0	256	0	256	0	#N/A
	GT16 LDO	North Rackheath Food Enterprise Park Honingham	628747 612085		Broadland Broadland	Reasonably Foreseeable Near Certain	B1,B2,B8 B2,B8	Mixed Business Mixed Business	_	250000 153000	4000 1055	0	0 348	0	2640 696	0	4000 1055	0	requires new roundabout onto Wroxham Road and link road to Green Lane. #N/A
B104		Land east of the A140 and north of the NDR, Horsham St Faith		314569	Broadland	Near Certain	B1,B2,B8	Mixed Business		350000	5600	0	896	0	4480	0	5600	0	#N/A
B106	20171001	Taverham, land at Fir Covert Road 5.6ha (TAV1) Supermarket, PFS,	615648	315151	Broadland	Near Certain	B1	Business	SQM	650	56	0	56	0	56	0	56	0	Traffic signal junction at A1067/Fir Covert Rd/Beech Ave
	20171001	Taverham, land at Fir Covert Road 5.6ha (TAV1) Supermarket, PFS,		315151	Broadland	Near Certain	A1	Retail	SQM	6295	360	0	360	0		0	360	0	Traffic signal junction at A1067/Fir Covert Rd/Beech Ave
	20171001 20171001	Taverham, land at Fir Covert Road 5.6ha (TAV1) Supermarket, PFS, Taverham, land at Fir Covert Road 5.6ha (TAV1) Supermarket, PFS,		315151 315228	Broadland Broadland	Near Certain Near Certain	A5 A1	Food Retail	SQM SQM	1587 1715	91 114	0	91 114	0	91 114	0	91 114	0	Traffic signal junction at A1067/Fir Covert Rd/Beech Ave Traffic signal junction at A1067/Fir Covert Rd/Beech Ave
	20171001	Taverham, land at Fir Covert Road 5.6ha (TAV1) Supermarket, PFS, Taverham, land at Fir Covert Road 5.6ha (TAV1) Supermarket, PFS.		315228	Broadland	Near Certain Near Certain	A3.A4	Mixed Business		1587	91	0	91	0	91	0	91	0	Traffic signal junction at A 1067/Fir Covert Rd/Beech Ave Traffic signal junction at A1067/Fir Covert Rd/Beech Ave
	20171001	Taverham, land at Fir Covert Road 5.6ha (TAV1) Supermarket, PFS,		315228	Broadland	Near Certain	A1,A3,B1	Mixed Business		3252	126	0	126	0	126	0	126	0	Traffic signal junction at A1067/Fir Covert Rd/Beech Ave
B112	612600-310745	Food Hub Easton Phase 1		310745	Broadland	Near Certain	B2,B8	Mixed Business		1388.888889	10	0	0	0	10	0	10	0	N/A
	632265-309240		632265		Broadland	Near Certain	C3	Residential	Dwellings	155	0	155	0	0	0	155	0	155	Priority junctions at Yarmouth Rd and Berryfields
B114	632475-309505		632475 623023	_	Broadland Norwich	Near Certain Reasonably Foreseeable	B2 C3	Industrial Residential	SQM Dwellings	63 1200	0	0 1200	0	0	0	0 1200	0	1200	Priority junctions at Yarmouth Rd and Berryfields Access to Anglia Square site from extant highway network; multi storey car park acce
C1		IAnglia Square (7)			Norwich	Reasonably Foreseeable	C3	Residential	Dwellings	1200	0	1200	0	0	0	9	0	9	0
	623023-309408	Anglia Square (7) Argyle Street (3)	623716					Residential	Dwellings	100	0	100	0	0	0	100	0	100	Access via Woodcock Road
C2	623023-309408			310971	Norwich	Reasonably Foreseeable	C3	Residential											
C2 C3 C4	623023-309408 CC11 R21 R22	Argyle Street (3) Aylsham Road District Centre, 291-293 and land at Arminghall Clos Aylsham Road, 165-187 (3)	622069 622075	310971	Norwich	Reasonably Foreseeable	C3	Residential		20	0	20	0	0	0	20	0	20	0
C2 C3 C4 C5	623023-309408 CC11 R21 R22 R12	Argyle Street (3) Alysham Road District Centre, 291-293 and land at Arminghall Clos Alysham Road, 165-187 (3) Alysham Road, 261-277 (3)	622069 622075 622113	310971 310755	Norwich Norwich	Reasonably Foreseeable Reasonably Foreseeable	C3	Residential Residential	Dwellings	50	0	50	0	0	0	50	0	50	0
C2 C3 C4 C5 C6	623023-309408 CC11 R21 R22 R12 R23	Argyle Street (3) Aylsham Road District Centre, 291-293 and land at Arminghall Clos Aylsham Road, 165-187 (3) Aylsham Road, 261-277 (3) Aylsham Road, Former Pupil Referral Unit (3)	622069 622075 622113 622349	310971 310755 310336	Norwich Norwich Norwich	Reasonably Foreseeable Reasonably Foreseeable Reasonably Foreseeable	C3 C3 C3	Residential Residential Residential	Dwellings Dwellings	50 11		50 11	0	0	0	50 11		50 11	0 0 0
C2 C3 C4 C5 C6 C7	623023-309408 CC11 R21 R22 R12 R22 R12 C22 - Halls18/01315/F	Argyle Street (3) Aylsham Road District Centre, 291-293 and land at Arminghall Clos Aylsham Road, 165-187 (3) Aylsham Road, 261-277 (3) Aylsham Road, Former Pupil Referral Unit (3) Barn Road Car Park (3)	622069 622075 622113 622349 622484	310971 310755 310336 308880	Norwich Norwich Norwich Norwich	Reasonably Foreseeable Reasonably Foreseeable Reasonably Foreseeable Near Certain	C3 C3 C3	Residential Residential Residential Residential	Dwellings Dwellings Beds	50 11 302	0	50 11 302	0	0 0 302	0 0	50 11 302	0	50 11 302	0 0 0 Access via Barrack Street
C2 C3 C4 C5 C6 C7	623023-309408 CC11 R21 R22 R12 R22 R12 C22 - Halls18/01315/F	Argyle Street (3) Aylsham Road District Centre, 291-293 and land at Arminghall Clos Aylsham Road, 165-187 (3) Aylsham Road, 261-277 (3) Aylsham Road, Former Pupil Referral Unit (3)	622069 622075 622113 622349 622484	310971 310755 310336 308880 309338	Norwich Norwich Norwich	Reasonably Foreseeable Reasonably Foreseeable Reasonably Foreseeable	C3 C3 C3	Residential Residential Residential	Dwellings Dwellings	50 11	0	50 11	0 0	0	0	50 11	0	50 11	0
C2 C3 C4 C5 C6 C7	623023-309408 CC11 R21 R22 R12 R23 R23 C22 - Halls18/01315/F CC17a15/01927/O (new full consent post April 2	Argyle Street (3) Alysham Road District Centre, 291-293 and land at Arminghall Clos Alysham Road, 165-187 (3) Alysham Road, 261-277 (3) Alysham Road, Former Pupil Referral Unit (3) Barn Road Car Park (3) Barrack Street - CC17a St James Place (1a) New outline pp	622069 622075 622113 622349 622484 623717 623715 623385	310971 310755 310336 308880 309338 309436 307834	Norwich Norwich Norwich Norwich	Reasonably Foreseeable Reasonably Foreseeable Reasonably Foreseeable Near Certain Near Certain	C3 C3 C3 C3	Residential Residential Residential Residential Residential	Dwellings Dwellings Beds Dwellings	50 11 302 220	0 0	50 11 302 220	0 0 0	0 0 302 220	0 0 0 0	50 11 302 220	0	50 11 302 220	0
C2 C3 C4 C5 C6 C7 C8 C9 C10	623023-309408 CC11 R21 R22 R12 R23 C22 - Halls18/01315/F CC17a15/01927/O (new full consent post April 2) R16 CC2 CC3	Argyle Street (3) Aylsham Road District Centre, 291-293 and land at Arminghall Clos Aylsham Road, 165-187 (3) Aylsham Road, 261-277 (3) Aylsham Road, Former Pupil Referral Unit (3) Barn Road Car Park (3) Barrack Street - CC17a St James Place (1a) New outine pp Barrack Street, 126-128 Ber Street 147-153 (3) Ber Street, 10-14 (3)	622069 622075 622113 622349 622484 623717 623715 623385 623243	310971 310755 310336 308880 309338 309436 307834 308165	Norwich	Reasonably Foreseeable Reasonably Foreseeable Reasonably Foreseeable Near Certain Near Certain Reasonably Foreseeable Reasonably Foreseeable More than Likely	C3 C3 C3 C3 C3 C3 C3 C3	Residential Residential Residential Residential Residential Residential Residential Residential Residential	Dwellings Dwellings Beds Dwellings Dwellings Dwellings Dwellings	50 11 302 220 15 20 10	0 0 0 0 0	50 11 302 220 15 20 10	0 0 0 0 0	0 0 302 220 0 0	0 0 0 0 0	50 11 302 220 15 20 10	0	50 11 302 220 15 20 10	0
C2 C3 C4 C5 C6 C7 C8 C9 C10 C11	623023-309408 CC11 R21 R22 R12 R23 C22 - Halls18/01315/F CC17a15/01927/O (new full consent post April 20 R16 CC2 CC3 CC1	Argyle Street (3) Aylsham Road District Centre, 291-293 and land at Arminghall Clos Aylsham Road, 165-187 (3) Aylsham Road, 261-277 (3) Aylsham Road, Former Pupil Referral Unit (3) Barra Road Car Park (3) Barrack Street - CC17a St James Place (1a) New outine pp Barrack Street, 126-128 Ber Street 147-153 (3) Ber Street, 10-14 (3) Ber Street, 60-70 (3)	622069 622075 622113 622349 622484 623717 623715 623385 623243 623335	310971 310755 310336 308880 309338 309436 307834 308165 308027	Norwich Norwich Norwich Norwich Norwich Norwich Norwich Norwich Norwich	Reasonably Foreseeable Reasonably Foreseeable Reasonably Foreseeable Near Certain Near Certain Reasonably Foreseeable Reasonably Foreseeable More than Likely Reasonably Foreseeable	C3 C3 C3 C3 C3 C3 C3 C3 C3	Residential	Dwellings Dwellings Beds Dwellings Dwellings Dwellings Dwellings Dwellings Dwellings	50 11 302 220 15 20 10 20	0 0 0 0 0 0	50 11 302 220 15 20 10 20	0 0 0 0 0 0	0 0 302 220 0 0 10	0 0 0 0 0 0	50 11 302 220 15 20 10	0	50 11 302 220 15 20 10	0 0 0 0
C2 C3 C4 C5 C6 C7 C8 C9 C10 C11 C12 C13	623023-309408 CC11 R21 R22 R12 R23 CC2 - Halls18/01315/F CC17a15/01927/O (new full consent post April 2) R16 CC2 CC3 CC1 16/01266/F	Argyle Street (3) Aylsham Road District Centre, 291-293 and land at Arminghall Clos Aylsham Road, 165-187 (3) Aylsham Road, 261-277 (3) Aylsham Road, Former Pupil Referral Unit (3) Barn Road Car Park (3) Barrack Street - CC17a St James Place (1a) New outine pp Barrack Street, 126-128 Ber Street 147-153 (3) Ber Street, 10-14 (3) Ber Street, 10-10 (3) Ber Street, 113-119 (Scotts Yard)	622069 622075 622113 622349 622484 623717 623715 623385 623243 623335	310971 310755 310336 308880 309338 309436 307834 308165 308027 307942	Norwich	Reasonably Foreseeable Reasonably Foreseeable Reasonably Foreseeable Near Certain Near Certain Reasonably Foreseeable Reasonably Foreseeable More than Likely Reasonably Foreseable Near Certain	C3 C3 C3 C3 C3 C3 C3 C3 C3 C3 C3 C3	Residential	Dwellings Dwellings Beds Dwellings Dwellings Dwellings Dwellings Dwellings Dwellings Dwellings Dwellings	50 11 302 220 15 20 10 20 5	0 0 0 0 0 0	50 11 302 220 15 20 10 20 5	0 0 0 0 0 0	0 0 302 220 0 0 10 0 5	0 0 0 0 0 0 0	50 11 302 220 15 20 10 20 5	0 0 0 0 0 0 0 0	50 11 302 220 15 20 10 20 5	0 0 0 Access via Barrack Street 0 0 0 #N/A
C2 C3 C4 C5 C6 C7 C8 C9 C10 C11 C12 C13	623023-309408 CC11 R21 R22 R12 R23 CC2 - Halls18/01315/F CC17a15/01927/O (new full consent post April 2) R16 CC2 CC3 CC1 16/01266/F	Argyle Street (3) Aylsham Road District Centre, 291-293 and land at Arminghall Clos Aylsham Road, 165-187 (3) Aylsham Road, 261-277 (3) Aylsham Road, Former Pupil Referral Unit (3) Barra Road Car Park (3) Barrack Street - CC17a St James Place (1a) New outine pp Barrack Street, 126-128 Ber Street 147-153 (3) Ber Street, 10-14 (3) Ber Street, 60-70 (3)	622069 622075 622113 622349 622484 623717 623715 623385 623243 623335 623324 623480	310971 310755 310336 308880 309338 309436 307834 308165 308027	Norwich Norwich Norwich Norwich Norwich Norwich Norwich Norwich Norwich	Reasonably Foreseeable Reasonably Foreseeable Reasonably Foreseeable Near Certain Near Certain Reasonably Foreseeable Reasonably Foreseeable More than Likely Reasonably Foreseeable	C3 C3 C3 C3 C3 C3 C3 C3 C3 C3	Residential	Dwellings Dwellings Beds Dwellings Dwellings Dwellings Dwellings Dwellings Dwellings Dwellings Dwellings Dwellings	50 11 302 220 15 20 10 20	0 0 0 0 0 0	50 11 302 220 15 20 10 20	0 0 0 0 0 0	0 0 302 220 0 0 10	0 0 0 0 0 0	50 11 302 220 15 20 10 20	0	50 11 302 220 15 20 10	0 0 0 0
C2 C3 C4 C5 C6 C7 C8 C9 C10 C11 C12 C13 C14 C15 C16	623023-309408 CC11 R21 R22 R12 R23 R23 CC2 - Halls18/01315/F CC17a15/01927/O (new full consent post April 2) R16 CC2 CC3 CC1 16/01266/F 08/00671/F R14 (part06/00166/F	Argyle Street (3) Aylsham Road District Centre, 291-293 and land at Arminghall Clos Aylsham Road, 165-187 (3) Aylsham Road, 261-277 (3) Aylsham Road, Former Pupil Referral Unit (3) Barn Road Car Park (3) Barrack Street - CC17a St James Place (1a) New outine pp Barrack Street, 126-128 Ber Street, 147-153 (3) Ber Street, 10-14 (3) Ber Street, 60-70 (3) Ber Street, 60-70 (3) Ber Street, 113-119 (Scotts Yard) Bethel Street, 59, Labour Club site (1a)	622069 622075 622113 622349 622484 623717 623715 623385 623243 623335 623324 623480	310971 310755 310336 308880 309338 309436 307834 308165 308027 307942 307915 309117	Norwich	Reasonably Foreseeable Reasonably Foreseeable Reasonably Foreseeable Near Certain Near Certain Reasonably Foreseeable Reasonably Foreseeable More than Likely Reasonably Foreseeable Near Certain Reasonably Foreseeable	G3 G	Residential	Dwellings Dwellings Beds Dwellings Dwellings Dwellings Dwellings Dwellings Dwellings Dwellings Dwellings Dwellings	50 11 302 220 15 20 10 20 5	0 0 0 0 0 0 0	50 11 302 220 15 20 10 20 5	0 0 0 0 0 0 0 0	0 0 302 220 0 0 10 0 5	0 0 0 0 0 0 0 0	50 11 302 220 15 20 10 20 5	0 0 0 0 0 0 0 0	50 11 302 220 15 20 10 20 5	0 0 0 0
C2 C3 C4 C5 C6 C7 C8 C9 C10 C11 C12 C13 C14 C15 C16 C7 C10 C11 C12 C13	623023-309408 CC11 R21 R22 R12 R23 C22 - Halls18/01315/F CC17a15/01927/O (new full consent post April 2 R16 CC2 CC3 CC1 Id/01266/F 08/00671/F R14 (part) 6/00166/F R15 R14 (part) 18/00081/DEM	Argyle Street (3) Aylsham Road District Centre, 291-293 and land at Arminghall Clos Aylsham Road, 165-187 (3) Aylsham Road, 261-277 (3) Aylsham Road, 261-277 (3) Aylsham Road, Former Pupil Referral Unit (3) Barn Road Car Park (3) Barrack Street - CC17a St James Place (1a) New outine pp Barrack Street, 126-128 Ber Street, 126-128 Ber Street, 147-153 (3) Ber Street, 10-14 (3) Ber Street, 10-10 (3) Ber Street, 10-17 (3) Ber Street, 10-18 (3) Ber Street, 10-19 (3) Ber Street, 10-19 (50otts Yard) Bethel Street, 59, Labour Club site (1a) Bishop Bridge Road, 29-31 (Box and Barrell Site) (1a) Bishop Bridge Road, Egyptian Road and Ketts Hill, Iand at (3) Bishop Bridge Road, Iand east of (1a and 3) excl 29-31 Bishop Brid	622069 622075 622113 622349 622484 623717 623715 623385 623243 623324 623480 624119 624122 624107	310971 310755 310336 308880 309338 309436 307834 308165 308027 307942 307915 309117 309166 309057	Norwich	Reasonably Foreseeable Reasonably Foreseeable Reasonably Foreseeable Near Certain Near Certain Reasonably Foreseeable Reasonably Foreseeable More than Likely Reasonably Foreseeable Near Certain Reasonably Foreseeable Reasonably Foreseeable Reasonably Foreseeable Reasonably Foreseeable Reasonably Foreseeable	C3 C	Residential	Dwellings Dwellings Beds Dwellings	50 111 302 220 15 20 10 20 5 6 20 30 30	0 0 0 0 0 0 0 0 0 0	50 11 302 220 15 20 10 20 5 6 20 30 30	0 0 0 0 0 0 0 0 0 0 0	0 0 302 220 0 0 10 0 5 0	0 0 0 0 0 0 0 0 0 0 0	50 11 302 220 15 20 10 20 5 6 20 30	0 0 0 0 0 0 0 0 0 0	50 11 302 220 15 20 10 20 5 6 20 30	0 0 0 0
C2 C3 C4 C5 C6 C7 C8 C9 C10 C11 C12 C13 C14 C15 C16 C17 C18	623023-309408 CC11 R21 R22 R12 R23 C22 - Halls18/01315/F CC17a15/01927/O (new full consent post April 2) R16 CC2 CC3 CC1 I6/01266/F 08/00671/F R14 (part)6/00166/F R15 R14 (part) 18/00081/DEM R42	Argyle Street (3) Aylsham Road District Centre, 291-293 and land at Arminghall Clos Aylsham Road, 165-187 (3) Aylsham Road, 165-187 (3) Aylsham Road, 261-277 (3) Aylsham Road, Former Pupil Referral Unit (3) Barn Road Car Park (3) Barrack Street - CC17a St James Place (1a) New outline pp Barrack Street, 126-128 Ber Street, 176-128 Ber Street 147-153 (3) Ber Street 147-153 (3) Ber Street, 10-14 (3) Ber Street, 10-14 (3) Ber Street, 10-19 (3) Ber Street, 10-19 (50otts Yard) Bethel Street, 19, Labour Club site (1a) Bishop Bridge Road, 29-31 (Box and Barrell Site) (1a) Bishop Bridge Road, Egyptian Road and Ketts Hill, Iand at (3) Bishop Bridge Road, Iand east of (1a and 3) excl 29-31 Bishop Brid Bluebell Road, Bartram Mowers site (3, part 6b)	622069 622075 622113 622349 622484 623715 623715 623385 623243 623324 623324 623480 624119 624122 624107 619963	310971 310755 310336 308880 309338 309436 307834 308165 308027 307942 307915 309116 309057 309404	Norwich	Reasonably Foreseeable Reasonably Foreseeable Reasonably Foreseeable Reasonably Foreseeable Near Certain Reasonably Foreseeable Reasonably Foreseeable More than Likely Reasonably Foreseeable Near Certain Reasonably Foreseeable Reasonably Foreseeable Reasonably Foreseeable Reasonably Foreseeable Reasonably Foreseeable Reasonably Foreseeable	G G G G G G G G G G G G G G G G G G G	Residential	Dwellings Beds Dwellings Beds Dwellings	50 11 302 220 15 20 10 5 6 20 30 30 66	0 0 0 0 0 0 0 0 0 0 0	50 11 302 220 15 20 10 20 5 6 20 30 30	0 0 0 0 0 0 0 0 0 0 0	0 0 302 220 0 0 10 0 5 0 0 0 0	0 0 0 0 0 0 0 0 0 0 0 0	50 11 302 220 15 20 10 20 5 6 20 30 30 66	0 0 0 0 0 0 0 0 0 0	50 11 302 220 15 20 10 20 5 6 20 30 30 66	0 0 0 0
C2 C3 C4 C5 C6 C7 C8 C9 C10 C11 C12 C13 C14 C15 C16 C17 C18 C19	623023-309408 CC11 R21 R22 R12 R23 C22 - Halls18/01315/F CC17a15/01927/O (new full consent post April 2) R16 CC2 CC3 CC1 16/01266/F 08/00671/F R14 (part06/00166/F R15 R14 (part) 18/00081/DEM R42 R37	Argyle Street (3) Aylsham Road District Centre, 291-293 and land at Arminghall Clos Aylsham Road, 165-187 (3) Aylsham Road, 261-277 (3) Aylsham Road, 261-277 (3) Aylsham Road, Former Pupil Referral Unit (3) Barra Road Car Park (3) Berrack Street, 126-128 Ber Street, 1126-128 Ber Street, 110-14 (3) Ber Street, 10-14 (3) Ber Street, 60-70 (3) Ber Street, 131-119 (Sootts Yard) Bethel Street, 59, Labour Club site (1a) Bishop Bridge Road, 29-31 (Box and Barrell Site) (1a) Bishop Bridge Road, Land east of (1a and 3) excl 29-31 Bishop Brid Bluebell Road, Bartram Mowers site (3, part 6b) Bowthorpe Road, Norwich Community Hospital Site (3)	622069 622075 622113 622348 623717 623715 623385 623324 623324 623324 62319 624119 624119 624107 619963 620895	310971 310755 310336 308880 309338 309436 307834 308165 308027 307942 307915 309117 309167 309067 306404 30908	Norwich	Reasonably Foreseeable Reasonably Foreseeable Reasonably Foreseeable Near Certain Near Certain Reasonably Foreseeable Reasonably Foreseeable More than Likely Reasonably Foreseeable Near Certain Reasonably Foreseeable Near Certain Reasonably Foreseeable Reasonably Foreseeable Reasonably Foreseeable Reasonably Foreseeable Reasonably Foreseeable Reasonably Foreseeable	G G G G G G G G G G G G G G G G G G G	Residential	Dwellings Beds Dwellings	50 11 13 22 220 15 20 10 20 5 6 6 20 30 30 30 80	0 0 0 0 0 0 0 0 0 0	50 11 302 220 15 20 10 20 5 6 20 30 30 66 80	0 0 0 0 0 0 0 0 0 0 0 0	0 0 302 220 0 0 10 0 5 0	0 0 0 0 0 0 0 0 0 0 0 0	50 11 302 220 15 20 10 20 5 6 20 30 30 66 80	0 0 0 0 0 0 0 0 0 0 0	50 11 302 220 15 20 10 20 5 6 20 30 30 66 80	0 0 0 0 \$\frac{\pi}{N}/A\$ 0 0 0 0
C2 C3 C4 C5 C6 C7 C8 C9 C10 C11 C12 C13 C14 C15 C16 C17 C18 C19	623023-309408 CC11 R21 R22 R12 R23 C22 - Halls18/01315/F CC17a15/01927/O (new full consent post April 2) R16 CC2 CC3 CC1 I6/01266/F 08/00671/F R14 (part)6/00166/F R15 R14 (part) 18/00081/DEM R42	Argyle Street (3) Aylsham Road District Centre, 291-293 and land at Arminghall Clos Aylsham Road, 165-187 (3) Aylsham Road, 165-187 (3) Aylsham Road, 261-277 (3) Aylsham Road, Former Pupil Referral Unit (3) Barn Road Car Park (3) Barrack Street - CC17a St James Place (1a) New outline pp Barrack Street, 126-128 Ber Street, 176-128 Ber Street 147-153 (3) Ber Street 147-153 (3) Ber Street, 10-14 (3) Ber Street, 10-14 (3) Ber Street, 10-19 (3) Ber Street, 10-19 (50otts Yard) Bethel Street, 19, Labour Club site (1a) Bishop Bridge Road, 29-31 (Box and Barrell Site) (1a) Bishop Bridge Road, Egyptian Road and Ketts Hill, Iand at (3) Bishop Bridge Road, Iand east of (1a and 3) excl 29-31 Bishop Brid Bluebell Road, Bartram Mowers site (3, part 6b)	622069 622075 622113 622349 622484 623715 623715 623385 623243 623324 623324 623480 624119 624122 624107 619963	310971 310755 310335 308880 309338 309436 307843 308165 308027 307942 307915 309117 309166 309057 306098 307334	Norwich	Reasonably Foreseeable Reasonably Foreseeable Reasonably Foreseeable Reasonably Foreseeable Near Certain Reasonably Foreseeable Reasonably Foreseeable More than Likely Reasonably Foreseeable Near Certain Reasonably Foreseeable Reasonably Foreseeable Reasonably Foreseeable Reasonably Foreseeable Reasonably Foreseeable Reasonably Foreseeable	G G G G G G G G G G G G G G G G G G G	Residential	Dwellings Beds Dwellings Beds Dwellings	50 11 302 220 15 20 10 5 6 20 30 30 66	0 0 0 0 0 0 0 0 0 0 0	50 11 302 220 15 20 10 20 5 6 20 30 30	0 0 0 0 0 0 0 0 0 0 0	0 0 302 220 0 0 10 0 5 0 0 0 0	0 0 0 0 0 0 0 0 0 0 0 0	50 11 302 220 15 20 10 20 5 6 20 30 30 66	0 0 0 0 0 0 0 0 0 0 0	50 11 302 220 15 20 10 20 5 6 20 30 30 66	0 0 0 0
C2 C3 C4 C5 C6 C7 C8 C9 C10 C11 C12 C13 C14 C15 C16 C17 C18 C19 C20	623023-309408 CC11 R21 R22 R12 R22 R12 R23 C22 - Halls18/01315/F CC17a15/01927/O (new full consent post April 2 R16 CC2 CC3 CC1 Id/01266/F 08/00671/F R14 (part06/00166/F R15 R14 (part) 18/00081/DEM R42 R37 R9 12/00875/O	Argyle Street (3) Aylsham Road District Centre, 291-293 and land at Arminghall Clos Aylsham Road, 165-187 (3) Aylsham Road, 261-277 (3) Aylsham Road, 261-277 (3) Aylsham Road, Former Pupil Referral Unit (3) Barn Road Car Park (3) Barrack Street . CC17a St James Place (1a) New outine pp Barrack Street, 126-128 Ber Street 147-153 (3) Ber Street 147-153 (3) Ber Street, 10-14 (3) Ber Street, 10-14 (3) Ber Street, 10-10 (3) Ber Street, 50-70 (3) Bethel Street, 59, Labour Club site (1a) Bishop Bridge Road, 29-31 (Box and Barrell Site) (1a) Bishop Bridge Road, Egyptian Road and Ketts Hill, land at (3) Bishop Bridge Road, Ind east of (1a and 3) excl 29-31 Bishop Brid Bluebell Road, Bartram Mowers site (3, part 6b) Bowthorpe Road, Norwich Community Hospital Site (3) Bracondale, Deal Ground (1a) excludes May Gurney/Carrow Yacht	622069 622075 622113 622349 622349 623717 623715 623385 623243 623324 623324 623324 624119 624122 624107 619963 620895 624686	310971 310755 310335 308880 309338 309436 307842 308165 308027 307942 307915 309117 309166 309057 306098 307334	Norwich	Reasonably Foreseeable Reasonably Foreseeable Reasonably Foreseeable Near Certain Near Certain Reasonably Foreseeable Reasonably Foreseeable Reasonably Foreseeable More than Likely Reasonably Foreseeable Near Certain Reasonably Foreseeable	C3 C	Residential	Dwellings Beds Dwellings Beds Dwellings	50 11 302 220 15 20 10 20 5 6 6 20 30 30 66 80 550	0 0 0 0 0 0 0 0 0 0 0 0	50 11 302 220 15 20 10 20 5 6 6 20 30 30 66 80	0 0 0 0 0 0 0 0 0 0 0 0 0 0 0	0 0 302 220 0 0 0 10 0 5 5 0 0 0	0 0 0 0 0 0 0 0 0 0 0 0 0	50 11 302 220 15 20 10 20 5 6 20 30 30 30 66 80 550	0 0 0 0 0 0 0 0 0 0 0	50 11 302 220 15 20 10 20 5 6 20 30 30 66 80 550	0 0 0 #N/A 0 0 0 0 0 0 0 0 0 0 0 Access via Bracondale (Trowse end of Bracondale)

C25 C26 C27	13/01686/F18/01749/F	Cattle Market Street, 24 (permission)	623322	308381	Norwich	Near Certain	C3	Residential	Dwellings	9	0	9	0	9	0	9	0	9	#N/A
C27	622813-308517	City Hall, land to the rear (3)	622813	308517	Norwich	Reasonably Foreseeable	C3	Residential	Dwellings	20	0	20	0	0	0	20	0	20	0
		Church Lane, 2 and Eaton Street, 18	620294	306149	Norwich	Near Certain	C3	Residential	Dwellings	8	0	8	0	8	0	8	0	8	#N/A
C28		City Road, 24, John Youngs Ltd (3)	623460	307537 308778	Norwich Norwich	Reasonably Foreseeable Near Certain	C3	Residential Residential	Dwellings Dwellings	45	0	45 7	0	7	0	45	0	45 7	#N/A
C28	15/010/9/F 15/01713/PDD	The Close, Ferry Lane Garages Colegate, 51 (The Guild Yard) (5)	622929		Norwich	Near Certain	C3	Residential	Dwellings	37	0	37	0	0	0	37	0	37	#N/A
		Constitution Hill, Constitution Motors	623371	310849	Norwich	Near Certain	C3	Residential	Dwellings	12	0	12	0	12	0	12	0	12	#N/A
C31	₹10	Cremorne Lane, Utilities Site parts within Norwich (3)	624776	307838	Norwich	Reasonably Foreseeable	C3	Residential	Dwellings	100	0	100	0	0	0	100	0	100	Access via Bracondale (Trowse end of Bracondale)
		Dereham Road, land & buildings adjacent to & Including 349A & 3	621118	309318	Norwich	Reasonably Foreseeable	C3	Residential	Dwellings	24	0	24	0	0	0	24	0	24	0
		Dereham Road, Site of former Earl of Leicester PH, 238a (3) Dibden Road, Van Dal Shoes and car park (3)	621293	309160 309927	Norwich Norwich	Reasonably Foreseeable Reasonably Foreseeable	C3	Residential Residential	Dwellings Dwellings	12 25	0	12 25	0	0	0	12 25	0	12 25	0
	117	Drayton Road, 81-93 (3)	622197	310151	Norwich	Reasonably Foreseeable	C3	Residential	Dwellings	30	0	30	0	0	0	30	0	30	0
		Drayton Road, adjoining Lime Kiln Mews (1a)	622387	310013	Norwich	Reasonably Foreseeable	C3	Residential	Dwellings	15	0	15	0	0	0	15	0	15	0
C37		Duke Street, 36-42	622855	309047	Norwich	Near Certain	C3	Residential	Dwellings	37	0	37	0	37	0	37	0	37	#N/A
C38		Duke Street, EEB site (1a, 3 and 5)	622881	308809	Norwich	Near Certain	C3	Residential	Dwellings	69	0	69	0	0	0	69	0	69	Access via Westwick Street, possible egress via Duke Street
C39 C40		Duke Street, St. Mary's Works (3x) Car Park Rear of Premier Inn Duke Street	622792 622949	309178 308960	Norwich Norwich	Near Certain Hypothetical	C3	Residential Residential	Dwellings Dwellings	151	0	151 25	0	0	0	151 25	0	151 25	0 #N/A
C40	GNLP2163	Friars Quay/Colegate (3x)	623071	308987	Norwich	Hypothetical	C3	Residential	Dwellings	25 25	0	25	0	0	0	25	0	25	#N/A 0
C42		Garden Street, land at (3)	623398	308092	Norwich	Reasonably Foreseeable	C3	Residential	Dwellings	100	0	100	0	0	0	100	0	100	Access via Garden Street then via Thorn Lane to Rouen Road
C43		Gas Hill, Gas Holder (3)	624116	308907	Norwich	Reasonably Foreseeable	C3	Residential	Dwellings	15	0	15	0	0	0	15	0	15	0
C44		Goldsmith Street (3)	622122	309128	Norwich	Near Certain	C3	Residential	Dwellings	56	0	56	0	44	0	56	0	56	This has been constructed - access via extant network at Goldsmith Street
C45		Hall Road, Hewett Yard (3)	622967	306549	Norwich	Reasonably Foreseeable	C3	Residential	Dwellings	20	0	20	0	0	0	20	0	20	0
	R35 R28	Havers Road Industrial Sites (3) (R35) Heigham Street, 231-243 (3)	622008	310062 309755	Norwich Norwich	Reasonably Foreseeable Reasonably Foreseeable	C3	Residential Residential	Dwellings Dwellings	100 25	0	100 25	0	0	0	100 25	0	100 25	Access via Havers Road
C47		Hurricane Way (3)	622321	312690	Norwich	Reasonably Foreseeable	C3	Residential	Dwellings	30	0	30	0	0	0	30	0	30	0
C49	₹2	Ipswich Road, Norfolk Learning Difficulties Centre (3)	622084	305688	Norwich	Reasonably Foreseeable	C3	Residential	Dwellings	10	0	10	0	10	0	10	0	10	0
C50	(CC16) 11/02104/O, 13/01270/RM, 17/01091/P	Kerrison Road, Carrow Quay; land north of (permission), Norwich City Football Club (pa	624037	307713	Norwich	Near Certain	C3	Residential	Dwellings	323	0	323	0	323	0	323	0	323	#N/A
C51	₹11	Kerrison Road/Hardy Road, Gothic Works, inc ATB Laurence Scott	624435	307787	Norwich	Reasonably Foreseeable	C3	Residential	Dwellings	400	0	400	0	0	0	400	0	400	Access via Canaryfields then onto Canary Way
C52		King Street, 125-129, 131-133 and Hobrough Lane	623526	30228	Norwich	Reasonably Foreseeable	C3	Residential	Dwellings	20	0	20	0	0	0	20	0	20	#N/A
C53 C54		King Street, King Street Stores (3) King Street. St Annes Wharf (3)	623701	307931 308264	Norwich Norwich	Reasonably Foreseeable Near Certain	C3	Residential Residential	Dwellings Dwellings	20 351	0	20 351	0	0 351	0	20 351	0	20 351	0 Access via Mountergate only
C54 C55		Little John Road, Parish Hall/Vicarage Garden (1a)	622320	306488	Norwich	Near Certain	C3	Residential	Dwellings	5	0	5	0	5	0	5	0	5	0
C56	CC13	Lower Clarence Road, car park (3)	624233	308184	Norwich	Reasonably Foreseeable	C3	Residential	Dwellings	45	0	45	0	0	0	45	0	45	0
C57		Magdalen Road, 118 (site of former Elm Tavern)	623130	310126	Norwich	Near Certain	C3	Residential	Dwellings	11	0	11	0	11	0	11	0	11	0
C58		Mary Chapman Court (3x)	622899	308895	Norwich	Near Certain	C3	Residential	Dwellings	40	0	40	0	0	0	40	0	40	0
C59		Mile Cross Depot (3) Mouse hold Lane Start Bite Factory site (2)	621637	310121	Norwich	Near Certain	C3	Residential	Dwellings	75 40	0	75	0	75	0	75	0	75	10
C60 C61	-	Mousehold Lane, Start Rite Factory site (3) Muspole Street, Seymour House (7)	624159 622910	310901 309116	Norwich Norwich	Reasonably Foreseeable Near Certain	C3	Residential Residential	Dwellings Dwellings	40 23	0	40 23	0	0	0	40 23	0	40 23	10
C62		Northumberland Street, 120-130 (3) Application approved 2016-17	621506	309460	Norwich	Near Certain	C3	Residential	Dwellings	36	0	36	0	36	0	36	0	36	10
C63		Oak Street / Sussex Street commercial sites, 160-162 Oak Street (3	622631	309495	Norwich	Reasonably Foreseeable	C3	Residential	Dwellings	15	0	15	0	0	0	15	0	15	0
C64	CC18	Oak Street, 140-154 (3)	622646	309410	Norwich	Reasonably Foreseeable	C3	Residential	Dwellings	10	0	10	0	0	0	10	0	10	0
C65		Oak Street, 161 (1a)	622572	309480	Norwich	Near Certain	C3	Residential	Dwellings	40	0	40	0	40	0	40	0	40	#N/A
C66	CC23	Pottergate car park (3)	622755	308642	Norwich	Reasonably Foreseeable	C3	Residential	Dwellings	20	0	20	0	0	0	20	0	20	O UNIVA
C67		Pottergate, Kiln House, 27-43 Queens Road Sentinel House and Surrey Street car park (3)	622776	308705 307848	Norwich Norwich	Near Certain Reasonably Foreseeable	C3	Residential Residential	Dwellings Dwellings	35 40	0	35 40	0	35 0	0	35 40	0	35 40	#N/A #N/A
C69		Raynham Street, north of (3)	622035	307848	Norwich	Reasonably Foreseeable	C3	Residential	Dwellings	40	0	40	0	0	0	40	0	40	0
		Rose Lane and Mountergate, land at (3)	623562	308452	Norwich	Reasonably Foreseeable	C3	Residential	Dwellings	300	0	300	0	0	0	300	0	300	Access via Mountergate only
C71	17/00361/U	St Faiths Lane, 60	623577	308678	Norwich	Near Certain	C3	Residential	Dwellings	41	0	41	0	0	0	41	0	41	#N/A
C72		St Stephens Street, east side inc St Stephens Towers (3)	622929	308081	Norwich	Near Certain	C3	Residential	Dwellings	282	0	282	0	282	0	282	0	282	this has been completed Access via Surrey Street
C73		Starling Road, Enterprise Garage (1a and 3) Sussex Street. 70-72 (1a)	622934	309741 309449	Norwich Norwich	Reasonably Foreseeable Near Certain	C3	Residential Residential	Dwellings Dwellings	23 17	0	23 17	0	0	0	23 17	0	23 17	0
		Thorpe Road/Lower Clarence Road, Busseys Garage (3)	624283		Norwich	Reasonably Foreseeable	C3	Residential	Dwellings	25	0	25	0	0	0	25	0	25	0
C76		Thorpe Road: 13-17 Norwich Mail Centre (3)	624124	_	Norwich	Reasonably Foreseeable	C3	Residential	Dwellings	150	0	150	0	0	0	150	0	150	Access to be determined - likely to be via Lower Clarence Road
C77		Thorpe Road, 122 Eastgate House	624421	308271	Norwich	Hypothetical	C3	Residential	Dwellings	20	0	20	0	0	0	20	0	20	#N/A
C78	18/01586/RM15/00298/RM14/00874/RM13/020		618321	309014	Norwich	Near Certain	C3	Residential	Dwellings	847	0	847	0	392	0	847	0	847	Access via extant road network: Cloverhill Road
0,,		Waterworks Road, Heigham Water Treatment Works (3) Westlegate 1-17, boars Head yard and St Stephens Street 1-9	621443		Norwich	Reasonably Foreseeable	C3	Residential	Dwellings Dwellings	150	0	150	0	0	0	150	0	150	Access via Waterworks Road #N/A
C80 C81	18/00652/PDD 18/00651/PDD18/00642/F CC30	Westwick Street Car Park (3)	623018 622556	308208 309082	Norwich Norwich	Near Certain Reasonably Foreseeable	C3	Residential Residential	Dwellings	69 30	0	69 30	0	0	0	69 30	0	69 30	#N/A
C82	0000	BT Telephone Exchange, Westwick House, 70 Westwick Street	622626	308958	Norwich	Near Certain	C3	Residential	Dwellings	42	0	42	0	42	0	42	0	42	#N/A
C83		Windmill Road, land north of (1a and 3)	623971	310965	Norwich	Near Certain	C3	Residential	Dwellings	17	0	17	0	17	0	17	0	17	0
C84	Halls R40	Bluebell Road, Blackdale Building (UEA residences) (6a) 915 beds,	619777		Norwich	Near Certain	C3	Residential	Beds	401	80	401	0	401	0	401	0	401	this has been completed Access via University Drive
		Somerleyton Street, Somerley Care Home	622117		Norwich	Near Certain	C2	Residential		66	13	66	0	66	0	66	0	66	#N/A
		St Mildreds Road, 112 Duke Street, St Crispins House		309068 309194	Norwich Norwich	Near Certain Near Certain	Sui Generis Sui Generis	Bespoke Bespoke	Beds Beds	34 614	7 123	34 614	0	34 0	0	34 614	0	34 614	#N/A #N/A
		Bluebell Road, UEA Grounds Depot site	022931	0	Norwich	Hypothetical	Sui Generis	Bespoke	Beds	400	80	400	0	0	0	400	0	400	#N/A
C89		Land at The Neatmarket, Hall Road (B1/B8 employment use)	622597		Norwich	Reasonably Foreseeable	B1,B2,B8	Mixed Business	SQM	45000	720	0	238	0	720	0	720	0	Access via eixting roundabout at southern end of Hall Rd
C90		Two sites at Hurricane Way (B1/B8 employment use)	622303	312693	Norwich	Reasonably Foreseeable	B1,B8	Mixed Business	SQM	23000	147	0	49	0	147	0	147	0	Hurricane Way
		Earlham Hall (business innovation centre, phase 2) B1(b)	619242		Norwich	Reasonably Foreseeable	B1	Business	SQM	7000	62	0	62	0	62	0	62	0	0
		The Paddocks, Holt Road (B1.B2, B8 business uses or airport relate		313419	Norwich	Near Certain	B1,B2,B8	Mixed Business	MOS	7375	118	0	118	0	118	0	118	0	<u> </u> 0
		The Paddocks, Holt Road (B1.B2, B8 business uses or airport relate Aviation Park, Norwich Airport (off Holt Road) Outline pp B1, B2, B	620983 622374		Norwich Norwich	Reasonably Foreseeable Near Certain	B1,B2,B8 B1,B2,B8	Mixed Business Mixed Business	SQM SQM	38325 47518	613 760	0	202 251	0	613 760	0	613 760	0	0 Access now via NDR "dogleg" roundabout
		Aviation Park, Norwich Airport (off Holt Road) Outline pp B1, B2, B	622374		Norwich	Near Certain	B1,B2,B8	Mixed Business		47518	760	0	251	0	760	0	760	0	Access now via NDR "dogleg" roundabout Access now via NDR "dogleg" roundabout
C96	R10	Utilities Site, Cremorne Lane (power generation)	624790		Norwich	Reasonably Foreseeable	C3	Residential	Dwellings	100	0	100	0	0	0	0	0	100	0
C97	R10	Utilities Site, Cremorne Lane (power generation)	624790	307816	Norwich	Reasonably Foreseeable	B1,B2,B8	Mixed Business	SQM	69000	1104	0	364	0	1104	0	1104	0	0
C98	16/00621/F	Neatmarket, Hall Road (unused former B and Q floorspace)	622544	305351	Norwich	Near Certain	A1	Retail	SQM	716	48	0	48	0	48	0	48	0	Undergoing redevelopment for A1 units all access via Neatmarket onto Hall Road
		1 /										10		10		10	0	10	
	2018/1550 618191.35-299825.288	Bawburgh: Stocks Hill, South of the Viallge Hall Bracon Ash: Norwich Road	615543 618191.4		South_Norfolk South_Norfolk	Near Certain Reasonably Foreseeable	C3	Residential Residential	Dwellings Dwellings	10 20	0	20	0	0	0	20	0	20	N/A N/A
		Costessey: North of the River Tud/Queen's Hills (Polygon missing)	615104		South_Norfolk	Near Certain	C3	Residential	Dwellings	46	0	46	0	46	0	46	0	46	N/A
D4		\ \ \ \ \ \ \ \ \ \ \ \ \ \ \ \ \ \ \	615860	310490		Near Certain	C3		<u> </u>	279	0	279	0	279	0	279	0	279	New traffic signal junction and additional traffic lanes on Dereham Road - already
		Costessey: west of Lodge Farm			South_Norfolk			Residential	Dwellings								U		built
		Costessey, Townhouse Road (Polygon missing)	618333		South_Norfolk	Near Certain	C3	Residential	Dwellings	9	0	9	0	9	0	9	0	9	N/A
		Cringleford: North of the A11/Roundhouse Park (Polygons missing) Cringleford: Newfound Farm		306674 306578	South_Norfolk South_Norfolk	Near Certain Near Certain	C3	Residential Residential	Dwellings Dwellings	50 650	0	50 650	0	50 516	0	50 650	0	50 650	N/A New priority junction and roundabout on Colney Lane
		V .							<u> </u>	1	i		1		1		-		two new points of access, one onto existing roundabout and the creation of a new
D8	Various	Cringleford: North of the A11/east of the A47/west of Roundhouse Way	618606	305981	South_Norfolk	Near Certain	C3	Residential	Dwellings	300	0	300	0	220	0	300	0	300	priority junction onto Roundhouse Way.
D9	Various	Cringleford: South of the A11/east of the A47/west of Cringleford village	618900	305387	South_Norfolk	Near Certain	C3	Residential	Dwellings	350	0	350	0	350	0	350	0	350	Construction of access onto and signalisation of A11 / Roundhouse Way roundabout
																	0		and link road to Cantley Lane Priority junctions at Dereham Rd, Bawburgh Rd, Marlingford Rd & Church La plus candidation of word light at Longwater for prodestrian (well candidates).
D10	2014/2611 & 2019/1251	Easton: south and east of village	0141/0	310644	South_Norfolk	Near Certain	C3	Residential	Dwellings	954	0	954	0	265	0	954	U	954	signalisation of west slips at Longwater for pedestrian/cycle route plus toucan at William Frost Way.
D10		Hethersett: North Village	615595	305763	South_Norfolk	Near Certain	C3	Residential	Dwellings	972	0	972	0	770	0	972	0	972	New link road from Gt Melton Road to Colney Lane with right turn lane onto Colne Lane and signals provided at existing Colney Lane / Norwich Road junction
D11 :							C3		Durollings	40		40	0		0	40	Λ Ι	40	10170
D11 :	615136-305709	Hethersett: North of Grove Road (Polygon missing)		305709	South_Norfolk	Reasonably Foreseeable		Residential	Dwellings		0		-	0		40	Û	40	N/A
D11 :	615136-305709 2015/1697	Little Melton: Gibbs Close	615899	307036	South_Norfolk	Near Certain	C3	Residential	Dwellings	23	0	23	0	23	0	23	0	23	
D11 : D12 D13 D14	615136-305709 2015/1697 2017/2843	Little Melton: Gibbs Close Little Melton: South of School Lane	615899 616212	307036 306731	South_Norfolk South_Norfolk	Near Certain More than Likely	C3	Residential Residential	Dwellings Dwellings	23 30	0	23 30	0	23 15	0	23 30	0 0	23 30	N/A
D11 : D12 D13 D14 D15	615136-305709 2015/1697 2017/2843 2018/0111 & 2018/0112	Little Melton: Gibbs Close	615899 616212	307036 306731 292562	South_Norfolk	Near Certain	C3	Residential	Dwellings	23	0	23	0	23	0	23	0 0 0	23	
D11 D12 D13 D14 D15 D16	615136-305709 2015/1697 2017/2843 2018/0111 & 2018/0112 2011/2093	Little Melton: Gibbs Close Little Melton: South of School Lane Long Stratton:LNGS1 allocation (Polygon missing)	615899 616212 620099	307036 306731 292562 299926	South_Norfolk South_Norfolk South_Norfolk	Near Certain More than Likely More than Likely	C3 C3	Residential Residential Residential	Dwellings Dwellings Dwellings	23 30 1800	0 0 0	23 30 1800	0 0	23 15 165	0 0 0	23 30 1800	0 0 0 0	23 30 1800	N/A Long Stratton Bypass and link road from Swan Lane to Norwich Road

D19	2014/0319	Poringland: The Street, North of Shotsham Road	626755 301650	South Norfolk	Near Certain	C3	Residential	Dwellings	145	0	145	0	125	0	145	0	145	No additional highway infrastructure - access from Mentmore Way
D20	2016/2388	Poringland: Heath Farm	626307 302809		Near Certain	C3	Residential	Dwellings	52	0	52	0	52	0	52	0	52	N/A
D21	626483-302517	Poringland: The Ridings	626483 302517	South_Norfolk	Reasonably Foreseeable	C3	Residential	Dwellings	20	0	20	0	0	0	20	0	20	N/A
D22 :	2018/2232	Poringland/Caistor St Edmund: North of Heath Farm (Polygon miss	625621 303297	South_Norfolk	More than Likely	C3	Residential	Dwellings	16	0	16	0	16	0	16	0	16	N/A
D23 :	2015/2326	Poringland/Bixley: West of Octagon Barn, Bungay Road	625833 303752		Near Certain	C3	Residential	Dwellings	60	0	60	0	60	0	60	0	60	Access from new right turn lane junction on Bungay Road
	2016/2153	Stoke Holy Cross: South of Long Lane	624017 301707		Near Certain	C3	Residential	Dwellings	10	0	10	0	10	0	10	0	10	N/A
D25	2017/0616	Stoke Holy Cross: West of Chandler Road	625326 302452		Near Certain	C3	Residential	Dwellings	6	0	6	0	6	0	6	0	6	N/A
D26	2014/2472 & 2016/2424 2017/2247	Spooner Row: Chapel Lane/Bunwell Road	609675 296953		Near Certain	C3	Residential	Dwellings Dwellings	16	0	16	0	16	0	16	0	16	N/A N/A
D27 :	620357-302662	Swardeston: Bobbins Way Swardeston: Main Road	620272 302401 620357 302662		Near Certain More than Likely	C3	Residential Residential	Dwellings	39 30	0	39 30	0	39 30	0	39 30	0	39 30	N/A
D28	620324-295933	Tasburgh: Church Road	620324 295933		More than Likely	C3	Residential	Dwellings	20	0	20	0	20	0	20	0	20	N/A
D30	2014/0823	Tharston: Chequers Road (Polygon missing)	618958 293057		Near Certain	C3	Residential	Dwellings	18	0	18	0	18	0	18	0	18	N/A
D31	624680-307337	Trowse: May Gurney/Keir site & Carrow Yacht Club	624680 307337		Reasonably Foreseeable	C3	Residential	Dwellings	90	0	90	0	20	0	90	0	90	Priority access
D32	2016/0803, 2016/0805 & 2014/0981	Trowse: White Horse Lane		South Norfolk	Near Certain	C3	Residential	Dwellings	173	0	173	0	165	0	173	0	173	No additional highway infrastructure - access from White Horse Lane
İ								Ĭ										Priority junctions at Silfield Rd & Rightup Lane. Capacity improvement at London Ro
D33	Various	Wymondham: South Wymondham	611945 300539	South_Norfolk	Near Certain	C3	Residential	Dwellings	968	0	968	0	441	0	968	0	968	/ Ststion Rd signals
D24	2015 /1 405	Mi	(12040 202444	Caush Nasfall	Non-Contain	02	Desidential	DIliana	124	_	124	0	104	0	104	0	124	No additional infrastructure - access from Carpenter Close and new Elm Farm
D34	2015/1405	Wymondham: Carpenter's Barn	612849 303444	South_Norfolk	Near Certain	C3	Residential	Dwellings	124	0	124	U	124	U	124	0	124	roundabout.
D35	2019/0536	Wymondham: West of Elm Farm, Norwich Common	613268 303454	South_Norfolk	Near Certain	C3	Residential	Dwellings	300	0	300	0	300	0	300	0	300	Access from new roundabout ono Norwich Common
D36	2014/0799	Wymondham: former Rugby Club, Tuttles Lane	612293 302914		Near Certain	C3	Residential	Dwellings	90	0	90	0	45	0	90	0	90	N/A - access from Lavender Road
D37 :	2012/1385	Wymondham: Norwich Road/Spinks Lane (Polygon missing)	612826 302681	South_Norfolk	Near Certain	C3	Residential	Dwellings	85	0	85	0	85	0	85	0	85	N/A - access from new priority junctions onto Norwich common - built
D38	2016/2668	Wymondham: Sale Ground	611560 299868	South_Norfolk	Near Certain	C3	Residential	Dwellings	64	0	64	0	64	0	64	0	64	Access from re-aligned Cemetary Lane and improved junction onto Station Road.
								ŭ				<u> </u>				-		
D39	611104-301274	Wymondham: Friarscroft Lane	611104 301274	oodii_itoiroik	Near Certain	C3	Residential	Dwellings	14	0	14	0	14	0	14	0	14	N/A
D40	2014/2495	Wymondham: Land between London Road and Suton Lane	610063 300396	South_Norfolk	Near Certain	C3	Residential	Dwellings	335	0	335	0	250	0	335	0	335	Access from a new priority junction and new roundabout on London Road
D41 D42	Micro Windfall	SN NPA sites of 1 to 9 units with pp at 31 March 2019 (discounted) South Norfolk NPA Windfall assumption	N/A N/A N/A N/A	South_Norfolk South_Norfolk	Near Certain Reasonably Foreseeable	C3	Residential Residential	Dwellings Dwellings	230 262	0	230 262	0	230 130	0	230 262	0	230 262	N/A
D42	windiaii 2011/0506	Ashwellthorpe: r/o Wood Farm, The Street	613894 297487		Near Certain	C3	Residential	Dwellings	31	0	31	0	31	0	31	0	31	N/A
	2006/0171	Aslacton: Coopers Scrap Yard	616025 291035		Reasonably Foreseeable	C3	Residential	Dwellings	15	0	15	0	0	0	15	0	15	N/A
D44	611073-307750	Barford: west of The Hall, off Church Lane	611073 307750		Hypothetical	C3	Residential	Dwellings	10	0	10	0	0	0	0	0	10	N/A
D45	2017/0100	Barnham Broom: Rush Green Road, Bell Road	607737 307161		Near Certain	C3	Residential	Dwellings	24	0	24	0	24	0	24	0	24	N/A
D47	2014/2041	Brooke: High Green Farm	628487 299443		Near Certain	C3	Residential	Dwellings	11	0	11	0	11	0	11	0	11	N/A
D48	2016/0482	Dickleburgh: Langmere Road	617309 282171		Near Certain	C3	Residential	Dwellings	14	0	14	0	14	0	14	0	14	N/A
D49	2018/0980	Dickleburgh: west of Norwich Road	616761 282641		More than Likely	C3	Residential	Dwellings	22	0	22	0	22	0	22	0	22	N/A
D50	612796-279979	Diss: North of Vinces Road (DIS1)	612796 279979	South_Norfolk	More than Likely	C3	Residential	Dwellings	35	0	35	0	35	0	35	0	35	N/A
DE1	2016/1566	Diss: Franza Hall Lana (DISA)	612020 200212	South Morfoll	Noar Cartain	CO	Desidential	Dwolling	97	0	97		97	0	97	0	97	Access from new priority junction and construction of signals under adjacent rail
D51	2016/1566	Diss: Frenze Hall Lane (DIS4)	612829 280312	South_Norfolk	Near Certain	C3	Residential	Dwellings	41	U	41	U	91	U	41	U		bridge to reduce road width / single way working.
D52	611371-279423	Diss: South of Park Road (DIS2)	611371 279423	South_Norfolk	Hypothetical	C3	Residential	Dwellings	15	0	15	0	0	0	0	0	15	N/A
D53	611522-279565	Diss: Former Hamlins Factory Site (DIS6)	611522 279565	South_Norfolk	Hypothetical	C3	Residential	Dwellings	13	0	13	0	0	0	0	0	13	N/A
D54	611389-279536	Diss: Former Feather Factory Site (DIS7)	611389 279536		Hypothetical	C3	Residential	Dwellings	17	0	17	0	0	0	0	0	17	N/A
D55	2018/0121	Ditchingham: Tunney's Lane Field	634215 291533		Near Certain	C3	Residential	Dwellings	24	0	24	0	24	0	24	0	24	N/A
D56	2018/1317	Earsham: Lodge Field	632509 289000		Near Certain	C3	Residential	Dwellings	16	0	16	0	16	0	16	0	16	N/A
D57	2019/1013	Gillingham: Norwich Road		South_Norfolk	Near Certain	C3	Residential	Dwellings	22	0	22	0	22	0	22	0	22	N/A
D58 :	2015/2536	Great Moulton: High Green	616476 289830		Near Certain	C3	Residential	Dwellings	7	0	7	0	7	0	7	0	7	N/A
D59 D60	2011/0026 & 2018/0092	Hales: former workshop, Yarmouth Road (polygon missing)	637901 297386		Near Certain	C3	Residential	Dwellings Dwellings	12	0	12	0	12	0	12	0	12	N/A N/A
D60	2018/1934 624513-282815	Hales: North of Yarmouth Road Harleston: Spirkett's Lane/Limes Close	638395 297215 624513 282815		Near Certain More than Likely	C3	Residential Residential	Dwellings	20 95	0	20 95	0	20 40	0	20 95	0	20 95	unknown at this time
D62	2017/0099	Harleston: Former Howard Rotavator Works, Mendham Lane	624994 282971		Near Certain	C3	Residential	Dwellings	35	0	35	0	35	0	35	0	35	N/A
D63	1998/1119	Harleston: Cranes Meadow	624029 283152		Near Certain	C3	Residential	Dwellings	9	0	9	0	9	0	9	0	9	N/A
D64	2019/0864	Hemphall: off Bungay Road, west of Roland Drive	624246 294170		Near Certain	C3	Residential	Dwellings	23	0	23	0	23	0	23	0	23	N/A
D65	2016/0853	Loddon: land north of George Lane	635604 298759		More than Likely	C3	Residential	Dwellings	126	0	126	0	76	0	126	0	126	200 plus dwellings will provide a new roundabout on A146
D66	2018/0598	Pulham Market: Sycamore Farm, Tattlepot Road	619369 286358		Near Certain	C3	Residential	Dwellings	10	0	10	0	10	0	10	0	10	N/A
D67	2017/1649	Rockland St Mary: off Bee Orchid Way	632293 304766	South_Norfolk	Near Certain	C3	Residential	Dwellings	21	0	21	0	21	0	21	0	21	N/A
D68	610812-279840	Roydon: Denmark Lane (DIS3)	610812 279840	South_Norfolk	Near Certain	C3	Residential	Dwellings	42	0	42	0	42	0	42	0	42	N/A
D69	615387-279251	Scole: Old Norwich Road	615387 279251	South_Norfolk	Reasonably Foreseeable	C3	Residential	Dwellings	15	0	15	0	0	0	15	0	15	N/A
D70	2019/0956	Scole: West of Norwich Road	615036 279169	South_Norfolk	Near Certain	C3	Residential	Dwellings	18	0	18	0	18	0	18	0	18	N/A
D71	2017/0225	Tacolneston: Land adj. The Fields	613907 294129	South_Norfolk	Near Certain	C3	Residential	Dwellings	21	0	21	0	21	0	21	0	21	N/A
	2017/2302	Thurlton: Beccles Road, west of College Road	641448 297987		Near Certain	C3	Residential	Dwellings	25	0	25	0	25	0	25	0	25	N/A
	629224-294211	Woodton: rear of Georges House, The Street	629224 294211		Near Certain	C3	Residential	Dwellings	22	0	22	0	22	0	22	0		N/A
	Micro	SN Rural sites of 1 to 9 units with pp at 31 March 2019 (discounted)	N/A N/A	South_Norfolk	Near Certain	C3	Residential	Dwellings	395	0	395	0	395	0	395	0	395	N/A
D75	Windfall	South Norfolk Rural Area Windfall Assumption	N/A N/A	South_Norfolk	Reasonably Foreseeable	C3	Residential	Dwellings	262	0	262	12	230	0	262	0	262	IV/A
	628184-30053 <i>7</i> 615483-311208	Brooke (BKE3) 4.8ha, B1, B2, B8, mostly developed	628184 300537	South_Norfolk South_Norfolk	reasonably roresecuble	B1,B2,B8 B1,B2,B8	Mixed Business	JUIVI NO2	133000	δU 2120	0	15	U	1404	0	2120	U	N/A
	612774-279548	Costessey, Longwater (COS3) 13.3ha, B1, B2, B8 Diss (DIS8), 2.89ha B1 employment uses	615483 311208			B1,B2,B8	Mixed Business Business	SQM SQM	28900	2128 257	0	340 41	0	1404 170	0	2128 257	0	
	613041-280105	Diss (DIS9), 4.22ha, B2, B8 employment uses	613041 280105			B2,B8	Mixed Business	SQM	42200	291	0	41	0	192	0	291	0	
	613030-279885	Diss (DIS10), 3.7ha, B1, B2, B8	613030 279885		,	B1,B2,B8	Mixed Business	SQM	37000	592	0	95	0	391	0	592	0	
	624778-283864	Harleston (HAR5), 1.23 ha, mixed use B1, small scale foodstore (A1	624778 283864		Hypothetical	B1,A1	Mixed Business	SQM	12300	164	0	26	0	108	0	164	0	
	624618-282753	Harleston (HAR6), 1.6ha, B1 and B2	624618 282753		,	B1,B2	Mixed Business	SQM	16000	158	0	25	0	104	0	158	0	
	624882-282572	Harleston (HAR7), 4ha, B1, B2, B8	624882 282572		Reasonably Foreseeable	B1,B2,B8	Mixed Business	SQM	40000	640	0	102	0	422	0	640	0	
D84	(15457 200140			South_Norfolk	Reasonably Foreseeable	B1,B2	Mixed Business	SQM	200000	1975	0	316	0	1304	0	1975	0	N/A
	615457-300148	Hethel (HETHEL2) 20ha, advanced engineering and technology bas				D4 D0 D0	Missad Dusiness	SQM	2240	36	0	36	0	36	0	36	0	N/A
D85	603328-302299	Hingham (HIN2), 2.24ha, B1, B2, B8	603328 302299	South_Norfolk	Reasonably Foreseeable	B1,B2,B8	Mixed Business											0 " C " I I I I DAMO IT I C" I I' I'
D85 D86	603328-302299 2017/2794	Hingham (HIN2), 2.24ha, B1, B2, B8 Keswick (KES2), 4ha, B1 business park	603328 302299 621818 304726	South_Norfolk	More than Likely	B1	Business	SQM	9400	84	0	13	0	55	0	84	0	Creation of new link between roundabout at B1113 and Tesco traffic signal junction
D85 D86 D87	603328-302299 2017/2794 2017/2794	Hingham (HIN2), 2.24ha, B1, B2, B8 Keswick (KES2), 4ha, B1 business park Keswick (KES2), 4ha, B1 business park	603328 302299 621818 304726 621818 304726	South_Norfolk South_Norfolk	More than Likely More than Likely	B1 B1	Business Business	SQM SQM	9400 9401	84 84	0	13	0	55	0	167	0	Creation of new link between roundabout at B1113 and Tesco traffic signal junction
D85 D86 D87 D88	603328-302299 2017/2794 2017/2794 2017/2794	Hingham (HIN2), 2.24ha, B1, B2, B8 Keswick (KES2), 4ha, B1 business park Keswick (KES2), 4ha, B1 business park Keswick (KES2), 4ha, B1 business park	603328 302299 621818 304726 621818 304726 621818 304726	South_Norfolk South_Norfolk South_Norfolk	More than Likely More than Likely More than Likely	B1 B1 B1	Business Business Business	SQM SQM SQM	9400 9401 9402	84 84 84	0	13 13	0	55 55	0	167 251	0	Creation of new link between roundabout at B1113 and Tesco traffic signal junction Creation of new link between roundabout at B1113 and Tesco traffic signal junction
D85 D86 D87 D88 D89	603328-302299 2017/2794 2017/2794 2017/2794 637040-297898	Hingham (HIN2), 2.24ha, B1, B2, B8 Keswick (KES2), 4ha, B1 business park Keswick (KES2), 4ha, B1 business park Keswick (KES2), 4ha, B1 business park Loddon (LOD2 - Little Money Road), 1.1ha, B1, B2, B8	603328 302299 621818 304726 621818 304726 621818 304726 621818 304726 637040 297898	South_Norfolk South_Norfolk South_Norfolk South_Norfolk	More than Likely More than Likely More than Likely More than Likely	B1 B1 B1 B1,B2	Business Business Business Mixed Business	SQM SQM SQM SQM	9400 9401 9402 11000	84 84 84 109	0 0	13 13 17	0	55 55 72	0 0	167 251 109	0 0 0	Creation of new link between roundabout at B1113 and Tesco traffic signal junction Creation of new link between roundabout at B1113 and Tesco traffic signal junction N/A
D85 D86 D87 D88 D89 D90	603328-302299 2017/2794 2017/2794 2017/2794 637040-297898 636692-297875	Hingham (HIN2), 2.24ha, B1, B2, B8 Keswick (KES2), 4ha, B1 business park Keswick (KES2), 4ha, B1 business park Keswick (KES2), 4ha, B1 business park Loddon (LOD2 - Little Money Road), 1.1ha, B1, B2, B8 Loddon (LOD3 - Beccles Road), 1.84ha, B1, B2, B8	603328 302299 621818 304726 621818 304726 621818 304726 637040 297898 636692 297875	South_Norfolk South_Norfolk South_Norfolk South_Norfolk South_Norfolk	More than Likely	B1 B1 B1 B1,B2 B1,B2,B8	Business Business Business Mixed Business Mixed Business	SQM SQM SQM SQM SQM	9400 9401 9402 11000 18400	84 84 84 109 294	0 0 0 0	13 13 17 47	0	55 55 72 194	0 0 0 0	167 251 109 294	0 0 0	Creation of new link between roundabout at B1113 and Tesco traffic signal junction Creation of new link between roundabout at B1113 and Tesco traffic signal junction N/A N/A
D85 D86 D87 D88 D89 D90 D91	603328-302299 2017/2794 2017/2794 2017/2794 637040-297898 636692-297875 2018/2732	Hingham (HIN2), 2.24ha, B1, B2, B8 Keswick (KES2), 4ha, B1 business park Keswick (KES2), 4ha, B1 business park Keswick (KES2), 4ha, B1 business park Loddon (LOD2 - Little Money Road), 1.1ha, B1, B2, B8 Loddon (LOD3 - Beccles Road), 1.84ha, B1, B2, B8 Long Stratton AAP (LNGS2 - Tharston Industrial Estate) 2.5ha	603328 302299 621818 304726 621818 304726 621818 304726 637040 297898 636692 297875 618579 292414	South_Norfolk South_Norfolk South_Norfolk South_Norfolk South_Norfolk South_Norfolk	More than Likely More than Likely More than Likely More than Likely More than Likely More than Likely	B1 B1 B1 B1,B2 B1,B2,B8 B1,B2,B8	Business Business Business Mixed Business Mixed Business Mixed Business	SQM SQM SQM SQM SQM SQM	9400 9401 9402 11000 18400 22000	84 84 84 109 294 352	0 0 0 0	13 13 17 47 56	0	55 55 72 194 232	0 0 0 0	167 251 109 294 352	0 0 0 0	Creation of new link between roundabout at B1113 and Tesco traffic signal junction Creation of new link between roundabout at B1113 and Tesco traffic signal junction N/A N/A N/A
D85 D86 D87 D88 D89 D90 D91 D92	603328-302299 2017/2794 2017/2794 2017/2794 637040-297898 636092-297875 2018/2732 625795-302802	Hingham (HIN2), 2.24ha, B1, B2, B8 Keswick (KES2), 4ha, B1 business park Keswick (KES2), 4ha, B1 business park Keswick (KES2), 4ha, B1 business park Loddon (LOD2 - Little Money Road), 1.1ha, B1, B2, B8 Loddon (LOD3 - Beccles Road), 1.84ha, B1, B2, B8 Long Stratton AAP (LNGS2 - Tharston Industrial Estate) 2.5ha Poringland (POR3), 4.3ha, B1 business park	603328 302299 621818 304726 621818 304726 621818 304726 621818 304726 637040 297898 636692 297875 618579 292414 625795 302802	South_Norfolk South_Norfolk South_Norfolk South_Norfolk South_Norfolk South_Norfolk South_Norfolk South_Norfolk	More than Likely Reasonably Foreseeable	B1 B1 B1,B2 B1,B2,B8 B1,B2,B8 B1,B2,B8	Business Business Business Mixed Business Mixed Business Mixed Business Mixed Business	SQM SQM SQM SQM SQM SQM SQM	9400 9401 9402 11000 18400 22000 43000	84 84 84 109 294 352 688	0 0 0 0 0	13 13 17 47 56 110	0	55 55 72 194 232 454	0 0 0 0	167 251 109 294 352 688	0 0 0 0	Creation of new link between roundabout at B1113 and Tesco traffic signal junction Creation of new link between roundabout at B1113 and Tesco traffic signal junction N/A N/A N/A N/A
D85 D86 D87 D88 D89 D90 D91 D92 D93	603328-302299 2017/2794 2017/2794 2017/2794 637040-297898 636092-297875 2018/2732 625795-302802 612459-301527	Hingham (HIN2), 2.24ha, B1, B2, B8 Keswick (KES2), 4ha, B1 business park Keswick (KES2), 4ha, B1 business park Keswick (KES2), 4ha, B1 business park Loddon (LOD2 - Little Money Road), 1.1ha, B1, B2, B8 Loddon (LOD3 - Beccles Road), 1.84ha, B1, B2, B8 Long Stratton AAP (LNGS2 - Tharston Industrial Estate) 2.5ha Poringland (POR3), 4.3ha, B1 business park Wymondham AAP (WYM5) Browick Road	603328 302299 621818 304726 621818 304726 621818 304726 637040 297898 636692 297875 618579 292414 625795 302802 612459 301527	South_Norfolk South_Norfolk South_Norfolk South_Norfolk South_Norfolk South_Norfolk South_Norfolk South_Norfolk South_Norfolk	More than Likely Reasonably Foreseeable Reasonably Foreseeable	B1 B1 B1,B2 B1,B2,B8 B1,B2,B8 B1,B2,B8 B1,B2,B8 B1,B2,B8	Business Business Business Mixed Business Mixed Business Mixed Business Mixed Business Mixed Business Mixed Business	SQM SQM SQM SQM SQM SQM SQM SQM SQM	9400 9401 9402 11000 18400 22000 43000 150000	84 84 84 109 294 352 688 2400	0 0 0 0 0 0	13 13 17 47 56 110 384	0 0 0 0	55 55 72 194 232 454 1584	0 0 0 0 0	167 251 109 294 352 688 2400	0 0 0 0 0	Creation of new link between roundabout at B1113 and Tesco traffic signal junction Creation of new link between roundabout at B1113 and Tesco traffic signal junction N/A N/A N/A N/A N/A N/A N/A N/A
D85 D86 D87 D88 D89 D90 D91 D92 D93 D94	603328-302299 2017/2794 2017/2794 2017/2794 637040-297898 636692-297875 2018/2732 652795-302802 612459-301527 610543-300701	Hingham (HIN2), 2.24ha, B1, B2, B8 Keswick (KES2), 4ha, B1 business park Keswick (KES2), 4ha, B1 business park Keswick (KES2), 4ha, B1 business park Loddon (LOD2 - Little Money Road), 1.1ha, B1, B2, B8 Loddon (LOD3 - Beccles Road), 1.84ha, B1, B2, B8 Lodgo Stratton AAP (LNGS2 - Tharston Industrial Estate) 2.5ha Poringland (POR3), 4.3ha, B1 business park Wymondham AAP (WYM5) Browick Road Wymondham AAP (WYM6) Chestnut Drive Business Park	603328 302299 621818 304726 621818 304726 621818 304726 637040 297898 636692 297875 618579 292414 625795 302802 612459 301527 610543 300701	South_Norfolk	More than Likely Reasonably Foreseeable Reasonably Foreseeable	B1 B1 B1,B2 B1,B2,B8 B1,B2,B8 B1,B2,B8 B1,B2,B8 B1,B2,B8 B1,B2,B8	Business Business Business Mixed Business	SQM SQM SQM SQM SQM SQM SQM SQM SQM SQM	9400 9401 9402 11000 18400 22000 43000 150000 50000	84 84 109 294 352 688 2400 800	0 0 0 0 0 0 0	13 13 17 47 56 110 384 128	0 0 0 0 0	55 55 72 194 232 454 1584 528	0 0 0 0 0 0 0	167 251 109 294 352 688 2400 800	0 0 0 0 0 0	Creation of new link between roundabout at B1113 and Tesco traffic signal junction Creation of new link between roundabout at B1113 and Tesco traffic signal junction N/A
D85 D86 D87 D88 D89 D90 D91 D92 D93 D94 D95	603328-302299 2017/2794 2017/2794 2017/2794 637040-297898 636092-297875 2018/2732 625795-302802 612459-301527	Hingham (HIN2), 2.24ha, B1, B2, B8 Keswick (KES2), 4ha, B1 business park Keswick (KES2), 4ha, B1 business park Keswick (KES2), 4ha, B1 business park Loddon (LOD2 - Little Money Road), 1.1ha, B1, B2, B8 Loddon (LOD3 - Beccles Road), 1.84ha, B1, B2, B8 Long Stratton AAP (LNGS2 - Tharston Industrial Estate) 2.5ha Poringland (POR3), 4.3ha, B1 business park Wymondham AAP (WYM5) Browick Road Wymondham AAP (WYM7) Elm Farm Business Park Wymondham AAP (WYM7) Elm Farm Business Park (1.48ha)	603328 302299 621818 304726 621818 304726 621818 304726 637040 297898 636692 297875 618579 292414 625795 302802 612459 301527 610543 300701 613534 303437	South_Norfolk	More than Likely Reasonably Foreseeable Reasonably Foreseeable Reasonably Foreseeable	B1 B1 B1,B2 B1,B2,B8 B1,B2,B8 B1,B2,B8 B1,B2,B8 B1,B2,B8 B1,B2,B8 B1,B2,B8	Business Business Business Business Mixed Business Mixed Business Mixed Business Mixed Business Mixed Business Mixed Business Business	SQM SQM SQM SQM SQM SQM SQM SQM SQM SQM	9400 9401 9402 11000 18400 22000 43000 150000 50000 2309	84 84 84 109 294 352 688 2400 800 21	0 0 0 0 0 0 0 0	13 13 17 47 56 110 384 128 21	0 0 0 0 0 0	55 55 72 194 232 454 1584	0 0 0 0 0 0	167 251 109 294 352 688 2400 800 21	0 0 0 0 0 0 0	Creation of new link between roundabout at B1113 and Tesco traffic signal junction Creation of new link between roundabout at B1113 and Tesco traffic signal junction N/A N/A N/A N/A N/A N/A N/A Existing priority access
D85 D86 D87 D88 D89 D90 D91 D92 D93 D94 D95 D96	603328-302299 2017/2794 2017/2794 2017/2794 637040-297898 636692-297875 2018/2732 652795-302802 612459-301527 610543-300701	Hingham (HIN2), 2.24ha, B1, B2, B8 Keswick (KES2), 4ha, B1 business park Loddon (LOD2 - Little Money Road), 1.1ha, B1, B2, B8 Loddon (LOD3 - Beccles Road), 1.84ha, B1, B2, B8 Long Stratton AAP (LNGS2 - Tharston Industrial Estate) 2.5ha Poringland (POR3), 4.3ha, B1 business park Wymondham AAP (WYM5) Browick Road Wymondham AAP (WYM6) Estatut Drive Business Park Wymondham AAP (WYM7) Elm Farm Business Park (1.48ha) Wymondham AAP (WYM7) Elm Farm Business Park (1.48ha)	603328 302299 621818 304726 621818 304726 621818 304726 637040 297898 636692 297875 618579 292414 625795 302802 612459 301527 610543 300701 613534 303437 613534 303437	South_Norfolk	More than Likely Reasonably Foreseeable Reasonably Foreseeable Reasonably Foreseeable Reasonably Foreseeable Reasonably Foreseeable	B1 B1 B1,B2 B1,B2,B8 B1,B2,B8 B1,B2,B8 B1,B2,B8 B1,B2,B8 B1 B1 B1	Business Business Business Mixed Business Industrial	SQM SQM SQM SQM SQM SQM SQM SQM SQM SQM	9400 9401 9402 11000 18400 22000 43000 150000 50000 2309 298	84 84 109 294 352 688 2400 800	0 0 0 0 0 0 0 0 0	13 13 17 47 56 110 384 128	0 0 0 0 0 0 0	55 55 72 194 232 454 1584 528	0 0 0 0 0 0 0 0	167 251 109 294 352 688 2400 800	0 0 0 0 0 0 0 0	Creation of new link between roundabout at B1113 and Tesco traffic signal junction Creation of new link between roundabout at B1113 and Tesco traffic signal junction N/A N/A N/A N/A N/A N/A N/A Existing priority access Existing priority access
D85 D86 D87 D88 D89 D90 D91 D92 D93 D94 D95	603328-302299 2017/2794 2017/2794 2017/2794 637040-297898 636692-297875 2018/2732 652795-302802 612459-301527 610543-300701	Hingham (HIN2), 2.24ha, B1, B2, B8 Keswick (KES2), 4ha, B1 business park Keswick (KES2), 4ha, B1 business park Keswick (KES2), 4ha, B1 business park Loddon (LOD2 - Little Money Road), 1.1ha, B1, B2, B8 Loddon (LOD3 - Beccles Road), 1.84ha, B1, B2, B8 Long Stratton AAP (LNGS2 - Tharston Industrial Estate) 2.5ha Poringland (POR3), 4.3ha, B1 business park Wymondham AAP (WYM5) Browick Road Wymondham AAP (WYM6) Chestnut Drive Business Park Wymondham AAP (WYM7) Elm Farm Business Park (1.48ha) Wymondham AAP (WYM7) Elm Farm Business Park (1.48ha) Wymondham AAP (WYM7) Elm Farm Business Park (1.48ha)	603328 302299 621818 304726 621818 304726 621818 304726 637040 297898 636692 297875 618579 302802 612459 301527 610543 300701 613534 303437 613534 303437	South_Norfolk	More than Likely Reasonably Foreseable Reasonably Foreseable Reasonably Foreseable Reasonably Foreseable Reasonably Foreseable Reasonably Foreseable	B1 B1 B1 B1,B2 B1,B2,B8 B1,B2,B8 B1,B2,B8 B1,B2,B8 B1,B2,B8 B1,B2,B8 B1,B2,B8	Business Business Business Business Mixed Business Mixed Business Mixed Business Mixed Business Mixed Business Mixed Business Business	SQM SQM SQM SQM SQM SQM SQM SQM SQM SQM	9400 9401 9402 11000 18400 22000 43000 150000 50000 2309 298 298	84 84 84 109 294 352 688 2400 800 21 3	0 0 0 0 0 0 0 0	13 13 17 47 56 110 384 128 21 3	0 0 0 0 0 0	55 55 72 194 232 454 1584 528 21 3	0 0 0 0 0 0	167 251 109 294 352 688 2400 800 21 3	0 0 0 0 0 0 0 0 0 0	Creation of new link between roundabout at B1113 and Tesco traffic signal junction Creation of new link between roundabout at B1113 and Tesco traffic signal junction N/A
D85 D86 D87 D88 D89 D90 D91 D92 D93 D94 D95 D96 D97 D98	603328-302299 2017/2794 2017/2794 2017/2794 637040-297898 636692-297875 2018/2732 652795-302802 612459-301527 610543-300701	Hingham (HIN2), 2.24ha, B1, B2, B8 Keswick (KES2), 4ha, B1 business park Loddon (LOD2 - Little Money Road), 1.1ha, B1, B2, B8 Loddon (LOD3 - Beccles Road), 1.84ha, B1, B2, B8 Long Stratton AAP (LNGS2 - Tharston Industrial Estate) 2.5ha Poringland (POR3), 4.3ha, B1 business park Wymondham AAP (WYM5) Browick Road Wymondham AAP (WYM6) Estatut Drive Business Park Wymondham AAP (WYM7) Elm Farm Business Park (1.48ha) Wymondham AAP (WYM7) Elm Farm Business Park (1.48ha)	603328 302299 621818 304726 621818 304726 621818 304726 637040 297898 636692 297875 618579 292414 625795 302802 612459 301527 610543 300701 613534 303437 613534 303437 613534 303437	South_Norfolk	More than Likely Reasonably Foreseeable	B1 B1 B1,B2 B1,B2,B8 B1,B2,B8 B1,B2,B8 B1,B2,B8 B1,B2,B8 B1 B1 B1	Business Business Business Business Mixed Business Mixed Business Mixed Business Mixed Business Mixed Business Mixed Business Industrial Warehouse	SQM SQM SQM SQM SQM SQM SQM SQM SQM SQM	9400 9401 9402 11000 18400 22000 43000 150000 50000 2309 298	84 84 84 109 294 352 688 2400 800 21 3	0 0 0 0 0 0 0 0 0	13 13 17 47 56 110 384 128 21 3	0 0 0 0 0 0 0 0	55 55 72 194 232 454 1584 528 21 3	0 0 0 0 0 0 0 0 0	167 251 109 294 352 688 2400 800 21	0 0 0 0 0 0 0 0	Creation of new link between roundabout at B1113 and Tesco traffic signal junction Creation of new link between roundabout at B1113 and Tesco traffic signal junction N/A
D85 D86 D87 D88 D89 D90 D91 D91 D92 D93 D94 D95 D96 D97 D98 D99	603328-302299 2017/2794 2017/2794 2017/2794 2017/2798 637040-297898 636692-297875 2018/2732 625795-302802 6112459-301527 610543-300701 2017/2924 0 0 0	Hingham (HIN2), 2.24ha, B1, B2, B8 Keswick (KES2), 4ha, B1 business park Loddon (LOD2 - Little Money Road), 1.1ha, B1, B2, B8 Loddon (LOD3 - Beccles Road), 1.84ha, B1, B2, B8 Long Stratton AAP (LNGS2 - Tharston Industrial Estate) 2.5ha Poringland (POR3), 4.3ha, B1 business park Wymondham AAP (WYM6) Browick Road Wymondham AAP (WYM6) Chestnut Drive Business Park Wymondham AAP (WYM7) Elm Farm Business Park (1.48ha)	603328 302299 621818 304726 621818 304726 621818 304726 637040 297898 636692 297875 618579 292414 625795 302802 612459 301527 610543 300701 613534 303437 613534 303437 613534 303437	South_Norfolk	More than Likely Reasonably Foreseeable	B1 B1 B1,B2 B1,B2,B8 B1,B2,B8 B1,B2,B8 B1,B2,B8 B1,B2,B8 B1,B2,B8 B1,B2,B8 B1,B2,B8 B1,B2,B8	Business Business Business Mixed Business Mixed Business Mixed Business Mixed Business Mixed Business Mixed Business Business Business Industrial Warehouse Leisure	SQM SQM SQM SQM SQM SQM SQM SQM SQM SQM	9400 9401 9402 11000 18400 22000 43000 150000 50000 2309 298 298 379	84 84 84 109 294 352 688 2400 800 21 3 1	0 0 0 0 0 0 0 0 0 0	13 13 17 47 56 110 384 128 21 3	0 0 0 0 0 0 0 0 0	55 55 72 194 232 454 1584 528 21 3	0 0 0 0 0 0 0 0 0 0	167 251 109 294 352 688 2400 800 21 3	0 0 0 0 0 0 0 0 0 0	Creation of new link between roundabout at B1113 and Tesco traffic signal junction Creation of new link between roundabout at B1113 and Tesco traffic signal junction N/A
D85 D86 D87 D88 D89 D90 D90 D92 D93 D94 D95 D96 D97 D98 D99 D100	603328-302299 2017/2794 2017/2794 2017/2794 2017/2794 37040-297898 6360692-297875 2018/2732 625795-302802 612459-301527 610543-300701 2017/2924 0 0 0 0 611389-279536	Hingham (HIN2), 2.24ha, B1, B2, B8 Keswick (KES2), 4ha, B1 business park Loddon (LOD2 - Little Money Road), 1.1ha, B1, B2, B8 Loddon (LOD3 - Beccles Road), 1.84ha, B1, B2, B8 Long Stratton AAP (LNGS2 - Tharston Industrial Estate) 2.5ha Poringland (POR3), 4.3ha, B1 business park Wymondham AAP (WYM5) Browick Road Wymondham AAP (WYM5) Browick Road Wymondham AAP (WYM7) Elm Farm Business Park (1.48ha) Diss (DIS7), 2.21ha, non food retail, leisure (D2), offices (A2 only)	603328 302299 621818 304726 621818 304726 621818 304726 637040 297898 636692 297875 618579 292414 625795 302802 612459 301527 610543 300701 613534 303437 613534 303437 613534 303437 613534 303437 613534 303437 613534 303437	South_Norfolk	More than Likely Reasonably Foreseeable	B1 B1 B1,B2,B8 B1,B2,B8 B1,B2,B8 B1,B2,B8 B1,B2,B8 B1,B2,B8 B1,B2,B8 B1,B2,B8 B1,D2,B8 B1,D2,B8 B1,D2,B8	Business Business Business Mixed Business Mixed Business Mixed Business Mixed Business Mixed Business Mixed Business Industrial Warehouse Leisure Mixed Business	SQM SQM SQM SQM SQM SQM SQM SQM SQM SQM	9400 9401 9402 11000 18400 22000 43000 150000 2309 298 298 379 22100	84 84 84 109 294 352 688 2400 800 21 3 1 2	0 0 0 0 0 0 0 0 0 0	13 13 17 47 56 110 384 128 21 3 1 2	0 0 0 0 0 0 0 0 0 0	55 55 72 194 232 454 1584 528 21 3 1 2	0 0 0 0 0 0 0 0 0 0	167 251 109 294 352 688 2400 800 21 3 1 2	0 0 0 0 0 0 0 0 0 0 0 0	Creation of new link between roundabout at B1113 and Tesco traffic signal junction Creation of new link between roundabout at B1113 and Tesco traffic signal junction N/A
D85 D86 D87 D87 D88 D89 D90 D91 D91 D92 D93 D94 D95 D96 D97 D98 D90 D100 D101	603328-302299 2017/2794 2017/2794 2017/2794 2017/2794 637040-297898 636692-297875 2018/2732 625795-302802 612459-301527 6101373-20701 2017/2924 0 0 0 0 0 01 011389-279536 2012_1477E 2012_1477W	Hingham (HIN2), 2.24ha, B1, B2, B8 Keswick (KES2), 4ha, B1 business park Loddon (LOD2 - Little Money Road), 1.1ha, B1, B2, B8 Loddon (LOD3 - Beccles Road), 1.84ha, B1, B2, B8 Loddon (LOD3 - Beccles Road), 1.84ha, B1, B2, B8 Long Stratton AAP (LNGS2 - Tharston Industrial Estate) 2.5ha Poringland (POR3), 4.3ha, B1 business park Wymondham AAP (WYM5) Browick Road Wymondham AAP (WYM6) Browick Road Wymondham AAP (WYM7) Elm Farm Business Park (1.48ha) Diss (DIS7), 2.21ha, non food retail, leisure (D2), offices (A2 only) Norwich Research Park North East site	603328 302299 621818 304726 621818 304726 621818 304726 637040 297898 636692 297875 618579 292414 625795 302802 612459 301527 610543 300701 613534 303437 613534 303437 613534 303437 613534 303437 613534 303437 613534 303437 613534 303437 613534 303437	South_Norfolk	More than Likely Reasonably Foreseeable	B1 B1 B1,B2 B1,B2,B8 B1,B2,B2,B2 B1,B2 B1,	Business Business Business Mixed Business Industrial Warehouse Leisure Mixed Business R&D R&D	SOM SOM SOM SOM SOM SOM SOM SOM SOM SOM	9400 9401 9402 11000 18400 22000 43000 50000 50000 2309 298 379 22100 24610 43640	84 84 84 109 294 352 688 2400 21 3 1 2 152 197 349	0 0 0 0 0 0 0 0 0 0 0 0 0 0 0 0 0 0 0	13 13 17 47 56 110 384 128 21 3 1 2 24 14 271	0 0 0 0 0 0 0 0 0 0	55 55 72 194 232 454 1584 528 21 3 1 2 101 197	0 0 0 0 0 0 0 0 0 0 0 0 0	167 251 109 294 352 688 2400 21 3 1 2 152 197 349	0 0 0 0 0 0 0 0 0 0 0 0 0 0 0 0 0 0 0	Creation of new link between roundabout at B1113 and Tesco traffic signal junction Creation of new link between roundabout at B1113 and Tesco traffic signal junction N/A
D85 D86 D87 D87 D88 D89 D90 D91 D91 D92 D93 D94 D95 D96 D97 D98 D90 D100 D101	603328-302299 2017/2794 2017/2794 2017/2794 637040-297898 636692-297875 2018/2732 625795-302802 612459-301527 610543-300701 2017/2924 0 0 0 0 611389-279536 2012_1477E	Hingham (HIN2), 2.24ha, B1, B2, B8 Keswick (KES2), 4ha, B1 business park Keswick (KES2), 4ha, B1 business park Keswick (KES2), 4ha, B1 business park Loddon (LOD2 - Little Money Road), 1.1ha, B1, B2, B8 Loddon (LOD3 - Beccles Road), 1.84ha, B1, B2, B8 Lond Stratton AAP (LNGS2 - Tharston Industrial Estate) 2.5ha Poringland (POR3), 4.3ha, B1 business park Wymondham AAP (WYM5) Browick Road Wymondham AAP (WYM6) Enstruct Prive Business Park Wymondham AAP (WYM7) Elm Farm Business Park (1.48ha) Norwich Research Park North East site	603328 302299 621818 304726 621818 304726 621818 304726 637040 297898 636692 297875 618579 292414 625795 302802 612459 301527 610543 300701 613534 303437 613534 303437 613534 303437 613534 303437 613534 303437 613534 303437	South_Norfolk	More than Likely Reasonably Foreseeable	B1 B1 B1,B2 B1,B2,B8 B1,B2,B8 B1,B2,B8 B1,B2,B8 B1,B2,B8 B1,B2,B8 B1,B2,B8 B1,B2,B8 B1,B2,B8 B1,B2,B8 B1,B2,B8 B1,B2,B8 B1,B2,B8	Business Business Business Mixed Business Industrial Warehouse Leisure Mixed Business R&D	SOM SOM SOM SOM SOM SOM SOM SOM SOM SOM	9400 9401 9402 11000 18400 22000 43000 150000 2309 298 298 298 298 2910 24610	84 84 84 109 294 352 688 2400 800 21 3 1 2	0 0 0 0 0 0 0 0 0 0 0 0 0	13 13 17 47 56 110 384 128 21 3 1 2 24	0 0 0 0 0 0 0 0 0 0	55 55 72 194 232 454 1584 528 21 3 1 2 101	0 0 0 0 0 0 0 0 0 0 0	167 251 109 294 352 688 2400 800 21 3 1 2	0 0 0 0 0 0 0 0 0 0 0 0 0	Creation of new link between roundabout at B1113 and Tesco traffic signal junction Creation of new link between roundabout at B1113 and Tesco traffic signal junction N/A
D85 D86 D87 D88 D89 D90 D91 D92 D93 D94 D95 D96 D97 D96 D97 D98 D99 D100 D101 D102	603328-302299 2017/2794 2017/2794 2017/2794 2017/2794 637040-297898 636692-297875 2018/2732 625795-302802 612459-301527 6101373-20701 2017/2924 0 0 0 0 0 01 011389-279536 2012_1477E 2012_1477W	Hingham (HIN2), 2.24ha, B1, B2, B8 Keswick (KES2), 4ha, B1 business park Loddon (LOD2 - Little Money Road), 1.1ha, B1, B2, B8 Loddon (LOD3 - Beccles Road), 1.84ha, B1, B2, B8 Loddon (LOD3 - Beccles Road), 1.84ha, B1, B2, B8 Long Stratton AAP (LNGS2 - Tharston Industrial Estate) 2.5ha Poringland (POR3), 4.3ha, B1 business park Wymondham AAP (WYM5) Browick Road Wymondham AAP (WYM6) Browick Road Wymondham AAP (WYM7) Elm Farm Business Park (1.48ha) Diss (DIS7), 2.21ha, non food retail, leisure (D2), offices (A2 only) Norwich Research Park North East site	603328 302299 621818 304726 621818 304726 621818 304726 637040 297898 636692 297875 618579 302802 612459 301527 610543 300701 613534 303437 613534 303437 613534 303437 613534 303437 613534 303437 613534 303437 613534 303437 613534 303437 613534 303437 613534 303437 613534 303437 613534 303437 613534 303437 613534 303437 613534 303437 613534 303437 613534 303437	South_Norfolk	More than Likely Reasonably Foreseeable	B1 B1 B1,B2 B1,B2,B8 B1,B2,B2,B2 B1,B2 B1,	Business Business Business Mixed Business Industrial Warehouse Leisure Mixed Business R&D R&D	SOM SOM SOM SOM SOM SOM SOM SOM SOM SOM	9400 9401 9402 11000 18400 22000 43000 50000 50000 2309 298 379 22100 24610 43640	84 84 84 109 294 352 688 2400 21 3 1 2 152 197 349	0 0 0 0 0 0 0 0 0 0 0 0 0 0 0 0 0 0 0	13 13 17 47 56 110 384 128 21 3 1 2 24 14 271	0 0 0 0 0 0 0 0 0 0	55 55 72 194 232 454 1584 528 21 3 1 2 101 197	0 0 0 0 0 0 0 0 0 0 0 0 0	167 251 109 294 352 688 2400 21 3 1 2 152 197 349	0 0 0 0 0 0 0 0 0 0 0 0 0 0 0 0 0 0 0	Creation of new link between roundabout at B1113 and Tesco traffic signal junction Creation of new link between roundabout at B1113 and Tesco traffic signal junction N/A

										-			13	1.0	15	Light Veh	icles - Cars a	and LGVs	10	20	21	22	22	2/1	25	HGVs	27	28	20 2
													15	Arrivals	15	10	2025	10	17	Total	21	LL	Arrivals	27	23	2025	27	20	Total
													08:00-09:00		17:00-18:00	08:00-09:00	Departures 10:00-16:00		08:00-09:00	T	17:00-18:00	08:00-09:00	T	17:00-18:00	08:00-09:00	10:00-16:00		08:00-09:00	10:00-16:00 17:00-1
Model Reference	Application Number	Site Name	District	Uncertainty	Landuse	Site Type	Unit	Total Size	Total Jobs	TotalDwell / Beds / Area	2025Jobs		AM	IP	PM	AM	IP	PM	AM	IP	PM	AM	IP	PM	AM	IP	PM	AM	IP PM
	3PL/2017/0996/O	Attleborough Sue (emp)	Breckland	Near Certain	A1	Retail	SQM	2600	173	0	0	Sqm 0	0	0	0	0	0	0	0	0	0	0	0	0	0	0	0	0	0 0
A2	3PL/2017/0996/O	Attleborough Sue (emp)	Breckland	Near Certain	A2	Financial	SQM	1400	88	0	0	0	0	0	0	0	0	0	0	0	0	0	0	0	0	0	0	0	0 0
A3	3PL/2017/0996/O	Attleborough Sue (emp)	Breckland	Near Certain	D1	Leisure	SQM	2100	8	0	0	0	0	0	0	0	0	0	0	0	0	0	0	0	0	0	0	0	0 0
A4	3PL/2017/0996/O	Attleborough Sue (res)	Breckland	Near Certain	C3	Residential	Dwellings	4000	0	4000	0	1320	160	191	434	470	183	194	630	374	628	5	4	4	4	4	3	9	8 7
		Former Grampian Food Site Land at London Road	Breckland Breckland	Near Certain Near Certain	C3 C3	Residential Residential	Dwellings Dwellings	165 375	0	165 375	0	54 375	7 45	8 54	18 123	19 134	8 52	8 55	26 179	15 106	26 179	0 2	0	0	0	0	0	0	0 0 2
A7	3PL/2017/1615/D	Land North of Norwich Road Land at Haverscroft House Farm	Breckland Breckland	Near Certain Near Certain	C3 C3	Residential Residential	Dwellings	327	0	327 200	0	82 50	10	12	27	29	11	12	39 24	23	39 24	0	0	0	0	0	0	1 0	0 0
A9	3PL/2016/1454/H	Former Malthouse	Breckland	Near Certain	C3	Residential	Dwellings	127	0	127	0	32	4	5	10	11	4	5	15	9	15	0	0	0	0	0	0	0	0 0
		Westfield Road Land off Swanton Road	Breckland Breckland	Near Certain Near Certain	C3	Residential Residential		100 216	0	100 216	0	25 54	7	8	8 18	19	7	8	12 26	7 15	12 26	0	0	0	0	0	0	0	0 0
		Land at Greenfields Road Land off Sporle Road	Breckland Breckland	Near Certain Near Certain	C3 C3	Residential	Dwellings Dwellings		0	279 130	0	70 40	8	10	23 13	25 14	10	10 6	33 19	20 11	33 19	0	0	0	0	0	0	0	0 0
A14	3PL/2015/0917/O	Norwich Road, Swaffham	Breckland	Near Certain	C3	Residential	Dwellings	185	0	185	0	46	6	7	15	16	6	7	22	13	22	0	0	0	0	0	0	0	0 0
		Land to the West of Brandon Road Land to the West of Brandon Road	Breckland Breckland	Near Certain Near Certain	A1 C2	Retail Residential	SQM Beds	650 104	43 21	104	9	0	0	9	11 0	0	9	10	10	18 0	22 0	0	0	0	0	0	0	0	0 0
A17	3PL/2017/1487/O	Land to the West of Brandon Road Land to the porth of Norwich Road Swaffham	Breckland Breckland	Near Certain Near Certain	C3 C3	Residential	Dwellings Dwellings	160	0	160 165	0	40 41	5	6	13 14	14 15	6	6	19 20	11 12	19 20	0	0	0	0	0	0	0	0 0
A19		Land to the west of Watton Road Swaffham	Breckland	Near Certain	C3	Residential		175	0	175	0	44	5	6	14	16	6	6	21	12	21	0	0	0	0	0	0	0	0 0
A20	3PL/2011/0805/O	Land North of Red House Norwich Road, Thetford, Croxton & Kilverstone	Breckland	Near Certain	C3	Residential	Dwellings	5000	0	5000	0	1250	151	180	411	445	173	184	596	354	595	5	4	4	4	4	3	9	8 6
A21	3PL/2011/0805/O	Land North of Red House Norwich Road, Thetford, Croxton & Kilverstone	Breckland	Near Certain	B1,B2,B8	Mixed Busine	ss SQM	22500	360	0	72	0	16	5	2	3	5	14	18	10	16	1	1	0	1	1	0	2	2 1
A22	3PL/2017/1576/D	Land North of Red House Norwich Road, Thetford, Croxton & Kilverstone	Breckland	Near Certain	C3	Residential	Dwellings	343	0	343	0	69	8	10	23	24	10	10	33	19	33	0	0	0	0	0	0	0	0 0
		Land at Thetford Road	Breckland	Near Certain	C3	Residential			0	180	0	36	4	5	12	13	5	5	17	10	17	0	0	0	0	0	0	0	0 0
		Land south of Mallard Road Former RAF Radar Site	Breckland Breckland	Near Certain Near Certain	C3 C3	Residential Residential	Dwellings	177	0	177 113	0	35 113	4 14	5 16	12 37	13 40	5 16	5 17	17 54	10 32	17 54	0	0	0	0	0	0	0	0 0
A26	3PL/2016/0084/F	Lancaster Avenue	Breckland	Near Certain	C3	Residential	Dwellings	106	0	106	0	21	3	3	7	8	3	3	10	6	10	0	0	0	0	0	0	0	0 0
		Land to the west of Shipdham Road Land off Shipdham Road	Breckland Breckland	More than likely More than likely	C3	Residential Residential		130 210	0	130 210	0	80 60	10 7	12	26 20	28 21	11 8	12	38 29	23 17	38 29	0	0	0	0	0	0	1	0 0
A29	LP[025]030	Land to the east of Shipdham Road	Breckland	More than likely	C3	Residential	Dwellings	290	0	290	0	115	14	17	38	41	16	17	55	33	55	0	0	0	0	0	0	1	1 1
		Land to the east of Brandon Road Land to the south of Norwich Road	Breckland Breckland	More than likely More than likely	C3	Residential Residential	- 3	175 185	0	175 185	0	75 85	9 10	11	25 28	30	10 12	11	36 41	21	36 40	0	0	0	0	0	0	1	1 0
		Land to the north of Norwich Road Shipdham Airfield Industrial Estate	Breckland Breckland	More than likely Near Certain	C3 B2	Residential Industrial		165 980	0 11	165 0	0 11	65 0	8	9	21	23	9	10	31	18	31	0	0	0	0	0	0	0	0 0
A34	3PL/2017/1552/F	Trox UK Ltd,Caxton Way Thetford	Breckland	Near Certain	B8	Warehouse	SQM	1841	9	0	9	0	0	0	0	0	0	0	0	0	0	0	0	0	0	0	0	1	0 0
	3PL/2017/0840/O 3PL/2017/0840/O	Tulip Viking, Caxton Road, Thetford Tulip Viking, Caxton Road, Thetford	Breckland Breckland	Near Certain Near Certain	B1a B1,B8	Office Mixed Busine	SQM ss SQM	557 13338	19 85	0	19 17	0	2	1	0	0	1	2	2	1	2	0	0	0	0	0	0	0 1	0 0
		Land to the west of Caxton Way Thetford	Breckland	Near Certain	B1	Business		5000	44	0	9	0	4	1	0	0	1	3	4	1 2	3	0	0	0	0	0	0	0	0 0
A39	3PL/2019/1167/O	Land to the west of Caxton Way Thetford Land to the west of Caxton Way Thetford	Breckland Breckland	Near Certain Near Certain	B2 B8	Industrial Warehouse	SQM	5000 5000	56 25	0	5	0	0	0	0	0	0	0	0	0	0	0	0	0	0	0	0	0	0 0
		Quantrill Structural Engineers Ltd Church Road, Griston IP25 6QA Quantrill Structural Engineers Ltd Church Road, Griston IP25 6QA	Breckland Breckland	Near Certain Near Certain	B2 B1	Industrial Business	SQM SQM	270 390	3	0	3	0	1	0	0	0	0	1	1 2	1	1	0	0	0	0	0	0	0	0 0
B1	20140787	Land to North of, Springfield, Acle, Norwich, NR13 3JW	Broadland	Near Certain	C3	Residential	Dwellings	6	0	6	0	1	0	0	0	0	0	0	0	0	0	0	0	0	0	0	0	0	0 0
		Land to North of, Springfield, Acle, Norwich, NR13 3JW Land north of Norwich Road, Acle, Norwich	Broadland Broadland	Near Certain Near Certain	C3	Residential Residential	Dwellings	140	0	140	0	132	16	19	0 43	47	18	19	63	37	63	1	0	0	0	0	0	1	0 0
		Land Adj. Hillside Farm,,,, Reedham Road, Acle, Norwich, NR13 3DF Land North of, Sir William's Lane,, Aylsham, Norwich	Broadland Broadland	Near Certain Near Certain	C3 C3	Residential Residential	Dwellings	30 40	0	30 40	0	30 40	4	4	10 13	11 14	4	4	14 19	8 11	14 19	0	0	0	0	0	0	0	0 0
B6	20161711	Aegel House, Burgh Road, Aylsham, Norwich, NR11 6AS	Broadland	Near Certain	C3	Residential	Dwellings	22	0	22	0	22	3	3	7	8	3	3	10	6	10	0	0	0	0	0	0	0	0 0
B7 B8		Land Adj. 20, Yarmouth Road, Blofield, Norwich, NR13 4JS Former Piggeries, Manor Farm, Yarmouth Road, Blofield, Norwich, NR13 4JS	Broadland Broadland	Near Certain Near Certain	C3	Residential Residential		13	0	13	0	6 13	2	1 2	4	5	2	2	6	4	6	0	0	0	0	0	0	0	0 0
B9	20150700	Garden Farm, Land South of Yarmouth Road and North of Lingwood Road, Blofield, Nor Garden Farm, Phase 2, Land South of Yarmouth Road, Blofield, Norwich, NR13 4JG	Broadland	Near Certain	C3	Residential	- 3	21	0	21	0	21	3	3	7	7	3	3	10	6	10	0	0	0	0	0	0	0	0 0
B11	20162199	Land off Blofield Corner Road, Blofield Heath, Norwich	Broadland Broadland	Near Certain Near Certain	C3	Residential Residential		20 36	0	20 36	0	20 36	4	5	12	13	5	5	10 17	10	10 17	0	0	0	0	0	0	0	0 0
		Land to the north of Yarmouth Road, Blofield, Norwich Land at Yarmouth Road, Postwick/Brundall, Norwich	Broadland Broadland	Near Certain More than Likely	C3	Residential Residential	Dwellings	163	0	163 155	0	163 88	20 11	24 13	54 29	58 31	23 12	24 13	78 42	46 25	78 42	0	0	0	0	0	0	1	1 1 1 0
B14	20150082	Land North of Mead Close, Buxton With Lamas, Norwich, NR10 5EL	Broadland	More than Likely	C3	Residential	Dwellings	20	0	20	0	20	2	3	7	7	3	3	10	6	10	0	0	0	0	0	0	0	0 0
B15 B16		Land East of Gayford Road Land adj former Railway Line, Rectory Road, Coltishall, Norwich, NR12 7HR	Broadland Broadland	Reasonably Foreseeable Near Certain	C3	Residential Residential	Dwellings	30	0	20 30	0	30	0 4	4	10	11	4	4	14	8	14	0	0	0	0	0	0	0	0 0
B17		Land at Jordan's Scrapyard Land adj St Marys Care Home, North Walsham Road, Spixworth, Norwich, NR12 7BZ	Broadland Broadland	Reasonably Foreseeable Near Certain	C3	Residential Residential			0	30 18	0	30 18	4	4	10	11	4 2	4	14	8	14 q	0	0	0	0	0	0	0	0 0
B19	20170196	Former David Rice Hospital Site, Drayton High Road, Drayton, Norwich	Broadland	Near Certain	C3	Residential	Dwellings	29	0	29	0	10	1	1	3	4	1	1	5	3	5	0	0	0	0	0	0	0	0 0
		Land off Drayton High Road, Drayton, Norwich Land Adj., Hall Lane, Drayton, Norwich	Broadland Broadland	Near Certain Near Certain	C3	Residential Residential	Dwellings Dwellings	71 200	0	200	0	71 25	3	10	23 8	25 9	3	10	34 12	7	34 12	0	0	0	0	0	0	0	0 0
B22	DRA2	Land East of School Road Aitchison Brothers Garage, 75 The Green, Freethorpe, Norwich, NR13 3NY	Broadland Broadland	Hypothetical Near Certain	C3 C3	Residential Residential	Dwellings	20	0	20	0	0	0	0	0	0	0	0	0	0	0	0	0	0	0	0	0	0	0 0
B24	FRE1	Alternson Bromers Garage, 7s ine Green, Freethorpe, Norwich, NK13.3NY Land north of Palmers Lane Land at Former Little Plumstead Hospital, Hospital Road, Great Little Plumstead, Norwig	Broadland Broadland	More than Likely Near Certain	C3 C3	Residential Residential	Dwellings	10	0	10 21	0	9	1 0	1 0	3	3	1 0	1 0	4 0	3	4 0	0	0	0	0	0	0	0	0 0
		Little Plumstead Hospital West, Hospital Road, Little Plumstead, Norwich, NR13 5EW	Broadland	Near Certain	C3	Residential		35	0	35	0	35	4	5	12	12	5	5	17	10	17	0	0	0	0	0	0	0	0 0
		Land to the North East Side of, Church Road, Great Plumstead, Norwich Land off Rosebery Road, Great Plumstead, Norwich, NR13 5EA	Broadland Broadland	Near Certain Near Certain	C3 C3	Residential Residential			0	11 22	0	11 22	1 3	2	4 7	4 8	2	2	5 10	3 6	5 10	0	0	0	0	0	0	0	0 0
		Phase 1, Royal Norwich Golf Club, Drayton High Road, Hellesdon, Norwich, NR6 5AH	Broadland	Near Certain	C3	Residential			0	95	0	95	11	14	31	34	13	14	45	27	45	0	0	0	0	0	0	1	1 0
B30	20151770	Royal Norwich Golf Club, Drayton High Road, Hellesdon, Norwich, NR6 5AH	Broadland	Near Certain	C3	Residential	Dwellings	892	0	892	0	267	32	39	88	95	37	39	127	76	127	1	1	1	1	1	1	2	2 1
	20161770	Land at Hospital Grounds, southwest of Drayton Road Land to the East of Holt Road, Horsford, Norwich	Broadland Broadland	Reasonably Foreseeable Near Certain	C3 C3	Residential Residential			0	300 254	0	25 254	3 31	4 37	8 84	9 90	35	4 37	12 121	7 72	12 121	1	0	0	0	0	0	0 2	0 0 2 1
B34	HNF1	Land West of Holt Road, Horsford, Norwich Land East of Manor Road	Broadland Broadland	Near Certain Near Certain	C3 C3	Residential Residential	Dwellings Dwellings	84 69	0	84 69	0	84 69	10 8	12 10	28 23	30 25	12 10	12 10	40 33	24 20	40 33	0	0	0	0	0	0	1	1 0 0 0
B36	20171116	Offices, Atlas Works, Norwich Road, Lenwade, Norwich, NR9 5SL Oaks Lane, Postwick, Norwich, NR13 5HD	Broadland Broadland	Hypothetical Near Certain	C3	Residential Residential	Dwellings	12	0	22 12	0	12	1	2	0 4	0 4	2	2	6	3	6	0	0	0	0	0	0	0	0 0
B37	871709	Land at Station Road, Reedham, Norwich New Road, Reepham	Broadland Broadland	Near Certain Reasonably Foreseeable	C3 C3	Residential Residential		9	0	19 9	0	19 0	2	3	6 0	7	3	3	9	5 0	9	0	0	0	0	0	0	0	0 0
	DED4	Land off Broomhill Lane Land West of Burlingham Road, South Walsham, Norwich, NR13 6DN	Broadland Broadland	More than Likely Near Certain	C3 C3	Residential Residential			0	120 21	0	20 21	2	3	7	7	3	3	10 10	6	10 10	0	0	0	0	0	0	0	0 0
B39				Near Certain	C3	Residential			0	10	0	10	1	1	3	4	1	1	5	3	5	0	0	0	0	0	0	0	0 0
B39 B40 B41	20161643 20150188	Former Hamper People, 31, Norwich Road, Strumpshaw, Norwich, NR13 4AG	Broadland																								+		
B39 B40 B41 B42	20161643 20150188 20171622		Broadland Broadland Broadland	Near Certain Near Certain	C3	Residential Residential			0	10	0	10	1	1	2	2	1	1	3	2	3	0	0	0	0	0	0	0	0 0
B39 B40 B41 B42 B43	20161643 20150188 20171622 20181400	Former Hamper People, 31, Norwich Road, Strumpshaw, Norwich, NR13 4AG Land at Mill Road, Strumpshaw, Norwich	Broadland	Near Certain			Dwellings				-			-	-		-	1 1 14			-	_					Ü	Ü	
B39 B40 B41 B42 B43 B44 B45	20161643 20150188 20171622 20181400 20172148 20151132	Former Hamper People, 31. Norwich Road, Strumpshaw, Norwich, NR13 4AG Land at Mill Road, Strumpshaw, Norwich 1-4 Station Road, Swannington, Norwich, NR9 5SY Land off Beech Avenue, Taverham, Norwich Oasis Sport and Leisure Centre, 4 Pound Lane, Thorpe St Andrew, Norwich, NR7 0UB	Broadland Broadland Broadland Broadland	Near Certain Near Certain Near Certain Hypothetical	C3 C3	Residential Residential Residential	Dwellings Dwellings Dwellings	6 93 27	0 0	6 93 27	0 0	6 93 0	1 11 0	13	2 31 0	33	1 13 0	1 14 0	3 44 0	2 26 0	3 44 0	0 0	0 0	0 0	0 0	0 0	0 0	0 1 0	0 0 1 0 0 0
B39 B40 B41 B42 B43 B44 B45 B46	20161643 20150188 20171622 20181400 20172148 20151132 20160423	Former Hamper People, 31, Norwich Road, Strumpshaw, Norwich, NR13 4AG Land at Mill Road, Strumpshaw, Norwich 1-4 Station Road, Swannington, Norwich, NR9 5SY Land off Beech Avenue, Taverham, Norwich	Broadland Broadland Broadland	Near Certain Near Certain Near Certain	C3	Residential Residential	Dwellings Dwellings Dwellings Dwellings	6 93 27 71	0	93	0	6 93	1 11	1 13	2	33	1 13	1 14 0 0	3 44	2 26	3 44	0	0	0	0	0	0	0	0 0

B50		Land at Brook Farm & Laurel Farm, Green Lane, Thorpe St Andrew, Norwich Land to the North of Sprowston and Old Catton, Btn Wroxham Road & St Faiths Road, S	Broadland Broadland	More than Likely More than Likely	C3	Residential Residential	Dwellings Dwellings	600 733	0	600 733	0	22 600	3 73	3 87	7 197	8 214	3 83	3 88	10 286	170	10 286	2	2	2	2	2	1	0 4	0 4
B51	20161058	Land to the North of Sprowston and Old Catton, Btn Wroxham Road & St Faiths Road, S	Broadland	More than Likely	C3	Residential	Dwellings	2787	0	2787	0	18	2	3	6	6	2	3	9	5	9	0	0	0	0	0	0	0	0
		Phase 4, Blue Boar Lane, Sprowston, Norwich Phase 5, Blue Boar Lane, Sprowston, Norwich	Broadland Broadland	Near Certain Near Certain	C3	Residential Residential		66	0	66	0	66	8	10 0	0	23 0	9	10 0	31 0	19 0	31 0	0	0	0	0	0	0	0	0
B54		Phase 1a - Part 1, Land at Blue Boar Lane, Sprowston, Norwich	Broadland	Near Certain	C3	Residential	Dwellings	115	0	115	0	102	12	15	34	36	14	15	49	29	49	0	0	0	0	0	0	1	1
		Phase 1a - Part 2, Land at Blue Boar Lane, Sprowston, Norwich	Broadland	Near Certain	C3	Residential	Dwellings	54	0	54	0	48	6	7	16	17	7	7	23	14	23	0	0	0	0	0	0	0	0
B56		HH3 & HH4, Land at Blue Boar Lane, Sprowston, Norwich	Broadland	Near Certain	C3	Residential	Dwellings		0	254	0	226	27	33	74	80	31	33	108	64	108	1	1	1	1	1	0	2	1
		Parcel P3, Land at Blue Boar Lane, Sprowston, NR7 8RT Parcel P4, Land at Blue Boar Lane, Sprowston, Norwich, NR7 8RT	Broadland Broadland	Near Certain Near Certain	C3	Residential Residential	Dwellings Dwellings	144 109	0	144 109	0	128 97	16 12	18 14	42 32	46 35	18 13	19 14	61 46	36 27	61 46	1 0	0	0	0	0	0	1	1
		Parcel TW2, Land at Blue Boar Lane, Sprowston, Norwich, NR7 8RN	Broadland	Near Certain	C3	Residential	Dwellings	150	0	150	0	134	16	19	44	48	19	20	64	38	64	1	0	0	0	0	0	1	1
B60 B61		Parcels TW3 & TW4, Land at Blue Boar Lane, Sprowston, Norwich, NR7 8RN Land East of, Buxton Road, Spixworth, Norwich	Broadland Broadland	Near Certain Near Certain	C3	Residential Residential	Dwellings Dwellings		0	128 225	0	114 20	14	16	37	41	16	17	54 10	32 6	54 10	0	0	0	0	0	0	1	1
		Land off Salhouse Road, Rackheath	Broadland	Near Certain	C3	Residential			0	29	0	29	4	4	10	10	4	4	14	8	14	0	0	0	0	0	0	0	0
B63 B64		Land off Salhouse Road, Rackheath, Norwich, NR13 6PE Land South of Moorsticks, Buxton Road, Spixworth, Norwich	Broadland Broadland	Near Certain Near Certain	C3	Residential Residential		10 19	0	10 19	0	10 19	1	1	3	4	1	1	5	3	5	0	0	0	0	0	0	0	0
		Land South of Moor Sticks, Buxton Road, Spixworth, Norwich Land off Green Lane West, Rackheath, Norwich	Broadland	More than Likely	C3	Residential		50	0	50	0	25	3	4	8	9	3	4	12	7	12	0	0	0	0	0	0	0	0
B66	20160395	Land South of Green Lane East, Rackheath, Norwich	Broadland	Near Certain	C3	Residential	Dwellings	157	0	157	0	147	18	21	48	52	20	22	70	42	70	1	0	0	0	0	0	1	1
B67 B68		Land South of Salhouse Road, Sprowston, Norwich P1 Land South of Salhouse Road, Sprowston, Norwich P2	Broadland Broadland	Near Certain Near Certain	C3	Residential Residential		243 560	0	243 560	0	200 410	24 50	29 59	66 135	71	28 57	29 60	95 196	57 116	95 195	1 2	1	1	1	1	0	1	1
		Land South of Salhouse Road, Sprowston, Norwich	Broadland	Near Certain	C3	Residential	Dwellings	380	0	380	0	190	23	27	63	68	26	28	91	54	90	1	1	1	1	1	0	1	1
B70 B71		Racecourse Plantation, Plumstead Road East, Thorpe St Andrew, Norwich, NR7 9LW Land North of Smee Lane, Great Plumstead, Norwich	Broadland Broadland	More than Likely Near Certain	C3	Residential Residential	Dwellings Dwellings	300 272	0	300 272	0	290	35 2	42 3	95 7	103 7	40 3	43	138 10	6	138	0	0	0	0	0	0	0	0
B72	20180194	Land North of Smee Lane, Great Plumstead, Norwich	Broadland	Near Certain	C3	Residential	Dwellings	11	0	11	0	2	0	0	1	1	0	0	1	1	1	0	0	0	0	0	0	0	0
B73 B74		Land at St Faiths Road, Old Catton, Norwich Land East of Broadland Business Park	Broadland Broadland	Near Certain More than Likely	C3 C3	Residential Residential		328 315	0	328 315	0	295 20	36 2	43	97 7	105 7	41 3	43 3	141 10	83	140 10	1 0	1 0	1	1 0	1	1 0	2	2
B75	GT11	Land East of Broadland Business Park	Broadland	More than Likely	C3	Residential	Dwellings	235	0	235	0	0	0	0	0	0	0	0	0	0	0	0	0	0	0	0	0	0	0
B76 B77		Norwich RFU North Rackheath	Broadland Broadland	Reasonably Foreseeable Reasonably Foreseeable	C3	Residential Residential		250 3000	0	250 3000	0	20 50	6	7	7 16	7 18	7	7	10 24	14	10 24	0	0	0	0	0	0	0	0
B78	GT18	Land South of Green Lane West	Broadland	More than Likely	C3	Residential	Dwellings	322	0	322	0	75	9	11	25	27	10	11	36	21	36	0	0	0	0	0	0	1	0
B79 B80		White House Farm (North East) Land East of Broadland Business Park (North)	Broadland Broadland	More than Likely Reasonably Foreseeable	C3	Residential Residential		516 350	0	516 350	0	458 20	55 2	66 3	151 7	163 7	64 3	67 3	218 10	130 6	218 10	0	0	0	0	0	0	3	0
B81	GT8	Land North of Plumstead Road	Broadland	Reasonably Foreseeable	C3	Residential	Dwellings	45	0	45	0	45	5	6	15	16	6	7	21	13	21	0	0	0	0	0	0	0	0
B82 B83		Acle, west of Acle Sation (ACL2), B1, B2, B8 employment element 1 Acle, former station yard (ACL3) B2 1ha min	Broadland Broadland	Reasonably Foreseeable Reasonably Foreseeable	B1 B2	Business Industrial	SQM SQM	181 10000	2 111	0	0	0	0	0	0	0	0	0	0	0	0	0	0	0	0	0	0	0	0
B84	620566-327916	Aylsham, Dunkirk Industrial Estate east, south of Banningham Roa	Broadland	Reasonably Foreseeable	B2	Industrial	SQM	30000	333	0	0	0	0	0	0	0	0	0	0	0	0	0	0	0	0	0	0	0	0
		Aylsham, Dunkirk Industrial Estate west, south of Banningham Roa Blofield, South of A47/north of Yarmouth Road, employment elem	Broadland Broadland	Reasonably Foreseeable Reasonably Foreseeable	B2 B1	Industrial Business	SQM	10000 4000	111 36	0	0	0	0	0	0	0	0	0	0	0	0	0	0	0	0	0	0	0	0
B87	602674-324280	Foulsham, Old Railway Yard, Station Road (FOU2), 1.1ha	Broadland	Reasonably Foreseeable	B1,B2,B8	Mixed Busines	s SQM	11000	176	0	0	0	0	0	0	0	0	0	0	0	0	0	0	0	0	0	0	0	0
B88 B89		Growth Triangle (GT7) Land south of salhouse Road Non residentia Horsham St Faith, North of Norwich Airport (HNF2) B1, B2, B8; 35h	Broadland Broadland	Reasonably Foreseeable Reasonably Foreseeable	A1 B1,B2,B8	Retail Mixed Busines	SQM s SQM	0 350000	0 5600	0	0	0	0	0	0	0	0	0	0	0	0	0	0	0	0	0	0	0	0
B90	621272-315278	Horsham St Faith, Abbey Farm (HNF3) B1, B2, B8, 2.9ha	Broadland	Reasonably Foreseeable	B1,B2,B8 B1,B2,B8	Mixed Busines	s SQM	29000	464	0	0	0	0	0	0	0	0	0	0	0	0	0	0	0	0	0	0	0	0
		Reepham, former station yard (REP2), employment element Reepham, former station yard (REP2), employment element	Broadland Broadland	Near Certain Near Certain	A1 C2	Retail Residential	SQM SQM	418 148	28 12	0	0	0	0	0	0	0	0	0	0	0	0	0	0	0	0	0	0	0	0
B93	628391-309029	Thorpe St Andrew, Thorpe Business Park (TSA1) B1, B2, B8, 45.9ha	Broadland	Reasonably Foreseeable	B1,B2,B8	Mixed Busines	s SQM	459000	7344	0	1469	0	318	92	36	57	110	283	375	202	319	29	15	6	18	19	6	47	33
B95	0	Growth Triangle, Broadland Business Park north (GT9) Growth Triangle, Broadland Business Park north (GT9)	Broadland Broadland	Reasonably Foreseeable Reasonably Foreseeable	B1 B2,B8	Business Mixed Busines	s SQM	7800 49700	69 343	0	0	0	0	0	0	0	0	0	0	0	0	0	0	0	0	0	0	0	0
B96 B97	628988-308874	Growth Triangle, Broadland Gate (GT10) Growth Triangle, Broadland Gate (GT10)	Broadland Broadland	Reasonably Foreseeable Reasonably Foreseeable	B1,B8 A1.A2.A3.A4	Mixed Busines Retail	s SQM SQM	42000 4500	269 109	0	67 27	0	7	2 10	1 12	1	3	7 10	8	5 19	8 22	1	0	0	1 0	1	0	2	1
B98	0	Growth Triangle, Broadland Gate (GT10)	Broadland	Reasonably Foreseeable	C1	Residential	Beds	100	20	0	5	0	1	1	1	2	1	1	3	2	3	0	0	0	0	0	0	0	0
B99 B100		Growth Triangle, Broadland Gate (GT10) Growth Triangle, Broadland Gate (GT10)	Broadland Broadland	Near certain Reasonably Foreseeable	A1 C1,A3,A4,D	Retail Mixed Retail	SQM SQM	1200 2100	80 19	0	80 5	0	53	85 1	105	42 0	86 1	95 0	95 1	171	200	0	0	1 0	1 0	1	0	1	0
B101	628988-308874	Growth Triangle, Land East of Broadland Business Park (GT11)	Broadland	Reasonably Foreseeable	Primary School	Primary School	I SQM	20000		20000	0	0	0	0	0	0	0	0	0	0	0	0	0	0	0	0	0	0	0
B102 B103		GT12 North Sprowston and Old Catton North Rackheath	Broadland Broadland	Reasonably Foreseeable Reasonably Foreseeable	B1,B2,B8 B1.B2.B8	Mixed Busines Mixed Busines		16000 250000	256 4000	0	41 0	0	9	3	1 0	0	3	8	10 0	6	9	1 0	0	0	0	1 0	0	1	0
B104	LDO	Food Enterprise Park Honingham	Broadland	Near Certain	B2,B8	Mixed Busines	s SQM	153000	1055	0	348	0	18	12	3	3	13	25	21	25	28	9	3	2	5	5	2	14	8
B105 B106		Land east of the A140 and north of the NDR, Horsham St Faith Taverham, land at Fir Covert Road 5.6ha (TAV1) Supermarket, PFS,	Broadland Broadland	Near Certain Near Certain	B1,B2,B8 B1	Mixed Busines Business	s SQM SQM	350000 650	5600 56	0	896 56	0	194 23	56 3	22	35 2	67 5	173 19	229 25	123	195 20	18 0	9	4	11	11	4	29 n	20
B107	20171001	Taverham, land at Fir Covert Road 5.6ha (TAV1) Supermarket, PFS,	Broadland	Near Certain	A1	Retail	SQM	6295	360	0	360	0	238	383	472	190	385	429	428	768	901	1	2	3	3	2	1	4	4
B108 B109	20171001 20171001	Taverham, land at Fir Covert Road 5.6ha (TAV1) Supermarket, PFS, Taverham, land at Fir Covert Road 5.6ha (TAV1) Supermarket, PFS,	Broadland Broadland	Near Certain Near Certain	A5 A1	Food Retail	SQM SQM	1587 1715	91 114	0	91 114	0	0 76	15 122	21 150	0 60	10 122	2	0 136	26 244	24 286	0	0	0	0	0	0	0	0
		Taverham, land at Fir Covert Road 5.6ha (TAV1) Supermarket, PFS,	Broadland	Near Certain	A3,A4	Mixed Busines		1587	91	0	91		0														0		0
	20171001	Taverham, land at Fir Covert Road 5.6ha (TAV1) Supermarket, PFS, Food Hub Easton Phase 1	Broadland Broadland	Near Certain Near Certain	A1,A3,B1 R2 R8	Mixed Busines Mixed Busines		3252 1388.888889	126 10	0	126 0	0	35 0	54 0	66	23	52 0	58 0	58 0	105	124	0	0	0	0	0	0	0	1
		Food Hub Easton Phase 1 (Broadland 20161483) RESIDENTIAL DEVELOPMENT & RETAIL DEVELOPMENT YARMOU	Broadland Broadland	Near Certain Near Certain	B2,B8 C3	Residential		1388.888889 155	10	155	0	0	0	0	0	0	0	0	0	0	0	0	0	0	0	0	0	0	0
B114	632475-309505	(Broadland 20161483) RESIDENTIAL DEVELOPMENT & RETAIL DEVELOPMENT YARMOU	Broadland	Near Certain	B2	Industrial	SQM	63	1	0	0	0	0	0	0	0	0	0	0	0	0	0	0	0	0	0	0	0	0
	CC11	Anglia Square (7) Argyle Street (3) Aysham Road District Centre, 291-293 and land at Arminghall Clos	Norwich Norwich Norwich	Reasonably Foreseeable Reasonably Foreseeable	C3 C3	Residential Residential Residential	Dwellings	12	0 0	1200 12 100	0 0	0	0	0	0 0	0	0 0	0	0 0	0 0	0	0 0	0	0 0	0	0	0	0	0
C4	R22	Aylsham Road, 165-187 (3)	Norwich	Reasonably Foreseeable Reasonably Foreseeable	C3	Residential	Dwellings	20	0	20	0	0	0	0	0	0	0	0	0	0	0	0	0	0	0	0	0	0	0
	R23	Aylsham Road, 261-277 (3) Aylsham Road, Former Pupil Referral Unit (3)	Norwich Norwich	Reasonably Foreseeable Reasonably Foreseeable	C3	Residential Residential	Dwellings	11	0	50 11	0	0	0	0	0	0	0	0	0	0	0	0	0	0	0	0	0	0	0
C8 C9	CC17a15/01927/O (new full consent post April 2	Barn Road Car Park (3) Barrack Street - CC17a St James Place (1a) New outine pp Barrack Street, 126-128	Norwich Norwich	Near Certain Near Certain	C3 C3	Residential Residential Residential	Dwellings	302 220 15	0	302 220	0 0	302 220 0	37 27 0	32 0	99 72 0	108 78 0	42 31 0	44 32 0	144 105 0	85 62 0	144 105 0	1 0	1 0	1 0	1 0	1 0	0 0	2 0	1 0
C10 C11			14OI WICII	Reasonably Foreseeable					0	15	U 1							_	0	0	0	0	0	0	0	0	0	0	0
		Ber Street 147-153 (3) Ber Street, 10-14 (3)	Norwich Norwich	Reasonably Foreseeable More than Likely	C3	Residential Residential	Dwellings Dwellings	20 10	0	20 10	0	0 10	0	0	3	4	1	1	5	3	5	0	-				-	0	0
C12 C13	CC1 16/01266/F	Ber Street, 10-14 (3) Ber Street, 60-70 (3) Ber Street, 113-119 (Scotts Yard)	Norwich Norwich Norwich	Reasonably Foreseeable More than Likely Reasonably Foreseeable Near Certain	C3 C3 C3	Residential Residential Residential Residential	Dwellings Dwellings Dwellings Dwellings	20 10 20 5	0 0 0	20 10 20 5	0 0 0	0 10 0 5	1 0	1 0 1	3 0 2	0	1 0 1	1 0 1	5 0 2	0	0 2	0	0	0	0	0		0 0	0 0
C12 C13 C14 C15	CC1 16/01266/F 08/00671/F R14 (part06/00166/F	Ber Street, 10-14 (3) Ber Street, 60-70 (3) Ber Street, 113-119 (Scotts Yard) Bethel Street, 59, Labour Club site (1a) Bishop Bridge Road, 29-31 (Box and Barrell Site) (1a)	Norwich Norwich Norwich Norwich Norwich	Reasonably Foreseeable More than Likely Reasonably Foreseeable Near Certain Reasonably Foreseeable Reasonably Foreseeable	C3 C3 C3 C3 C3 C3	Residential Residential Residential Residential Residential Residential	Dwellings Dwellings Dwellings Dwellings Dwellings Dwellings	20 10 20 5 6 20	0 0 0 0 0	20 10 20 5 6 20	0 0 0 0 0	0 10 0	1 0 1 0 0	1	3 0 2 0 0	0	1 0 1 0	1 0 1 0	2 0 0	0 1 0 0		0 0 0	0 0 0		0 0 0	0 0	0 0 0	0 0 0 0	0
C12 C13 C14 C15 C16	CC1 16/01266/F 08/00671/F R14 (part06/00166/F R15	Ber Street, 10-14 (3) Ber Street, 60-70 (3) Ber Street, 13-119 (Scotts Yard) Berthet, 17-3-119 (Scotts Yard) Bethel Street, 59, Labour Club site (1a) Bishop Bridge Road, 29-31 (Box and Barrell Site) (1a) Bishop Bridge Road, Egyptian Road and Ketts Hill, land at (3)	Norwich Norwich Norwich Norwich Norwich	Reasonably Foreseeable More than Likely Reasonably Foreseeable Near Certain Reasonably Foreseeable Reasonably Foreseeable Reasonably Foreseeable	C3 C3 C3 C3 C3 C3 C3	Residential Residential Residential Residential Residential	Dwellings Dwellings Dwellings Dwellings Dwellings Dwellings Dwellings Dwellings	20 10 20 5 6 20 30	0 0 0 0	20 10 20 5 6 20 30	0 0 0 0	0 10 0 5 0	1 0 1 0	1 0 1 0	3 0 2 0	0	1 0 1 0	1 0 1 0	2	0 1 0	2	0 0 0	0	0	0	0			0 0
C12 C13 C14 C15 C16 C17 C18	CC1 16/01266/F 08/00671/F R14 (part)06/00166/F R15 R14 (part) 18/00081/DEM R42	Ber Street, 10-14 (3) Ber Street, 60-70 (3) Ber Street, 60-70 (3) Ber Street, 113-119 (Scotts Yard) Bethel Street, 59, Labour Club site (1a) Bishop Bridge Road, 29-31 (Box and Barrell Site) (1a) Bishop Bridge Road, Egyptian Road and Ketts Hill, land at (3) Bishop Bridge Road, Iand east of (1a and 3) exc! 29-31 Bishop Brid Bluebell Road, Bartram Mowers site (3, part 6b)	Norwich	Reasonably Foreseeable More than Likely Reasonably Foreseeable Near Certain Reasonably Foreseeable Reasonably Foreseeable Reasonably Foreseeable Reasonably Foreseeable More than Likely	C3 C	Residential	Dwellings	20 10 20 5 6 20 30 30 66	0 0 0 0 0 0 0	20 10 20 5 6 20 30 30 66	0 0 0 0 0 0 0	0 10 0 5 0 0 0 0	1 0 1 0 0 0 0 0	1 0 1 0 0 0 0	3 0 2 0 0 0 0	0 2 0 0 0 0	1 0 1 0 0 0 0	1 0 1 0 0 0 0	2 0 0 0 0 0 31	0 1 0 0 0 0 0	2 0 0 0 0 0 31	0 0 0 0 0 0	0 0 0 0 0	0 0 0 0 0	0 0 0 0 0	0 0 0 0 0	0 0 0 0	0 0 0 0 0 0	0 0 0 0 0 0
C12 C13 C14 C15 C16 C17 C18 C19	CCT 16/01266/F 008/00671/F R14 (part06/00166/F R15 R15 R15 R15 R14 (part) 18/00081/DEM R42 R37	Ber Street, 10-14 (3) Ber Street, 60-70 (3) Ber Street, 13-119 (Scotts Yard) Ber Street, 13-119 (Scotts Yard) Bethel Street, 59, Labour Club site (1a) Bishop Bridge Road, 29-31 (Box and Barrell Site) (1a) Bishop Bridge Road, Egyptian Road and Ketts Hill, land at (3) Bishop Bridge Road, End and Sale (1a) Bishop Bridge Road, Iand east of (1a and 3) excl 29-31 Bishop Brid Bluebell Road, Bartram Mowers site (3, part 6b) Bowthorpe Road, Norwish Community Hospital Site (3)	Norwich	Reasonably Foreseeable More than Likely Reasonably Foreseeable Near Certain Reasonably Foreseeable Reasonably Foreseeable Reasonably Foreseeable Reasonably Foreseeable Reasonably Foreseeable More than Likely Reasonably Foreseeable	C3 C	Residential	Dwellings	20 10 20 5 6 20 30 30 66 80	0 0 0 0 0 0 0 0	20 10 20 5 6 20 30 30 66 80	0 0 0 0 0 0 0 0 0	0 10 0 5 0 0 0 0 0 0 66	1 0 1 0 0 0 0 0	1 0 1 0 0 0 0 0	3 0 2 0 0 0 0 0 0	0 2 0 0 0 0 0 23	1 0 1 0 0 0 0 0	1 0 1 0 0 0 0 0	2 0 0 0 0 0 31 0	0 1 0 0 0 0 0 0	2 0 0 0 0 0 31 0	0 0 0 0 0 0	0 0 0 0 0 0	0 0 0 0 0 0	0 0 0 0 0 0	0 0 0 0 0	0 0 0 0	0 0 0 0 0	0 0 0 0 0 0 0 0
C12 C13 C14 C15 C16 C17 C18 C19 C20 C21	CC1 16/01266/F 08/00671/F R14 (part)06/00166/F R15 R14 (part) 18/00081/DEM R42 R37 R9 12/00875/O 18/01879/F	Ber Street, 10-14 (3) Ber Street, 60-70 (3) Ber Street, 60-70 (3) Ber Street, 113-119 (Scotts Yard) Bethel Street, 59, Labour Club site (1a) Bishop Bridge Road 29-31 (Box and Barrell Site) (1a) Bishop Bridge Road, Egyptian Road and Ketts Hill, land at (3) Bishop Bridge Road, Iand east of (1a and 3) excl 29-31 Bishop Brid Bluebell Road, Bartram Mowers site (3, part 6b) Bowthorpe Road, Morwich Community Hospital Site (3) Bracondale, Deal Ground (1a) excludes May Gurney/Carrow Yacht Bullard Road - Catton Housing Offices	Norwich	Reasonably Foreseeable More than Likely Reasonably Foreseeable Near Certain Reasonably Foreseeable Reasonably Foreseeable Reasonably Foreseeable Reasonably Foreseeable Reasonably Foreseeable Reasonably Foreseeable More than Likely Reasonably Foreseeable Reasonably Foreseeable Reasonably Foreseeable	C3 C	Residential Residential Residential Residential Residential Residential Residential Residential Residential Residential Residential Residential	Dwellings	20 10 20 5 6 20 30 30 66 80 550 6	0 0 0 0 0 0 0 0 0 0	20 10 20 5 6 20 30 30 66 80 550 6	0 0 0 0 0 0 0 0 0 0	0 10 0 5 0 0 0 0 0 0 66 0	1 0 1 0 0 0 0 0 0 8 0	1 0 1 0 0 0 0	3 0 2 0 0 0 0 0 22 0	0 2 0 0 0 0	1 0 1 0 0 0 0 0 0 9 0	1 0 1 0 0 0 0 0 10 0	2 0 0 0 0 0 31	0 1 0 0 0 0 0	2 0 0 0 0 0 31	0 0 0 0 0 0 0 0 0	0 0 0 0 0 0 0	0 0 0 0 0	0 0 0 0 0	0 0 0 0 0	0 0 0 0 0	0 0 0 0 0 0	0 0 0 0 0 0
C12 C13 C14 C15 C16 C17 C18 C19 C20 C21 C22	CCT 16/01266/F 008/00671/F R14 (part06/00166/F R15 (part06/00166/F R15 R15 R14 (part) 18/00081/DEM R42 R37 R9 12/00875/O 18/01879/F GMP3053	Ber Street, 10-14 (3) Ber Street, 60-70 (3) Ber Street, 13-119 (Scotts Yard) Bethel Street, 13-119 (Scotts Yard) Bethel Street, 59, Labour Club site (1a) Bishop Bridge Road, 29-31 (Box and Barrell Site) (1a) Bishop Bridge Road, Egyptian Road and Ketts Hill, land at (3) Bishop Bridge Road, Eland east of (1a and 3) excl 29-31 Bishop Brid Bishop Bridge Road, land east of (1a and 3) excl 29-31 Bishop Brid Bishop Bridge Road, Iand east of (1a and 3) excl 29-31 Bishop Brid Bishop Bridge Road, Index site (3, part 6b) Bowthorpe Road, Norwich Community Hospital Site (3) Bracondale, Deal Ground (1a) excludes May Gurney/Carrow Yacht Bullard Road - Catton Housing Offices Carrow Works	Norwich	Reasonably Foreseeable More than Likely Reasonably Foreseeable Near Certain Reasonably Foreseeable Reasonably Foreseeable Reasonably Foreseeable Reasonably Foreseeable Reasonably Foreseeable More than Likely Reasonably Foreseeable Reasonably Foreseeable Reasonably Foreseeable Reasonably Foreseeable Reasonably Foreseeable	C3 C	Residential	Dwellings	20 10 20 5 6 20 30 30 66 80 550 6	0 0 0 0 0 0 0 0 0 0 0	20 10 20 5 6 20 30 30 66 80 550 6	0 0 0 0 0 0 0 0 0 0 0 0	0 10 0 5 0 0 0 0 0 66 0	1 0 1 0 0 0 0 0 0	1 0 0 1 0 0 0 0 0 0 0 0 0 0 0 0 0 0 0 0	3 0 2 0 0 0 0 0 22 0 0 22 0	0 2 0 0 0 0 0 23 0 0 2 0	1 0 1 0 0 0 0 0 0 0 0 0 0	1 0 1 0 0 0 0 0 10 0 0	2 0 0 0 0 31 0 0 3 0	0 0 0 0 0 0 0 19 0 0 2	2 0 0 0 0 31 0 0 3 3 0	0 0 0 0 0 0 0 0 0	0 0 0 0 0 0 0 0	0 0 0 0 0 0 0 0	0 0 0 0 0 0 0 0	0 0 0 0 0 0 0 0	0 0 0 0 0 0 0	0 0 0 0 0 0 0	0 0 0 0 0 0 0 0 0 0 0
C12 C13 C14 C15 C16 C17 C18 C19 C20 C21 C22 C23	CCT 16/01266/F 08/00671/F R14 (part06/00166/F R15 R14 (part) 18/00081/DEM R42 R37 R9 12/00875/O 18/01879/F GNLP3053 18/00830/PDD 17/01482/F	Ber Street, 10-14 (3) Ber Street, 60-70 (3) Ber Street, 60-70 (3) Ber Street, 113-119 (Scotts Yard) Bethel Street, 59, Labour Club site (1a) Bishop Bridge Road 29-31 (Box and Barrell Site) (1a) Bishop Bridge Road, Egyptian Road and Ketts Hill, land at (3) Bishop Bridge Road, Iand east of (1a and 3) excl 29-31 Bishop Brid Bluebell Road, Bartram Mowers site (3, part 6b) Bowthorpe Road, Morwich Community Hospital Site (3) Bracondale, Deal Ground (1a) excludes May Gurney/Carrow Yacht Bullard Road - Catton Housing Offices	Norwich	Reasonably Foreseeable More than Likely Reasonably Foreseeable Near Certain Reasonably Foreseeable Reasonably Foreseeable Reasonably Foreseeable Reasonably Foreseeable Reasonably Foreseeable Reasonably Foreseeable More than Likely Reasonably Foreseeable Reasonably Foreseeable Reasonably Foreseeable	C3 C	Residential Residential Residential Residential Residential Residential Residential Residential Residential Residential Residential Residential	Dwellings	20 10 20 5 6 20 30 30 66 80 550 6	0 0 0 0 0 0 0 0 0 0	20 10 20 5 6 20 30 30 66 80 550 6	0 0 0 0 0 0 0 0 0 0	0 10 0 5 0 0 0 0 0 0 66 0	1 0 1 0 0 0 0 0 0 8 0	1 0 1 0 0 0 0 0 0 0 0 0 0 0 0 0 0 0 0 0	3 0 2 0 0 0 0 0 22 0	0 2 0 0 0 0 0 23 0	1 0 1 0 0 0 0 0 0 9 0	1 0 1 0 0 0 0 0 10 0	2 0 0 0 0 0 31 0	0 1 0 0 0 0 0 0 19	2 0 0 0 0 0 31 0	0 0 0 0 0 0 0 0	0 0 0 0 0 0 0	0 0 0 0 0 0	0 0 0 0 0 0 0	0 0 0 0 0 0 0	0 0 0 0 0	0 0 0 0 0 0	0 0 0 0 0 0 0 0 0 0
C12 C13 C14 C15 C16 C17 C18 C19 C20 C21 C22 C23 C24 C25	CCT 16/01266/F 008/00671/F R14 (part06/00166/F R15 R14 (part) 18/00081/DEM R42 R37 R9 12/00875/O 18/01879/F GNLP3053 18/00830/PDD 17/01482/F 13/01686/F18/01749/F 622813-308517	Ber Street, 10-14 (3) Ber Street, 60-70 (3) Ber Street, 60-70 (3) Ber Street, 13-119 (Scotts Yard) Bethel Street, 59, Labour Club site (1a) Bishop Bridge Road, 29-31 (Box and Barrell Site) (1a) Bishop Bridge Road, Egyptian Road and Ketts Hill, land at (3) Bishop Bridge Road, End sand a side of (1a and 3) excl 29-31 Bishop Brid Bishop Bridge Road, Iand east of (1a and 3) excl 29-31 Bishop Brid Bishop Bridge Road, Iand east of (1a and 3) excl 29-31 Bishop Brid Bishop Bridge Road, Iand east of (1a and 3) excl 29-31 Bishop Brid Bishop Bridge Road, Iand east of (1a and 3) excl 29-31 Bishop Brid Bishop Bridge Road, Iand sow of (3) excl 29-31 Bishop Brid Bishop Bridge Road, Iand east of (1a) Bishop Bridge Road, Iand east of (1a) Bishop Bridge Road, Iand east of (1a) Bishop Bridge Road, 19-31 Bishop Brid e Road, 19-31 Bishop Brid Bishop Bridge Road, 19-31 Bishop Bridge Road,	Norwich	Reasonably Foreseeable More than Likely Reasonably Foreseeable Near Certain Reasonably Foreseeable Reasonably Foreseeable Reasonably Foreseeable Reasonably Foreseeable Reasonably Foreseeable Reasonably Foreseeable More than Likely Reasonably Foreseeable Reasonably Foreseeable Reasonably Foreseeable Reasonably Foreseeable Near Certain Hypothetical Near Certain Reasonably Foreseeable	C3 C	Residential	Dwellings	20 10 20 5 6 20 30 30 66 80 550 6 1200 61 9	0 0 0 0 0 0 0 0 0 0 0 0 0	20 10 20 5 6 20 30 30 66 80 550 6 1200 61 9	0 0 0 0 0 0 0 0 0 0 0 0 0 0 0 0 0 0 0	0 10 0 5 0 0 0 0 0 66 0 0 66 0	1 0 1 0 0 0 0 0 0 8 0	1 0 0 1 0 0 0 0 0 0 0 0 0 0 0 0 0 0 0 0	3 0 2 0 0 0 0 0 22 0 0 22 0 0	0 2 0 0 0 0 23 0 0 2 2 0	1 0 1 0 0 0 0 0 0 0 0 0 0 0 0 0 0 0 0 0	1 0 1 0 0 0 0 0 10 0 0	2 0 0 0 0 31 0 0 3 0 29 4	0 1 0 0 0 0 0 19 0 0 2 0 17 3	2 0 0 0 0 31 0 0 3 0 29 4	0 0 0 0 0 0 0 0 0 0 0 0 0 0 0	0 0 0 0 0 0 0 0 0 0 0	0 0 0 0 0 0 0 0 0	0 0 0 0 0 0 0 0 0 0 0	0 0 0 0 0 0 0 0 0 0	0 0 0 0 0 0 0 0 0 0	0 0 0 0 0 0 0	0 0 0 0 0 0 0 0 0 0 0 0 0 0 0 0 0 0 0
C12 C13 C14 C15 C16 C17 C18 C19 C20 C21 C22 C23 C24 C25	CCT 16/01266/F 08/00671/F R14 (part)06/00166/F R15 R14 (part)18/00081/DEM R42 R37 R9 12/00875/O 18/01879/F GNLP3053 18/00830/PDD 17/01482/F 13/01866/F18/01749/F 622813-308517 16/01951/F	Ber Street, 10-14 (3) Ber Street, 0-70 (3) Ber Street, 13-119 (Scotts Yard) Bethel Street, 59, Labour Club site (1a) Bishop Bridge Road, 29-31 (Box and Barrell Site) (1a) Bishop Bridge Road, 29-31 (Box and Barrell Site) (1a) Bishop Bridge Road, Egyptian Road and Ketts Hill, land at (3) Bishop Bridge Road, Iand east of (1a and 3) excl 29-31 Bishop Brid Bluebell Road, Bartram Mowers site (3, part of 6b) Bowthorpe Road, Norwich Community Hospital Site (3) Bracondale, Deal Ground (1a) excludes May Gurney/Carrow Yacht Bullard Road - Catton Housing Offices Carrow Works Cattle Market Street, 23, St Peters House (5) Cattle Market Street, 23, St Peters House (5)	Norwich	Reasonably Foreseeable More than Likely Reasonably Foreseeable Near Certain Reasonably Foreseeable More than Likely Reasonably Foreseeable Reasonably Foreseeable Reasonably Foreseeable Reasonably Foreseeable Near Certain Hypothetical Near Certain	C3 C	Residential	Dwellings	20 10 20 5 6 20 30 30 66 80 550 6 1200 61 9	0 0 0 0 0 0 0 0 0 0 0 0	20 10 20 5 6 20 30 30 66 80 550 6 1200 61	0 0 0 0 0 0 0 0 0 0 0 0 0 0 0 0 0 0 0	0 10 0 5 0 0 0 0 0 66 0 0 66	1 0 1 0 0 0 0 0 8 0 0 0 1 1 0 0 7	1 0 1 0 0 0 0 0 0 0 0 0 0 0 0 0 0 0 0 0	3 0 2 0 0 0 0 0 22 0 0 2 2 0 0 2 2 0	0 2 0 0 0 0 23 0 0 2 2 0	1 0 1 0 0 0 0 0 0 0 0 0 0 0 0 0 0 0 0 0	1 0 1 0 0 0 0 0 0 0 0 0 0 0 0 0 0 0 0 0	2 0 0 0 0 31 0 0 3 3 0 29	0 1 0 0 0 0 0 0 19 0 0 0 2 0	2 0 0 0 0 31 0 0 3 3 0 29	0 0 0 0 0 0 0 0 0 0 0	0 0 0 0 0 0 0 0 0 0	0 0 0 0 0 0 0 0 0	0 0 0 0 0 0 0 0 0 0	0 0 0 0 0 0 0 0 0 0	0 0 0 0 0 0 0 0	0 0 0 0 0 0 0	0 0 0 0 0 0 0 0 0 0 0 0 0
C12 C13 C14 C15 C16 C17 C18 C19 C20 C21 C22 C23 C23 C24 C25 C26 C27 C28	CCT 16/01266/F 08/00671/F R14 (part)6/00166/F R15 R14 (part) 18/00081/DEM R42 R37 R9 12/00875/O 18/01879/F GNIP3053 18/00830/PDD 17/01482/F 13/01686/F18/01749/F 622813-308517 16/01951/F R7 18/01079/F	Ber Street, 10-14 (3) Ber Street, 60-70 (3) Ber Street, 60-70 (3) Ber Street, 13-119 (Scotts Yard) Bethel Street, 59, Labour Club site (1a) Bishop Bridge Road, 29-31 (Box and Barrell Site) (1a) Bishop Bridge Road, Egyptian Road and Ketts Hill, land at (3) Bishop Bridge Road, Egyptian Road and Ketts Hill, land at (3) Bishop Bridge Road, Iand east of (1a and 3) excl 29-31 Bishop Brid Bishop Bridge Road, Iand east of (1a and 3) excl 29-31 Bishop Brid Bishop Bridge Road, Iand east of (1a and 3) excl 29-31 Bishop Brid Bishop Bridge Road, Iand east of (1a and 3) excl 29-31 Bishop Brid Bishop Bridge Road, Iand east of (1a) excl 59. Bishop Bridge Road, Iand east of (1a) excl 59. Bishop Bridge Road, Iand east of (1a) Bishop Bridge Road, Iand Bridge Road	Norwich	Reasonably Foreseeable More than Likely Measonably Foreseeable Near Certain Reasonably Foreseeable Reasonably Foreseeable Reasonably Foreseeable Reasonably Foreseeable Reasonably Foreseeable Reasonably Foreseeable More than Likely Reasonably Foreseeable Near Certain Near Certain Near Certain Reasonably Foreseeable Near Certain Reasonably Foreseeable Near Certain Reasonably Foreseeable Near Certain Reasonably Foreseeable Near Certain	C3 C	Residential	Dwellings	20 10 20 5 6 20 30 30 30 66 66 1200 61 9 20 8	0 0 0 0 0 0 0 0 0 0 0 0 0 0 0 0 0 0 0	20 10 20 5 6 20 30 30 66 80 550 6 1200 61 9 20 8	0 0 0 0 0 0 0 0 0 0 0 0 0 0 0 0 0 0 0	0 10 0 5 0 0 0 0 0 0 66 0 0 0 66 0 0 0 8 6 0 0 0 0	1 0 0 1 1 0 0 0 0 0 0 0 0 0 0 0 0 0 0 0	1 0 0 0 0 0 0 0 0 0 0 0 0 0 0 0 0 0 0 0	3 0 2 0 0 0 0 0 0 22 0 0 0 2 2 0 0 0 2 2 0	0 2 0 0 0 0 23 0 0 2 2 0	1 0 1 0 0 0 0 0 0 0 0 0 0 0 0 0 0 0 0 0	1 0 1 0 0 0 0 0 0 10 0 0 0 10 0 0 0 10 0 0 10 0 10 0 10 0 10 0 10 1	2 0 0 0 0 31 0 0 3 0 29 4 0 4 0	0 0 1 0 0 0 0 0 0 0 0 0 0 0 0 0 0 0 0 0	2 0 0 0 0 31 0 0 3 3 0 29 4 0 4 0	0 0 0 0 0 0 0 0 0 0 0 0 0 0 0 0 0 0 0	0 0 0 0 0 0 0 0 0 0 0 0 0 0 0 0 0 0 0	0 0 0 0 0 0 0 0 0 0 0 0 0	0 0 0 0 0 0 0 0 0 0 0 0 0 0 0 0 0 0 0	0 0 0 0 0 0 0 0 0 0 0 0 0 0	0 0 0 0 0 0 0 0 0 0 0 0 0	0 0 0 0 0 0 0	0 0 0 0 0 0 0 0 0 0 0 0 0 0 0 0 0 0 0
C12 C13 C14 C15 C16 C17 C18 C19 C20 C21 C21 C22 C23 C24 C25 C26 C27 C28 C29	CCT 16/01266/F 08/00671/F R14 (part)6/00166/F R15 R14 (part) 18/00081/DEM R42 R37 R9 12/00875/O 18/01879/F GNLP3053 18/00830/PDD 17/01482/F 13/01686/F18/01749/F 622813-308517 16/01951/F R7 R7 R7 R8/016/01951/F	Ber Street, 10-14 (3) Ber Street, 60-70 (3) Ber Street, 60-70 (3) Ber Street, 113-119 (Scotts Yard) Bethel Street, 59, Labour Club site (1a) Bishop Bridge Road, 29-31 (Box and Barrell Site) (1a) Bishop Bridge Road, Egyptlan Road and Ketts Hill, land at (3) Bishop Bridge Road, Iand east of (1a and 3) excl 29-31 Bishop Brid Bluebell Road, Bartram Mowers site (3, part 6b) Bowthorpe Road, Norwich Community Hospital Site (3) Bracondale, Deal Ground (1a) excludes May Gurney/Carrow Yacht Bullard Road - Catton Housing Offices Carrow Works Cattle Market Street, 23, St Peters House (5) Cattle Market Street, 24 (permission) City Hall, land to the rear (3) Church Lane, 2 and Eaton Street, 18 City Road, 24, John Youngs Ltd (3) The Close, Ferry Lane Garages Colegate, 51 (The Guild Yard) (5)	Norwich	Reasonably Foreseeable More than Likely Reasonably Foreseeable Near Certain Reasonably Foreseeable Reasonably Foreseeable Reasonably Foreseeable Reasonably Foreseeable Reasonably Foreseeable Reasonably Foreseeable More than Likely Reasonably Foreseeable Near Certain Hypothetical Near Certain Reasonably Foreseeable Near Certain	C3 C	Residential	Dwellings	20 10 20 5 6 20 30 66 80 6 1200 66 1200 8 45 7	0 0 0 0 0 0 0 0 0 0 0 0 0 0 0 0 0 0 0	20 10 20 5 6 20 30 30 30 66 80 550 6 1200 6 1200 8 9 2 2 8 8 8 7 7 7 8 8 8 8 8 8 8 8 8 8 8 8	0 0 0 0 0 0 0 0 0 0 0 0 0 0 0 0 0 0 0	0 10 0 5 0 0 0 0 0 0 0 66 0 0 66 0 0 8	1 0 1 0 0 0 0 0 0 0 0 0 0 0 0 0 0 0 0 0	1 0 1 0 0 0 0 0 0 0 0 0 0 0 0 0 0 0 0 0	3 0 2 0 0 0 0 0 0 22 0 0 2 0 0 2 0 0 0 0	0 2 0 0 0 0 23 0 0 2 2 0	1 0 1 0 0 0 0 0 0 0 0 0 0 0 0 0 0 0 0 0	1 0 1 0 0 0 0 0 0 0 0 0 0 0 0 0 0 0 0 0	2 0 0 0 0 31 0 0 3 3 0 29 4 0	0 1 0 0 0 0 0 0 0 0 19 0 0 0 2 0 0 0 0 0 0 0 0 0 0 0 0 0 0 0	2 0 0 0 0 31 0 0 3 3 0 0 29 4	0 0 0 0 0 0 0 0 0 0 0 0 0 0 0 0 0 0 0	0 0 0 0 0 0 0 0 0 0 0 0 0 0 0 0 0 0 0	0 0 0 0 0 0 0 0 0 0 0 0 0	0 0 0 0 0 0 0 0 0 0 0 0 0 0 0 0 0 0 0	0 0 0 0 0 0 0 0 0 0 0 0 0 0 0 0 0 0 0	0 0 0 0 0 0 0 0 0 0	0 0 0 0 0 0 0	0 0 0 0 0 0 0 0 0 0 0 0 0 0 0 0 0 0 0
C12 C13 C14 C15 C16 C17 C18 C19 C20 C21 C22 C23 C24 C25 C26 C27 C28 C29 C30 C31	CCT 16/01266/F 08/00671/F R14 (part)6/00166/F R15 R14 (part) 18/00081/DEM R42 R37 R9 12/00875/O 18/01879/F GNIP3053 18/00830/PDD 17/01482/F 13/01686/F18/01749/F 622813-308517 16/01951/F R7 18/01079/F 15/01713/PDD 18/00917/O R10	Ber Street, 10-14 (3) Ber Street, 60-70 (3) Ber Street, 60-70 (3) Ber Street, 13-119 (Scotts Yard) Bethel Street, 59, Labour Club site (1a) Bishop Bridge Road, 29-31 (Box and Barrell Site) (1a) Bishop Bridge Road, Egyptian Road and Ketts Hill, land at (3) Bishop Bridge Road, End sand Road and Ketts Hill, land at (3) Bishop Bridge Road, Iand east of (1a and 3) excl 29-31 Bishop Brid Bluebell Road, Bartram Mowers site (3, part 6b) Bowthorpe Road, Norwish Community Hospital Site (3) Bracondale, Deal Ground (1a) excludes May Gurney/Carrow Yacht Bullard Road - Catton Housing Offices Carrow Works Cattle Market Street, 23, St Peters House (5) Cattle Market Street, 24 (permission) City Hall, land to the rear (3) Church Lane, 2 and Eaton Street, 18 City Road, 24, John Youngs Ltd (3) The Close, Ferry Lane Garages Colegate, 51 (The Guild Yard) (5) Constitution Hill, Constitution Motors Cremorne Lane, Utilities Site parts within Norwich (3)	Norwich	Reasonably Foreseeable More than Likely Reasonably Foreseeable Near Certain Reasonably Foreseeable Reasonably Foreseeable Reasonably Foreseeable Reasonably Foreseeable Reasonably Foreseeable Reasonably Foreseeable More than Likely Reasonably Foreseeable Near Certain Hypothetical Near Certain Near Certain Reasonably Foreseeable Rear Certain Near Certain Near Certain	C3 C	Residential	Dwellings	20 10 20 5 6 6 20 30 66 80 6 1200 61 9 20 8 45 7 7 37 12	0 0 0 0 0 0 0 0 0 0 0 0 0 0 0 0 0 0 0	20 10 20 5 6 6 20 30 66 80 550 6 1200 61 9 20 8 45 7 7 37	0 0 0 0 0 0 0 0 0 0 0 0 0 0 0 0 0 0 0	0 10 0 5 0 0 0 0 0 0 0 66 0 0 66 0 0 61 9 0 0 0 0 0 0 0 0 0 0 0 0 0 0 0 0 0 0	1 0 0 1 0 0 1 1 0 0 1 1 0 0 1 1 0 0 1 0 0 1 1 0 0 1 0 0 1 0 0 1 0 0 1 0 0 1 0 0 0 1 0 0 0 1 0	1 0 0 0 0 0 0 0 0 0 0 0 0 0 0 0 0 0 0 0	3 0 2 0 0 0 0 0 2 2 0 0 2 0 2 0 3 0 0 2 2 0 0 0 0	0 2 0 0 0 0 0 23 0 0 2 0 0 2 2 3 0 0 2 2 3 0 0 2 0 0 0 0	1 0 1 0 0 0 0 0 0 0 0 0 0 0 0 0 0 0 0 0	1 0 0 0 0 0 0 0 0 10 0 0 0 10 0 0 10 0 0 10 0 10 0 10 1	2 0 0 0 0 0 31 0 0 3 0 29 4 0 0 3 0 0 0 0 0 3 0 0 0 0 0 0 0 0 0 0	0 1 1 0 0 0 0 0 0 0 0 0 0 0 0 0 0 0 0 0	2 0 0 0 0 0 0 31 0 0 3 3 0 0 29 4 0 0 4 0 0 0 0 3 0 0 0 0 0 0 0 0 0 0 0	0 0 0 0 0 0 0 0 0 0 0 0 0 0 0 0 0 0 0	0 0 0 0 0 0 0 0 0 0 0 0 0 0 0 0 0 0 0	0 0 0 0 0 0 0 0 0 0 0 0 0 0 0 0 0 0 0	0 0 0 0 0 0 0 0 0 0 0 0 0 0 0 0 0 0 0	0 0 0 0 0 0 0 0 0 0 0 0 0 0 0 0 0 0 0	0 0 0 0 0 0 0 0 0 0 0 0 0 0 0 0 0 0 0	0 0 0 0 0 0 0	0 0 0 0 0 0 0 0 0 0 0 0 0 0 0 0 0 0 0
C12 C13 C14 C15 C16 C17 C18 C19 C20 C21 C22 C23 C24 C25 C26 C27 C28 C30 C31 C31 C32 C32	CCT 16/01266/F 08/00671/F R14 (part)06/00166/F R15 R14 (part)06/00166/F R15 R14 (part) 18/00081/DEM R42 R37 R9 12/00875/O 18/01879/F GNLP3053 18/00830/PDD 17/01482/F 13/01686/F18/01749/F 622813-308517 16/01951/F R7 R7 R8/015/01713/PDD 18/00917/O R10 R34	Ber Street, 10-14 (3) Ber Street, 00-70 (3) Ber Street, 13-119 (Scotts Yard) Bethel Street, 59, Labour Club site (1a) Bishop Bridge Road, 29-31 (Box and Barrell Site) (1a) Bishop Bridge Road, 29-31 (Box and Barrell Site) (1a) Bishop Bridge Road, 29-31 (Box and Barrell Site) (1a) Bishop Bridge Road, Iand east of (1a and 3) excl 29-31 Bishop Brid Bluebell Road, Bartram Mowers site (3, part 6b) Bowthorpe Road, Norwich Community Hospital Site (3) Bracondale, Deal Ground (1a) excludes May Gurney/Carrow Yacht Bullard Road - Catton Housing Offices Carrow Works Cattle Market Street, 23, St Peters House (5) Cattle Market Street, 23, St Peters House (5) Cattle Market Street, 24 (permission) City Hall, land to the rear (3) Church Lane, 2 and Eaton Street, 18 City Road, 24, John Youngs Ltd (3) The Close, Ferry Lane Garages Colegate, 51 (The Guild Yard) (5) Constitution Hill, Constitution Motors Cremorne Lane, Utilities Site parts within Norwich (3) Dereham Road, Iand & buildings adjacent to & including 349A & 3	Norwich	Reasonably Foresseable More than Likely Reasonably Foreseable Near Certain Reasonably Foreseeable Near Certain Hypothetical Near Certain Reasonably Foreseeable Near Certain Reasonably Foreseeable Near Certain Reasonably Foreseeable Near Certain Reasonably Foreseeable Reasonably Foreseeable Reasonably Foreseeable Reasonably Foreseeable	C3 C	Residential	Dwellings	20 10 20 5 6 20 30 30 66 80 550 6 6 1200 6 1 9 2 0 8 4 5 7 7 7 12 12 12 12 12 12 12 12 12 12 12 12 12	0 0 0 0 0 0 0 0 0 0 0 0 0 0 0 0 0 0 0	20 10 20 5 6 20 30 30 30 66 80 550 6 1200 6 1200 8 45 7 7 12 10 10 10 10 10 10 10 10 10 10 10 10 10	0 0 0 0 0 0 0 0 0 0 0 0 0 0 0 0 0 0 0	0 10 0 5 0 0 0 0 0 0 0 66 0 0 66 0 0 0 8 6 6 9 0 0 0 0 0 0 0 0 0 0 0 0 0 0 0 0 0	1 0 0 0 0 0 0 0 0 0 0 0 0 0 0 0 0 0 0 0	1 0 0 0 0 0 0 0 0 0 0 0 0 0 0 0 0 0 0 0	3 0 2 0 0 0 0 0 2 2 0 0 0 2 2 0 0 0 3 0 0 2 2 0 0 0 0	0 2 0 0 0 0 0 23 0 0 2 0 0 2 2 3 0 0 2 2 3 0 0 2 0 0 0 0	1 0 1 0 0 0 0 0 0 0 0 0 0 0 0 0 0 0 0 0	1 0 1 0 0 0 0 0 0 0 0 0 0 0 0 0 0 0 0 0	2 0 0 0 0 0 31 0 0 3 0 29 4 0 0 3 0	0 1 0 0 0 0 0 0 0 19 0 0 0 2 2 0 17 3 0 0 2 0 0 0 0 0 0 0 0 0 0 0 0 0 0 0 0	2 0 0 0 0 0 31 0 0 3 0 29 4 0 4 0 3 0	0 0 0 0 0 0 0 0 0 0 0 0 0 0 0 0 0 0 0	0 0 0 0 0 0 0 0 0 0 0 0 0 0 0 0 0 0 0	0 0 0 0 0 0 0 0 0 0 0 0 0 0 0 0 0 0 0	0 0 0 0 0 0 0 0 0 0 0 0 0 0 0 0 0 0 0	0 0 0 0 0 0 0 0 0 0 0 0 0 0 0 0 0 0 0	0 0 0 0 0 0 0 0 0 0 0 0 0 0 0 0 0 0 0	0 0 0 0 0 0 0	0 0 0 0 0 0 0 0 0 0 0 0 0 0 0 0 0 0 0
C12 C13 C14 C15 C16 C17 C18 C19 C20 C21 C22 C23 C24 C25 C26 C27 C28 C29 C30 C31 C32 C32 C33 C34	CCT 16/01266/F 08/00671/F R14 (part)6/00166/F R15 R14 (part) 18/00081/DEM R42 R37 R9 12/00875/O 18/01879/F GNLP3053 18/00830/PDD 17/01482/F 13/01686/F18/01749/F 622813-308817 16/01951/F R7 R7 R87 R912/0097/O 18/00171/O	Ber Street, 10-14 (3) Ber Street, 60-70 (3) Ber Street, 60-70 (3) Ber Street, 113-119 (Scotts Yard) Bethel Street, 59, Labour Club site (1a) Bishop Bridge Road, 29-31 (Box and Barrell Site) (1a) Bishop Bridge Road, Egyptian Road and Ketts Hill, land at (3) Bishop Bridge Road, Egyptian Road and Ketts Hill, land at (3) Bishop Bridge Road, Iand east of (1a and 3) ext 29-31 Bishop Brid Bluebell Road, Bartram Mowers site (3, part 6b) Bowthorpe Road, Norwich Community Hospital Site (3) Bracondale, Deal Ground (1a) excludes May Gurney/Carrow Yacht Bullard Road - Catton Housing Offices Carrow Works Cattle Market Street, 23, St Peters House (5) Cattle Market Street, 24 (permission) City Hall, land to the rear (3) Church Lane, 2 and Eaton Street, 18 City Road, 24, John Youngs Ltd (3) The Close, Ferry Lane Garages Colegate, 51 (The Guild Yard) (5) Constitution Hill, Constitution Motors Cremorne Lane, Utilities Site parts within Norwich (3) Dereham Road, Iand & buildings adjacent to & Including 349A & 3 Dereham Road, Van Dal Shoes and car park (3)	Norwich	Reasonably Foreseeable More than Likely Reasonably Foreseeable Near Certain Reasonably Foreseeable Reasonably Foreseeable Reasonably Foreseeable Reasonably Foreseeable Reasonably Foreseeable Reasonably Foreseeable More than Likely Reasonably Foreseeable Reasonably Foreseeable Near Certain Hypothetical Near Certain Near Certain Reasonably Foreseeable Reasonably Foreseeable Near Certain Reasonably Foreseeable Near Certain Reasonably Foreseeable	C3 C	Residential	Dwellings	20 10 20 5 6 20 30 66 80 6 1200 6 6 1200 8 45 7 7 12 100 24 11 25	0 0 0 0 0 0 0 0 0 0 0 0 0 0 0 0 0 0 0	20 10 20 5 6 6 20 30 66 80 550 6 1200 8 45 7 3 3 3 45 7 100 2 2 2 2 2 3 3 4 4 1 1 1 1 1 1 1 1 1 1 1 1 1 1 1 1	0 0 0 0 0 0 0 0 0 0 0 0 0 0 0 0 0 0 0	0 10 0 5 0 0 0 0 0 0 0 66 0 0 0 66 0 0 0 0	1 0 0 1 0 0 0 0 0 1 1 0 0 0 1 1 0 0 0 0	1 0 0 0 0 0 0 0 0 0 0 0 0 0 0 0 0 0 0 0	3 0 2 0 0 0 0 0 22 0 0 2 2 0 0 2 2 0 0 2 2 0	0 2 0 0 0 0 2 3 0 0 2 2 0 0 2 2 3 0 0 0 2 2 0 0 0 0	1 0 1 0 0 0 0 0 0 0 0 0 0 0 0 0 0 0 0 0	1 0 0 0 0 0 0 0 0 0 0 0 0 0 0 0 0 0 0 0	2 0 0 0 0 0 0 31 0 0 0 3 3 0 0 4 0 0 4 0 0 0 3 0 0 0 0 0	0 0 1 0 0 0 0 0 19 0 0 0 2 2 0 0 17 3 0 0 2 0 0 0 0 0 0 0 0 0 0 0 0 0 0 0 0	2 0 0 0 0 0 31 0 0 29 4 0 4 0 0 3 0 0 0 0 0 0 0 0 0 0 0 0 0 0	0 0 0 0 0 0 0 0 0 0 0 0 0 0 0 0 0 0 0							
C12 C13 C14 C15 C16 C17 C18 C19 C20 C21 C22 C23 C24 C25 C26 C27 C28 C29 C30 C31 C32 C33 C34 C35 C35 C35 C35	CCT 16/01266/F 008/00671/F R14 (part06/00166/F R14 (part) 18/00081/DEM R42 R37 R9 12/00875/O 18/00830/PDD 17/01482/F 13/01686/F18/01749/F 622813-308517 16/01951/F R7 18/01079/F 18/0017/O R10 R34 R33 R37 R34 R33 R17	Ber Street, 10-14 (3) Ber Street, 60-70 (3) Ber Street, 13-119 (Scotts Yard) Bethel Street, 59, Labour Club site (1a) Bishop Bridge Road, 29-31 (Box and Barrell Site) (1a) Bishop Bridge Road, 29-31 (Box and Barrell Site) (1a) Bishop Bridge Road, Egyptian Road and Ketts Hill, land at (3) Bishop Bridge Road, Iand east of (1a and 3) excl 29-31 Bishop Brid Bluebell Road, Bartram Mowers site (3, part 6b) Bowthorpe Road, Norwich Community Hospital Site (3) Bracondale, Deal Ground (1a) excludes May Gurney/Carrow Yacht Bullard Road - Catton Housing Offices Carrow Works Cattle Market Street, 23, St Peters House (5) Cattle Market Street, 24 (permission) City Hall, land to the rear (3) Church Lane, 2 and Eaton Street, 18 City Road, 24, John Youngs Ltd (3) The Close, Ferry Lane Garages Colegate, 51 (The Guild Yard) (5) Constitution Hill, Constitution Motors Cremorne Lane, Utilities Site parts within Norwich (3) Dereham Road, Iand & bulleties Independent of the Control of Dereham Road, Independent of Leicester PH, 238a (3) Dibden Road, 81-93 (3)	Norwich	Reasonably Foresseable More than Likely Reasonably Foreseeable Near Certain Reasonably Foreseeable Near Certain Near Certain Reasonably Foreseeable Near Certain Reasonably Foreseeable Near Certain Reasonably Foreseeable	C3 C	Residential	Dwellings	20 10 20 5 6 20 30 30 66 80 550 6 1200 9 20 8 45 7 7 12 10 20 8 45 7 20 20 20 20 20 20 20 20 20 20 20 20 20	0 0 0 0 0 0 0 0 0 0 0 0 0 0 0 0 0 0 0	20 10 20 5 6 20 30 30 66 80 550 6 1200 6 1200 9 20 8 3 120 120 120 120 120 120 120 120 120 120	0 0 0 0 0 0 0 0 0 0 0 0 0 0 0 0 0 0 0	0 10 0 0 0 0 0 0 0 0 0 0 0 0 0 0 0 0 0	1 0 0 0 0 0 0 0 0 0 0 0 0 0 0 0 0 0 0 0	1 0 0 0 0 0 0 0 0 0 0 0 0 0 0 0 0 0 0 0	3 0 2 0 0 0 0 0 22 0 0 2 2 0 0 2 2 0 0 0 2 2 0 0 0 2 0	0 2 0 0 0 0 0 23 0 0 2 2 0 0 2 2 3 0 0 0 2 3 0 0 0 2 2 0 0 0 0	1 0 1 0 0 0 0 0 0 0 9 0 0 0 1 1 0 0 0 0	1 0 0 0 0 0 0 10 0 0 0 1 0 0 0 1 0 0 0 1 0 0 0 1 0 0 0 0 1 0 0 0 1 0	2 0 0 0 0 0 31 0 0 0 29 4 0 0 3 3 0 0 0 0 3 0 0 0 0 0 0 0 0 0 0	0 1 0 0 0 0 0 19 0 0 0 2 0 0 17 3 0 0 2 0 0 0 0 0 0 0 0 0 0 0 0 0 0 0 0	2 0 0 0 0 0 31 0 0 29 4 0 4 0 3 3 0 0 0 0 0 0 0 0 0 0 0 0 0 0	0 0 0 0 0 0 0 0 0 0 0 0 0 0 0 0 0 0 0							
C12 C13 C14 C15 C16 C17 C18 C19 C20 C21 C22 C23 C24 C25 C26 C27 C28 C29 C30 C31 C32 C33 C34 C35 C36 C37	CCT 16/01266/F 08/00671/F R14 (part06/00166/F R15 R14 (part) 18/00081/DEM R42 R37 R9 12/00875/O 18/01879/F GMLP3053 18/00830/PDD 17/01482/F 13/01686/F18/01749/F 622813-30817 16/01951/F R7 R7 R15/01713/PDD 18/00917/O R10 R34 R33 R17 R25 R27 R27 R27 R283 R384 R33 R17 R25 R24 R64	Ber Street, 10-14 (3) Ber Street, 60-70 (3) Ber Street, 61-70 (3) Ber Street, 13-119 (Scotts Yard) Bethel Street, 59, Labour Club site (1a) Bishop Bridge Road, 29-31 (Box and Barrell Site) (1a) Bishop Bridge Road, 29-31 (Box and Barrell Site) (1a) Bishop Bridge Road, Egyptian Road and Ketts Hill, land at (3) Bishop Bridge Road, Iand east of (1a and 3) excl 29-31 Bishop Brid Bluebell Road, Bartram Mowers site (3, part 6b) Bowthorpe Road, Norwich Community Hospital Site (3) Bracondale, Deal Ground (1a) excludes May Gurney/Carrow Yacht Bullard Road - Catton Housing Offices Carrow Works Cattle Market Street, 23, St Peters House (5) Cattle Market Street, 24 (permission) City Hall, land to the rear (3) Church Lane, 2 and Eaton Street, 18 City Road, 24, John Youngs Ltd (3) The Close, Ferry Lane Garages Colegate, 51 (The Guild Yard) (5) Constitution Hill, Constitution Motors Cremorne Lane, Utilities Site parts within Norwich (3) Dereham Road, Iand & buildings adjacent to & Including 349A & 3 Dereham Road, Site of former Earl of Leicester PH, 238a (3) Dibiden Road, Van Dal Shoes and car park (3) Drayton Road, 81-93 (3) Drayton Road, 86-42	Norwich	Reasonably Foreseable More than Likely Reasonably Foreseable Near Certain Reasonably Foreseeable More than Likely Reasonably Foreseeable Reasonably Foreseeable Near Certain Hypothetical Near Certain Reasonably Foreseeable Near Certain Reasonably Foreseeable Near Certain Reasonably Foreseeable	C3 C	Residential	Dwellings	20 10 20 5 6 20 30 66 80 550 6 1200 30 66 80 9 20 8 45 7 7 10 10 24 12 25 30 30 30 30 30 40 40 40 40 40 40 40 40 40 40 40 40 40	0 0 0 0 0 0 0 0 0 0 0 0 0 0 0 0 0 0 0	20 10 20 5 6 6 20 30 66 80 550 6 1200 8 45 7 10 10 24 12 25 30 31 30 45 7 7 10 10 10 10 10 10 10 10 10 10 10 10 10	0 0 0 0 0 0 0 0 0 0 0 0 0 0 0 0 0 0 0	0 10 0 5 0 0 0 0 0 0 66 0 0 0 66 0 0 0 66 0	1 0 0 0 0 0 0 0 8 0 0 0 0 0 0 1 0 0 0 0	1 0 0 0 0 0 0 0 0 0 0 0 0 0 0 0 0 0 0 0	3 0 2 0 0 0 0 0 2 2 0 0 0 2 2 0 0 0 0 2 2 0	0 2 0 0 0 0 0 23 0 0 2 2 3 0 0 2 2 3 0 0 2 2 0 0 0 2 2 0 0 0 0	1 0 0 1 0 0 0 0 0 0 0 0 0 0 0 0 0 0 0 0	1 0 0 0 0 0 0 0 0 0 0 0 0 0 0 0 0 0 0 0	2 0 0 0 0 31 0 0 29 4 0 4 0 0 3 3 0 0 0 0 0 3 3 0 0 0 0 0 0	0 0 1 0 0 0 0 0 19 0 0 0 2 0 0 17 3 0 0 2 0 0 0 0 0 0 0 0 0 0 0 0 0 0 0 0	2 0 0 0 0 31 0 0 0 29 4 4 0 0 3 0 0 0 0 0 3 0 0 0 0 0 0 0 0 0	0 0 0 0 0 0 0 0 0 0 0 0 0 0 0 0 0 0 0							
C12 C13 C14 C15 C16 C17 C18 C19 C20 C21 C22 C23 C24 C25 C26 C27 C28 C29 C30 C31 C32 C34 C35 C36 C37 C38 C39	CCT 16/01266/F 008/00671/F R14 (part)6/00166/F R14 (part)6/00166/F R15 R14 (part) 18/00081/DEM R42 R37 R9 12/00875/O 18/01879/F GONLP3053 18/00830/PDD 17/01482/F 13/01686/F18/01749/F 622813-308517 16/01951/F R7 18/01079/F 15/01713/PDD 18/00917/O R10 R34 R33 R17 R25 R24 16/00699/F CCC1 14/01104/PDD 16/01950/O U	Ber Street, 10-14 (3) Ber Street, 60-70 (3) Ber Street, 13-119 (Scotts Yard) Bethel Street, 59, Labour Club site (1a) Bishop Bridge Road, 29-31 (Box and Barrell Site) (1a) Bishop Bridge Road, 29-31 (Box and Barrell Site) (1a) Bishop Bridge Road, Eygytian Road and Ketts Hill, land at (3) Bishop Bridge Road, Iand east of (1a and 3) excl 29-31 Bishop Brid Bluebell Road. Bartram Mowers site (3, part 6b) Bowthorpe Road, Norwich Community Hospital Site (3) Bracondale, Deal Ground (1a) excludes May Gurney/Carrow Yacht Bullard Road - Catton Housing Offices Carrow Works Cattle Market Street, 24 (permission) City Hall, land to the rear (3) Church Lane, 2 and Eaton Street, 18 City Road, 24, John Youngs Ltd (3) The Close, Ferry Lane Garages Colegate, 51 (The Guild Yard) (5) Constitution Hill, Constitution Motors Cremorne Lane, Utilities Site parts within Norwich (3) Dereham Road, Iand & buildings adjacent to & Including 349A & 3 Dereham Road, Site of former Earl of Leicester PH, 238a (3) Dibden Road, Van Dal Shoes and car park (3) Drayton Road, 31-93 (3) Drayton Road, 3djoining Lime Kilin Mews (1a)	Norwich	Reasonably Foreseable More than Likely Reasonably Foreseable Near Certain Reasonably Foreseable Near Certain Near Certain Near Certain Reasonably Foreseable Near Certain Reasonably Foreseable	C3 C	Residential	Dwellings	20 10 20 5 6 6 20 30 66 80 6 1200 61 9 20 8 45 7 7 37 12 100 24 12 25 30 30 30 47 7 7 7 8 8 9 9 9 9 9 9 9 9 9 9 9 9 9 9	0 0 0 0 0 0 0 0 0 0 0 0 0 0 0 0 0 0 0	20 10 20 5 6 6 20 30 30 66 80 6 1200 61 9 20 20 120 120 120 120 120 120 120 120 1	0 0 0 0 0 0 0 0 0 0 0 0 0 0 0 0 0 0 0	0 10 0 5 0 0 0 0 0 0 0 66 0 0 66 0 0 0 66 0	1 0 0 1 0 0 0 0 0 0 0 0 0 0 0 0 0 0 0 0	1 0 0 1 1 0 0 0 0 1 1 0 0 0 1 1 0 0 0 0	3 0 2 0 0 0 0 2 2 0 0 0 2 2 0 0 0 2 2 0 0 0 2 2 0 0 0 0 2 0	0 2 0 0 0 0 2 2 0 0 2 2 0 0 2 2 0 0 2 0 0 2 0	1 0 1 0 0 0 0 0 9 0 0 0 1 1 0 8 8 1 0 0 0 0 0 0 1 1 0 0 0 0	1 0 0 0 0 0 0 0 0 0 0 0 0 0 0 0 0 0 0 0	2 0 0 0 0 31 0 0 3 3 0 0 29 4 0 4 0 0 0 0 0 0 0 0 0 0 0 0 0 0 0 0	0 0 1 0 0 0 0 0 19 0 0 0 2 2 0 0 17 3 0 0 2 2 0 0 0 0 0 0 0 0 0 0 0 0 0 0 0	2 0 0 0 0 0 31 0 0 29 4 0 4 0 0 3 0 0 0 0 0 0 0 0 0 0 0 0 0 0	0 0 0 0 0 0 0 0 0 0 0 0 0 0 0 0 0 0 0							

C42	CC10	Condon Chronk land at (2)	Manufak	Decembly Forescookle	02	Desidential	Durallinas	100	0	100	0	0	0	0	o			0 1 0						0	0		0	0	0
C43	R13	Garden Street, land at (3) Gas Hill, Gas Holder (3)	Norwich Norwich	Reasonably Foreseeable Reasonably Foreseeable	C3	Residential Residential	Dwellings Dwellings	100 15	0	100 15	0	0	0	0	0		0	0 0		0 0	0			0	0	0	0	0	0
	15/00272/F	Goldsmith Street (3)	Norwich	Near Certain	C3	Residential	Dwellings	56	0	56	0	44	5					6 2		2 21		_			0	0	0	0	0
	R4 R35	Hall Road, Hewett Yard (3) Havers Road Industrial Sites (3) (R35)	Norwich Norwich	Reasonably Foreseeable Reasonably Foreseeable	C3	Residential Residential	Dwellings Dwellings	20 100	0	20 100	0	0	0		_			0 0	_	0 0		_			0		0	0	0
C47	R28	Heigham Street, 231-243 (3)	Norwich	Reasonably Foreseeable	C3	Residential	Dwellings	25	0	25	0	0	0		-		-	0 0) 0				0	0		0	0	0
C48 C49	R29	Hurricane Way (3) Inswich Poad, Norfolk Loarning Difficulties Contro (2)	Norwich Norwich	Reasonably Foreseeable Reasonably Foreseeable	C3	Residential Residential	Dwellings Dwellings	30 10	0	30 10	0	10	0	0	0	0	0	0 0		0 5	0			-	0	0	0	0	0
	(CC16) 11/02104/O, 13/01270/RM, 17/01091.	Ipswich Road, Norfolk Learning Difficulties Centre (3)		Near Certain	C3	Residential	Dwellings	323	0	323	0	323	39	47 1	•	-	45	7 15	4 9	1 154		1	1	1	1	1	1	2	2
C51	R11	Kerrison Road/Hardy Road, Gothic Works, inc ATB Laurence Scott	Norwich	Reasonably Foreseeable	C3	Residential	Dwellings	400	0	400	0	0	0	0	0	0	0	0 0) 0	0		0	0	0	0	0	0	0
	CC7	King Street, 125-129, 131-133 and Hobrough Lane King Street, King Street Stores (3)	Norwich Norwich	Reasonably Foreseeable Reasonably Foreseeable	C3	Residential Residential	Dwellings Dwellings	20 20	0	20	0	0	0		0	-		0 0	_	0 0			_	-	0	0	0	0	0
C54	CC6 04/00605/F	King Street, King Street Stores (5) King Street, St Annes Wharf (3)	Norwich	Near Certain	C3	Residential	Dwellings	351	0	351	0	351	42			-		2 16		9 16		1	1	1	1	1	1	2	2
C55	10/01926/F	Little John Road, Parish Hall/Vicarage Garden (1a)	Norwich	Near Certain	C3	Residential	Dwellings	5	0	5	0	5	1	1	2	2	1	1 2		2	0	0	0	•	0	0	0	0	0
C56 C57	10/02009/F	Lower Clarence Road, car park (3) Magdalen Road, 118 (site of former Elm Tavern)	Norwich Norwich	Reasonably Foreseeable Near Certain	C3	Residential Residential	Dwellings Dwellings	45 11	0	45 11	0	0 11	1			4	2	0 0	_	0 0	0		_		0	0	0	0	0
C58	18/01524/F	Mary Chapman Court (3x)	Norwich	Near Certain	C3	Residential	Dwellings	40	0	40	0	0	0	0	0	0	0	0 0) 0	0	0	0	0	0	0	0	0	0
	R36	Mile Cross Depot (3) Mousehold Lane, Start Rite Factory site (3)	Norwich Norwich	Near Certain	C3	Residential Residential	Dwellings	75 40	0	75 40	0	75 0	9		25 0			1 36	_	1 36			_	-	0	0	0	1	0
	15/01512/PDD	Muspole Street, Seymour House (7)	Norwich	Reasonably Foreseeable Near Certain	C3	Residential	Dwellings Dwellings	23	0	23	0	0	0		0		_	0 0	_) 0	0			-	0		0	0	0
C62	R3216/00835/F	Northumberland Street, 120-130 (3) Application approved 2016-17	Norwich	Near Certain	C3	Residential	Dwellings	36	0	36	0	36	4			13	5	5 17		0 17	- v			•	0	0	0	0	0
C63	CC20 CC18	Oak Street / Sussex Street commercial sites, 160-162 Oak Street (3 Oak Street, 140-154 (3)	Norwich Norwich	Reasonably Foreseeable Reasonably Foreseeable	C3	Residential Residential	Dwellings Dwellings	15 10	0	15 10	0	0	0	-	0	_	_	0 0	_	0 0	0	0		0	0	0	0	0	0
C65	18/00004/F	Oak Street, 161 (1a)	Norwich	Near Certain	C3	Residential	Dwellings	40	0	40	0	40	5		-	-	-	6 19	_	1 19				0	0	0	0	0	0
	CC23	Pottergate car park (3)	Norwich	Reasonably Foreseeable	C3	Residential	Dwellings	20	0	20	0	0	0				0	0 0	_	0					0	0	0	0	0
	18/01271/PDD18/01270/PDD CC29	Pottergate, Kiln House, 27-43 Queens Road Sentinel House and Surrey Street car park (3)	Norwich Norwich	Near Certain Reasonably Foreseeable	C3	Residential Residential	Dwellings Dwellings	35 40	0	35 40	0	35 0	0		12 0	12	0	5 17		0 17	0		0	_	0	0	0	0	0
	R26	Raynham Street, north of (3)	Norwich	Reasonably Foreseeable	C3	Residential	Dwellings	40	0	40	0	0	0	•	0	•		0 0	_	0	0		0	•	0	0	0	0	0
	CC4	Rose Lane and Mountergate, land at (3)	Norwich	Reasonably Foreseeable	C3	Residential	Dwellings	300	0	300	0	0	0		0		-	0 0	_	0					0	0	0	0	0
C71 C72	17/00361/U 17/00357/F18/01112/NMA	St Faiths Lane, 60 St Stephens Street, east side inc St Stephens Towers (3)	Norwich Norwich	Near Certain Near Certain	C3	Residential Residential	Dwellings Dwellings	41 282	0	41 282	0	282	34		93	-	-	0 0	_	0 134			1	-	1	1	1	2	2
C73	R20	Starling Road, Enterprise Garage (1a and 3)	Norwich	Reasonably Foreseeable	C3	Residential	Dwellings	23	0	23	0	0	0	0	0	0	0	0 0		0	0	0		0	0	0	0	0	0
	09/00296/FCC19	Sussex Street, 70-72 (1a) Therea Pend/Leurer Clarence Pend, Purseur Carago (2)	Norwich	Near Certain	C3	Residential	Dwellings	17	0	17	0	0	0	0	0	-	•	0 0		0	0			-	0	0	0	0	0
C75 C76	CC14 CC15	Thorpe Road/Lower Clarence Road, Busseys Garage (3) Thorpe Road: 13-17 Norwich Mail Centre (3)	Norwich Norwich	Reasonably Foreseeable Reasonably Foreseeable	C3	Residential Residential	Dwellings Dwellings	25 150	0	25 150	0	0	0	0	0	0	0	0 0	-) 0	0	0	0	0	0	0	0	0	0
C77	GNLP2164	Thorpe Road, 122 Eastgate House	Norwich	Hypothetical	C3	Residential	Dwellings	20	0	20	0	0	0			-		0 0	_) 0		0	0	-	0	0	0	0	0
	18/01586/RM15/00298/RM14/00874/RM13/02 R31	2d Three Score (1a) Waterworks Road, Heigham Water Treatment Works (3)	Norwich Norwich	Near Certain Reasonably Foreseeable	C3	Residential Residential	Dwellings Dwellings	847 150	0	847 150	0	392	47 0		29	140	54 !	i8 18		11 18	7 2	1 0	1		1	1	1	3	2
C80	18/00652/PDD 18/00651/PDD18/00642/F	Waterworks Road, Heigham Water Treatment Works (3) Westlegate 1-17, boars Head yard and St Stephens Street 1-9	Norwich	Near Certain	C3	Residential Residential	Dwellings Dwellings	150 69	0	150 69	0	0	0		0	0	0	0 0	_	0 0	0			-	0	0	0	0	0
C81	CC30	Westwick Street Car Park (3)	Norwich	Reasonably Foreseeable	C3	Residential	Dwellings	30	0	30	0	0	0		0		-	0 0	_	0					0	0	0	0	0
	16/00456/F R19	BT Telephone Exchange, Westwick House, 70 Westwick Street Windmill Road, land north of (1a and 3)	Norwich Norwich	Near Certain Near Certain	C3	Residential Residential	Dwellings Dwellings	42 17	0	42 17	0	42 17	5	-		15	6	6 20		2 20			_		0	0	0	0	0
	Halls R40	Bluebell Road, Blackdale Building (UEA residences) (6a) 915 beds,	Norwich	Near Certain	C3	Residential	Beds	401	80	401	0	401	49			-	56 !	i9 19		13 19		_	1		1	1	1	3	2
C85	Care	Somerleyton Street, Somerley Care Home	Norwich	Near Certain	C2	Residential	Beds	66	13	66	0	66	3	6	4	3	6	4 7	_	1 8	0		0	0	0	0	0	0	0
	Halls 17/01391/F. Halls	St Mildreds Road, 112 Duke Street, St Crispins House	Norwich Norwich	Near Certain Near Certain	Sui Generis Sui Generis	Bespoke Bespoke	Beds Beds	34 614	123	34 614	0	34 0	0	0	0	0	0	0 0	_	0 0	0		0	0	0	0	0	0	0
C88	GNLP0133-E - Halls	Bluebell Road, UEA Grounds Depot site	Norwich	Hypothetical	Sui Generis	Bespoke	Beds	400	80	400	0	0	0	0	0	0	0	0 0) 0	0	0	0	0	0	0	0	0	0
C89	R1 R29	Land at The Neatmarket, Hall Road (B1/B8 employment use)	Norwich Norwich	Reasonably Foreseeable	B1,B2,B8	Mixed Business		45000	720 147	0	238 49	0	52		6	9	18 4	6 6		3 52		2	1	1	3	3	1	8	5
	R39	Two sites at Hurricane Way (B1/B8 employment use) Earlham Hall (business innovation centre, phase 2) B1(b)	Norwich Norwich	Reasonably Foreseeable Reasonably Foreseeable	B1,B8 B1	Mixed Business Business	SQM	23000 7000	62	0	62	0	26	-	1	2	5 :	1 28		22				0	0	0	0	0	0
	R30 17/01555/O	The Paddocks, Holt Road (B1.B2, B8 business uses or airport relate	Norwich	Near Certain	B1,B2,B8	Mixed Business		7375	118	0	118	0	26	7	3	-		3 30		6 26	_	1	1	1	1	1	1	4	3
	R30 13/00520/O1	The Paddocks, Holt Road (B1.B2, B8 business uses or airport relate Aviation Park, Norwich Airport (off Holt Road) Outline pp B1, B2, B	Norwich Norwich	Reasonably Foreseeable Near Certain	B1,B2,B8 B1.B2.B8	Mixed Business Mixed Business		38325 47518	613 760	0	202 251	0	44 54		6			9 52 8 64		8 44 4 55			1	-	3	3	1	6	5
C95	13/00520/02	Aviation Park, Norwich Airport (off Holt Road) Outline pp B1, B2, B	Norwich	Near Certain	B1,B2,B8	Mixed Business		47518	760	0	251	0	54					8 64		4 55		3	1	_	3	3	1	8	6
C96	R10	Utilities Site, Cremorne Lane (power generation)	Norwich	Reasonably Foreseeable	C3	Residential	Dwellings	100	0	100	0	0	0	_	_		•	0 0	_	0				-	0	0	0	0	0
C97	R10	Utilities Site, Cremorne Lane (power generation)	Norwich	Reasonably Foreseeable	B1,B2,B8	Mixed Business		69000	1104	0	364	0	79					0 93		0 79		4		2	4	5	2	12	8
C98	16/00621/F	Neatmarket, Hall Road (unused former B and Q floorspace)	Norwich	Near Certain	A1	Retail	SQM	716	48	0	48	0	32	51	53	25	51	57 5	1	02 120	0	0	0	0	0	0	0	1	1
	2018/1550	Bawburgh: Stocks Hill, South of the Vialige Hall	South_Norfolk	Near Certain	C3	Residential	Dwellings	10	0	10	0	10	1		-	7	1	1 5		5	0			-	0	-	0	0	0
D2 D3	618191.35-299825.288 2007/1443 & 2019/1683	Bracon Ash: Norwich Road Costessey: North of the River Tud/Queen's Hills (Polygon missing)	South_Norfolk South_Norfolk	Reasonably Foreseeable Near Certain	C3	Residential Residential	Dwellings Dwellings	20 46	0	20 46	0	0 46	6		-	-	6	7 22	_	0 0				-	0	0	0	0	0
D4	2013/0567 & 2016/0402		South_Norfolk	Near Certain	C3	Residential	Dwellings	279	0	279	0	279	34					1 13		9 133		1	1	1	1	1	1	2	2
	2013/0307 & 2010/0402	Costessey: west of Lodge Farm						Q Q	0	9	0	0	1	1		3	1	1 4				'	'	0	0	0	0	2	
D5 D6	619026-306674	Costessey, Townhouse Road (Polygon missing) Cringleford: North of the A11/Roundhouse Park (Polygons missing)	South_Norfolk South_Norfolk	Near Certain Near Certain	C3	Residential Residential	Dwellings Dwellings	50	0	50	0	50	6	7	•	18	7	7 2		4 24				•	0	0	0	0	0
D7	2018/2200	Cringleford: Newfound Farm	South_Norfolk	Near Certain	C3	Residential	Dwellings	650	0	650	0	516	62	74 1			72	6 24		16 246		2	2	2	2	2	1	4	3
D8	Various	Cringleford: North of the A11/east of the A47/west of Roundhouse Way	South_Norfolk	Near Certain	C3	Residential	Dwellings	300	0	300	0	220	27	32	72	78	31 :	2 10	5 6	2 105	5 1	1	1	1	1	1	0	2	1
D0	Wasterna	Oracle Good Courts of the Add Court of the Add Court of Oracle Good Cities	Courte November	No Contain	00	De et de este d	D	250		250		250	40	F4 .	45	105	40			0 1/	, ,		٠,					_	
D9	Various	Cringleford: South of the A11/east of the A47/west of Cringleford village	South_Norfolk	Near Certain	C3	Residential	Dwellings	350	0	350	0	350	42	51 1	15	125	49 !	1 16	7 9	9 16	/ 1	'	'	'	'	'	1	2	2
D10	2014/2611 & 2019/1251																						1						
510	2014/2011 & 2017/1231	Facton: couth and east of village	South Norfolk	Near Certain	C3	Posidontial	Dwollings	95/	0	95/	_	265	32	38	27	0/	37	10 12	5 7	5 12/	5 1	1 1		1	1	1	1	2	2
D11		Easton: south and east of village	South_Norfolk	Near Certain	C3	Residential	Dwellings	954	0	954	0	265	32	38	37	94	37 :	19 12	5 7	5 126	5 1	1		1	1	1	1	2	2
D11	2011/1904																					1	-			-	1		
1	2011/1804	Easton: south and east of village Hethersett: North Village	South_Norfolk South_Norfolk	Near Certain Near Certain	C3	Residential Residential	Dwellings Dwellings	954 972	0	954 972	0	265 770	32 93			_		13 36		5 126		2	2		2		2	5	5
	615136-305709	Hethersett: North Village Hethersett: North of Grove Road (Polygon missing)	South_Norfolk South_Norfolk	Near Certain Reasonably Foreseeable	C3	Residential Residential	Dwellings Dwellings	972 40	0	972 40	0	770	93	111 2	53	274 1	107 1	13 36	7 2	18 36	7 3	0	0	2	2	2	0	5	5
D13	615136-305709 2015/1697	Hethersett: North Village Hethersett: North of Grove Road (Polygon missing) Little Melton: Gibbs Close	South_Norfolk South_Norfolk South_Norfolk	Near Certain Reasonably Foreseeable Near Certain	C3 C3	Residential Residential Residential	Dwellings Dwellings Dwellings	972 40 23	0 0 0	972 40 23	0 0 0	770 0 23	93	111 2 0 3	53	274	107 1 0 3	13 36 0 0 3 1	7 2	18 367 0 0 7 11	7 3	0	0	2 0 0	2 0 0	2 0 0	0	5 0 0	5 0 0
D13 D14	615136-305709	Hethersett: North Village Hethersett: North of Grove Road (Polygon missing)	South_Norfolk South_Norfolk	Near Certain Reasonably Foreseeable	C3	Residential Residential	Dwellings Dwellings Dwellings Dwellings	972 40	0	972 40	0	770	93	111 2 0 3 2	53 0 8 5	274 1 0 8 5	107 1 0 3 2	13 36 0 0 3 1° 2 7	7 2	18 36	7 3	0 0	0 0	2 0 0 0 0 0	2	2 0 0 0 0	0	5	5
D13 D14 D15 D16	615136-305709 2015/1697 2017/2843 2018/0111 & 2018/0112 2011/2093	Hethersett: North Village Hethersett: North of Grove Road (Polygon missing) Little Melton: Gibbs Close Little Melton: South of School Lane Long Stratton:LNGS1 allocation (Polygon missing) Mulbarton: The Rosery/Long Lane	South_Norfolk South_Norfolk South_Norfolk South_Norfolk South_Norfolk South_Norfolk	Near Certain Reasonably Foreseeable Near Certain More than Likely Near Certain	C3 C3 C3 C3 C3 C3	Residential Residential Residential Residential Residential Residential	Dwellings Dwellings Dwellings Dwellings Dwellings Dwellings Dwellings	972 40 23 30 1800	0 0 0 0	972 40 23 30 1800	0 0 0 0	770 0 23 15 165	93 0 3 2 20 1	111 2 0 3 2 24 2 2	0 8 5 54 4	274 1 0 8 5 5 59 4	0 3 2 2 23 2	13 36 0 0 0 3 1: 2 7 44 79 2 6	7 2	18 36 0 0 7 11 4 7 7 79 3 6	7 3 0 0 0 0 1 1 0	0 0 0 0	0 0 0	2 0 0 0 0 0 0 0 0 0 0 0 0 0 0 0 0 0 0 0	2 0 0 0 0 0 0 0 0	2 0 0 0 0 0 0 0 0	0 0 0 0	5 0 0 0 0 1 0 0	5 0 0 0 1
D13 D14 D15 D16 D17	015/16-305709 2015/1697 2017/2843 2018/0111 & 2018/0112 2011/2093 620784-298234	Hethersett: North Village Hethersett: North of Grove Road (Polygon missing) Little Melton: Gibbs Close Little Melton: South of School Lane Long Stratton: NoS1 allocation (Polygon missing) Mulbarton: The Rosery/Long Lane Newton Flotman: Flordon Road/Church Road	South_Norfolk South_Norfolk South_Norfolk South_Norfolk South_Norfolk South_Norfolk South_Norfolk South_Norfolk	Near Certain Reasonably Foreseeable Near Certain More than Likely More than Likely Near Certain Reasonably Foreseeable	C3	Residential Residential Residential Residential Residential Residential Residential	Dwellings Dwellings Dwellings Dwellings Dwellings Dwellings Dwellings Dwellings	972 40 23 30 1800 180 30	0 0 0 0 0	972 40 23 30 1800 180 30	0 0 0 0 0	770 0 23 15 165 12 0	93 0 3 2 20	111 2 0 3 2 24 2 0	53 0 8 5 54 4 0	274 1 0 8 5 5 59 4 0	107 1 0 3 2 23 2 0	13 36 0 0 0 3 1' 2 7 14 7 ⁴ 2 6 0 0	7 2	18 367 0 0 7 11 4 7 7 79 8 6 0 0	7 3 0 0 0 0 0 1 1 0 0 0	0 0 0 0 0	000000000000000000000000000000000000000	2 0 0 0 0 0 0 0 0 0 0 0 0 0 0 0 0 0 0 0	2 0 0 0 0 0 0 0 0 0 0 0 0 0 0 0 0 0 0 0	2 0 0 0 0 0 0 0 0 0 0 0 0 0 0 0 0 0 0 0	0 0 0 0	5 0 0 0	5 0 0 0
D13 D14 D15 D16 D17 D18 D19	615136-305709 2015/1697 2017/2843 2018/0111 & 2018/0112 2011/2093 620784-298234 2010/1332 2014/0319	Hethersett: North Village Hethersett: North of Grove Road (Polygon missing) Little Melton: Gibbs Close Little Melton: South of School Lane Long Stratton:LNGS1 allocation (Polygon missing) Mulbarton: The Rosery/Long Lane Newton Flotman: Flordon Road/Church Road Poringland: The Street, South of Stoke Road Poringland: The Street, North of Shotsham Road	South_Norfolk	Near Certain Reasonably Foreseeable Near Certain More than Likely More than Likely Near Certain Reasonably Foreseeable Near Certain Near Certain	C3 C	Residential	Dwellings	972 40 23 30 1800 180 30 45 145	0 0 0 0 0 0 0	972 40 23 30 1800 180 30 45 145	0 0 0 0 0 0 0	770 0 23 15 165 12 0 45 125	93 0 3 2 20 1 0 5 15	111 2 0 3 2 2 24 2 0 0 6 18	53 0 8 5 5 4 4 0	274 1 0 8 5 5 59 4 0 16 45	0 3 2 223 2 0 6	13 36 0 0 3 1 ¹ 2 7 44 7 ⁶ 2 6 0 0 7 2 ¹ 8 60	7 2	18 36 0 0 7 11 1 7 7 79 8 6 0 0 3 21 5 60	7 3 0 0 0 0 1 1 0 0 0 0 1 1	0 0 0 0 0 0	000000000000000000000000000000000000000	2 0 0 0 0 0 0 0 0 0	2 0 0 0 0 0 0 0 0 0 0 0 0 0 0 0 0 0 0 0	2 0 0 0 0 0 0	0 0 0 0 0 0	5 0 0 0 1 0 0 0	5 0 0 0 1 0 0 0
D13 D14 D15 D16 D17 D18 D19 D20	615136-305709 2015/1697 2017/2843 2018/0111 & 2018/0112 2011/2093 620784-298234 2010/1332 2014/0319 2016/2388	Hethersett: North Village Hethersett: North of Grove Road (Polygon missing) Little Melton: Gibbs Close Little Melton: South of School Lane Long Stratton: NoS1 allocation (Polygon missing) Mulbarton: The Rosery/Long Lane Newton Flotman: Flordon Road/Church Road Poringland: The Street, South of Stoke Road Poringland: The Street, North of Shotsham Road Poringland: Heath Farm	South_Norfolk	Near Certain Reasonably Foreseeable Near Certain More than Likely More than Likely Near Certain Reasonably Foreseeable Near Certain Near Certain Near Certain	C3 C	Residential	Dwellings	972 40 23 30 1800 180 30 45 145 52	0 0 0 0 0 0 0 0	972 40 23 30 1800 180 30 45 145 52	0 0 0 0 0 0 0 0	770 0 23 15 165 12 0 45 125 52	93 0 3 2 20 1 0 5 15 6	111 2 0 3 2 2 24 2 0 6 18 8	53 0 8 5 5 4 4 0 15 41	274 1 0 8 5 5 9 4 0 16 45 19	0 3 2 23 2 0 6 17	13 36 0 0 3 1: 2 7 44 74 2 6 0 0 0 7 2: 8 60 8 2:	7 2	18 36 0 0 7 11 4 7 7 79 8 6 0 0 3 21 5 60 5 25	7 3 0 0 0 0 0 1 1 0 0 0 0 1 1 0 0 0 0 0 0	0 0 0 0 0 0 0	0 0 0 0 0 0 0 0	2 0 0 0 0 0 0 0 0 0 0 0 0 0	2 0 0 0 0 0 0 0 0 0 0 0 0 0 0 0 0 0 0 0	2 0 0 0 0 0 0 0	0 0 0 0 0 0 0 0	5 0 0 0 1 0 0 0 0	5 0 0 0 1 0 0 0 0 1 0
D13 D14 D15 D16 D17 D18 D19 D20 D21	615136-305709 2015/1697 2017/2843 2018/0111 & 2018/0112 2011/2093 620784-298234 2010/1332 2014/0319	Hethersett: North Village Hethersett: North of Grove Road (Polygon missing) Little Melton: Gibbs Close Little Melton: South of School Lane Long Stratton:LNGS1 allocation (Polygon missing) Mulbarton: The Rosery/Long Lane Newton Flotman: Flordon Road/Church Road Poringland: The Street, South of Stoke Road Poringland: The Street, North of Shotsham Road	South_Norfolk	Near Certain Reasonably Foreseeable Near Certain More than Likely More than Likely Near Certain Reasonably Foreseeable Near Certain Near Certain Near Certain	C3 C	Residential	Dwellings	972 40 23 30 1800 180 30 45 145	0 0 0 0 0 0 0	972 40 23 30 1800 180 30 45 145	0 0 0 0 0 0 0	770 0 23 15 165 12 0 45 125	93 0 3 2 20 1 0 5 15	111 2 0 3 2 2 24 2 0 6 18 8	53 0 8 5 5 4 4 0 15 41	274 1 0 8 5 5 59 4 0 16 45 19 0	0 3 2 23 2 0 6 17	13 36 0 0 3 1 ¹ 2 7 44 7 ⁶ 2 6 0 0 7 2 ¹ 8 60	7 2	18 36 0 0 7 11 1 7 7 79 8 6 0 0 3 21 5 60	7 3 0 0 0 0 0 1 1 0 0 0 0 0 0 0 0 0 0 0 0	0 0 0 0 0 0 0 0 0	000000000000000000000000000000000000000	2 0 0 0 0 0 0 0 0 0 0 0 0 0 0 0 0 0 0 0	2 0 0 0 0 0 0 0 0 0 0 0 0 0 0 0 0 0 0 0	2 0 0 0 0 0 0 0 0	0 0 0 0 0 0	5 0 0 0 1 0 0 0	5 0 0 0 1 0 0 0
D13 D14 D15 D16 D17 D18 D19 D20 D21 D22 D23	615136-305709 2015/1697 2017/2843 2018/0111 & 2018/0112 2011/2093 620784-298234 2010/1332 2014/0319 2016/2388 626483-302517 2018/2232 2015/326	Hethersett: North Village Hethersett: North of Grove Road (Polygon missing) Little Melton: Gibbs Close Little Melton: South of School Lane Long Stratton: NoSt allocation (Polygon missing) Mulbarton: The Rosery/Long Lane Newton Flothmar: Flordon Road/Church Road Poringland: The Street, South of Stoke Road Poringland: The Street, North of Shotsham Road Poringland: Health Farm Poringland: The Ridings Poringland/Caistor St Edmund: North of Heath Farm (Polygon miss Poringland/Dixley: West of Octagon Barn, Bungay Road	South_Norfolk	Near Certain Reasonably Foreseeable Near Certain More than Likely More than Likely Near Certain Reasonably Foreseeable Near Certain Near Certain Near Certain Reasonably Foreseeable More than Likely Near Certain	C3 C	Residential	Dwellings	972 40 23 30 1800 180 30 45 145 52 20 16 60	0 0 0 0 0 0 0 0 0 0 0 0	972 40 23 30 1800 180 30 45 145 52 20 16 60	0 0 0 0 0 0 0 0 0 0 0 0	770 0 23 15 165 12 0 45 125 52 0 16 60	93 0 3 2 20 1 0 5 15 6 0 2 7	111 2 0 3 2 24 2 0 6 18 8 0 2	53 0 8 5 54 4 0 0 15 41 17 0 5 20	0 8 5 5 5 9 4 0 16 45 19 0 6 21	0 3 2 2 23 2 2 0 6 6 17 7 0 0 2 2 8	113 36 0 0 0 3 3 1.1 2 7 7 2 6 0 0 0 0 7 7 2.1 8 8 60 8 8 2.1 0	7 2	36: 0 0 0 7 111 4 7 7 79 8 6 0 0 0 0 0 33 21 5 600 5 25 5 25 5 25 6 8 8 7 29	7 3 0 0 0 0 0 0 0 0 0 0 0 0 0 0 0 0 0 0	0 0 0 0 0 0 0 0 0 0	000000000000000000000000000000000000000	2 0 0 0 0 0 0 0 0 0 0 0 0 0 0 0 0 0 0 0	2 0 0 0 0 0 0 0 0 0 0 0 0 0 0 0 0 0 0 0	2 0 0 0 0 0 0 0 0 0 0 0 0 0 0 0 0 0 0 0	0 0 0 0 0 0 0 0 0 0 0	5 0 0 0 1 0 0 0 0	5 0 0 0 1 1 0 0 0 1 1 0 0 0 0
D13 D14 D15 D16 D17 D18 D19 D20 D21 D22 D23 D24	615136-305709 2015/1697 2017/2843 2018/0111 & 2018/0112 2011/2093 620784-298234 2010/1332 2014/0319 2016/2388 626483-302517 2018/2332 2015/2332 2015/23326 2016/2153	Hethersett: North of Grove Road (Polygon missing) Little Melton: Gibbs Close Little Melton: South of School Lane Long Stratton:LNGS1 allocation (Polygon missing) Mulbarton: The Rosery/Long Lane Newton Flotman: Flordon Road/Church Road Poringland: The Street, South of Stoke Road Poringland: The Street, North of Shotsham Road Poringland: The Rived, North of Shotsham Road Poringland: The Rived North of Shotsham Road Poringland: The Street, North of Shotsham Road Poringland: The Street, North of Shotsham Road Poringland/Caistor St Edmund: North of Heath Farm (Polygon miss Poringland/Bixley: West of Octagon Barn, Bungay Road Stoke Holy Cross: South of Long Lane	South_Norfolk	Near Certain Reasonably Foreseeable Near Certain More than Likely More than Likely Near Certain Reasonably Foreseeable Near Certain Near Certain Near Certain Reasonably Foreseeable More than Likely Mear Certain	C3 C	Residential	Dwellings	972 40 23 30 1800 180 30 45 145 52 20 16 60 10	0 0 0 0 0 0 0 0 0 0 0 0 0 0	972 40 23 30 1800 180 30 45 145 52 20 16 60 10	0 0 0 0 0 0 0 0 0 0 0 0 0 0 0 0 0 0 0	770 0 23 15 165 12 0 45 125 52 0 16 60 10	93 0 3 2 20 1 0 5 15 6	111 2 0 3 2 24 2 4 2 0 6 6 18 8 0 2 2	53 0 8 5 54 4 0 15 41 17 0 5 5 20 3	0 8 5 5 5 9 4 0 0 16 45 19 0 6 21	0 3 2 2 2 3 2 0 0 6 17 7 0 2 2 8 1	113 36 0 0 0 0 3 1 11 2 2 72 2 60 0 0 0 0 7 7 2 2 8 66 8 8 2! 8 0 0 0 0 9 2 2 8 9 2 2 9 9 2 2 1 1 5 5	7 2	361 0 0 0 0 7 111 7 7 79 8 6 0 0 0 5 5 60 5 5 255 5 255 0 0 0 0 8 7 29 8 5 7 29 8 5 6	7 3 0 0 0 0 0 0 0 0 0 0 0 0 0 0 0 0 0 0	0 0 0 0 0 0 0 0 0 0 0 0 0 0 0 0 0 0 0	0 0 0 0 0 0 0 0 0 0 0 0	2 0 0 0 0 0 0 0 0 0 0 0 0 0 0 0 0 0 0 0	2 0 0 0 0 0 0 0 0 0 0 0 0 0 0 0 0 0 0 0	2 0 0 0 0 0 0 0 0 0 0 0 0 0 0 0 0 0 0 0	0 0 0 0 0 0 0 0 0 0 0 0	5 0 0 0 1 0 0 0 0	5 0 0 0 1 1 0 0 0 0 1 1 0 0 0 0 0 0 0 0
D13 D14 D15 D16 D17 D18 D19 D20 D21 D22 D23 D24 D25	615136-305709 2015/1697 2017/2843 2018/0111 & 2018/0112 2011/2093 620784-298234 2010/1332 2014/0319 2016/2388 626483-302517 2018/2232 2015/326	Hethersett: North Village Hethersett: North of Grove Road (Polygon missing) Little Melton: Gibbs Close Little Melton: South of School Lane Long Stratton: NoSt allocation (Polygon missing) Mulbarton: The Rosery/Long Lane Newton Flothmar: Flordon Road/Church Road Poringland: The Street, South of Stoke Road Poringland: The Street, North of Shotsham Road Poringland: Health Farm Poringland: The Ridings Poringland/Caistor St Edmund: North of Heath Farm (Polygon miss Poringland/Dixley: West of Octagon Barn, Bungay Road	South_Norfolk	Near Certain Reasonably Foreseeable Near Certain More than Likely More than Likely Near Certain Reasonably Foreseeable Near Certain Near Certain Near Certain Reasonably Foreseeable More than Likely Near Certain	C3 C	Residential	Dwellings	972 40 23 30 1800 180 30 45 145 52 20 16 60	0 0 0 0 0 0 0 0 0 0 0 0	972 40 23 30 1800 180 30 45 145 52 20 16 60	0 0 0 0 0 0 0 0 0 0 0 0	770 0 23 15 165 12 0 45 125 52 0 16 60	93 0 3 2 20 1 0 5 15 6 0 2 7	1111 2 0 3 2 2 24 2 0 0 6 18 8 0 0 2 9	53 0 8 5 54 4 0 0 15 41 17 0 5 5 20 3 2	0 8 5 5 59 4 0 0 16 45 19 0 6 6 221 4 4 2	0 3 2 2 23 2 2 0 6 6 17 7 0 0 2 2 8	113 36 0 0 0 3 3 1.1 2 7 7 2 6 0 0 0 0 7 7 2.1 8 8 60 8 8 2.1 0	7 2	36: 0 0 0 7 111 4 7 7 79 8 6 0 0 0 0 0 33 21 5 600 5 25 5 25 5 25 6 8 8 7 29	7 3 0 0 0 0 0 0 0 0 0 0 0 0 0 0 0 0 0 0	0 0 0 0 0 0 0 0 0 0 0 0 0 0 0 0 0 0 0	0 0 0 0 0 0 0 0 0 0 0 0 0 0 0 0 0 0 0	2 0 0 0 0 0 0 0 0 0 0 0 0 0 0 0 0 0 0 0	2 0 0 0 0 0 0 0 0 0 0 0 0 0 0 0 0 0 0 0	2 0 0 0 0 0 0 0 0 0 0 0 0 0 0 0 0 0 0 0	0 0 0 0 0 0 0 0 0 0 0	5 0 0 0 1 0 0 0 0	5 0 0 0 1 1 0 0 0 1 1 0 0 0 0
D13 D14 D15 D16 D17 D18 D19 D20 D21 D22 D23 D24 D25 D25 D26 D27	615136-305709 2015/1697 2017/2843 2018/0111 & 2018/0112 2011/2093 620784-298234 2016/1332 2014/0319 2016/2328 626483-302517 2018/2232 2015/2326 2016/2153 2017/0616 2014/2472 & 2016/2424 2017/2247	Hethersett: North Village Hethersett: North of Grove Road (Polygon missing) Little Melton: Gibbs Close Little Melton: South of School Lane Long Stratton: Most allowed to School Lane Long Stratton: Most allowed to School Lane Newton Flotman: Flordon Road/Church Road Poringland: The Street, South of Stoke Road Poringland: The Street, South of Stoke Road Poringland: Heath Farm Poringland: The Ridings Poringland/Caistor St Edmund: North of Heath Farm (Polygon miss Poringland/Caistor St Edmund: North of Heath Farm (Polygon miss Poringland/Skidey: West of Octagon Barn, Bungay Road Stoke Holy Cross: South of Long Lane Stoke Holy Cross: West of Chandler Road Spooner Row: Chapel Lane/Bunwell Road Swardeston: Bobbins Way	South_Norfolk	Near Certain Reasonably Foreseeable Near Certain More than Likely More than Likely Near Certain Reasonably Foreseeable Near Certain	C3 C	Residential	Dwellings	972 40 23 30 1800 180 30 45 145 52 20 16 60 10 6 16 39	0 0 0 0 0 0 0 0 0 0 0 0 0 0 0 0 0 0 0	972 40 23 30 1800 30 45 145 52 20 16 60 10 6 16 39	0 0 0 0 0 0 0 0 0 0 0 0 0 0 0 0 0 0 0	770 0 23 15 165 12 0 45 125 52 0 16 60 10 6 16 39	93 0 3 2 20 1 0 5 15 6 0 2 7 7 1	1111 2 0 3 3 2 2 4 2 4 2 0 6 18 8 0 0 2 2 9 1 1 1 2 6	0 8 5 5 54 4 4 0 0 15 17 7 0 5 5 20 3 3 2 2 5 5 13	0 8 5 5 5 5 9 4 0 16 45 19 0 6 21 4 2 6 6 14	107 1 3 3 2 2 2 3 2 2 0 0 6 6 117 7 7 0 2 2 8 8 1 1 1 2 2 5 5	36 0 0 0 0 0 0 0 0 0 0 0 0 0 0 0 0 0 0 0	7 2	188 36: 17 111114 77 77 79 8 6 6 0 0 0 3 3 21 5 5 25 5 25 5 2 5 6 0 0 0 0 6 8 8 7 29 9 8 5 5 2 5 6 0 6 6 6 6 6 6 6 6 6 6 6 6 6 6 6 6 6	7 3 0 0 0 0 0 0 0 0 0 0 0 0 0 0 0 0 0 0	0 0 0 0 0 0 0 0 0 0 0 0 0 0 0 0 0 0 0	0 0 0 0 0 0 0 0 0 0 0 0 0 0 0 0 0 0 0	2 0 0 0 0 0 0 0 0 0 0 0 0 0 0 0 0 0 0 0	2 0 0 0 0 0 0 0 0 0 0 0 0 0 0 0 0 0 0 0	2 0 0 0 0 0 0 0 0 0 0 0 0 0 0 0 0 0 0 0	0 0 0 0 0 0 0 0 0 0 0 0 0 0 0 0 0 0 0	5 0 0 0 1 0 0 0 0 0 0 0 0 0 0 0 0 0 0 0	5 0 0 0 0 1 1 0 0 0 0 0 0 0 0 0 0 0 0 0
D13 D14 D15 D16 D17 D18 D19 D20 D21 D22 D23 D24 D25 D26 D27 D28	015136-305709 2015/1697 2017/2843 2018/0111 & 2018/0112 2011/2093 620784-298234 2010/1332 2014/0319 2016/2388 626483-302517 2018/2322 2015/2326 2016/2153 2017/0316 2014/2472 & 2016/2424 2017/2477 620357-302662	Hethersett: North of Grove Road (Polygon missing) Little Melton: Gibbs Close Little Melton: South of School Lane Long Stratton:LNGS1 allocation (Polygon missing) Mulbarton: The Rosery/Long Lane Newton Flotman: Flordon Road/Church Road Poringland: The Street, South of Stoke Road Poringland: The Street, North of Shotsham Road Poringland: The Riddings Poringland: The Riddings Poringland/Caistor St Edmund: North of Heath Farm Poringland/Caistor St Edmund: North of Heath Farm (Polygon miss Poringland/Caistor St Edmund: North of Heath Farm (Polygon miss Poringland/Caistor St Edmund: North of Heath Farm (Polygon miss Poringland/Caistor St Edmund: North of Heath Farm (Polygon miss Poringland/Caistor St Edmund: North of Heath Farm (Polygon miss Poringland/Caistor St Edmund: North of Heath Farm (Polygon miss Poringland/Caistor St Edmund: North of Heath Farm (Polygon miss Poringland/Caistor St Edmund: North of Heath Farm (Polygon miss Poringland/Caistor St Edmund: North of Heath Farm (Polygon miss Poringland/Caistor St Edmund: North of Heath Farm (Polygon miss Poringland/Caistor St Edmund: North of Heath Farm (Polygon miss Poringland/Caistor St Edmund: North of Heath Farm (Polygon miss Poringland/Caistor St Edmund: North of Heath Farm (Polygon miss Poringland/Caistor St Edmund: North of Heath Farm (Polygon miss Poringland/Caistor St Edmund: North of Heath Farm (Polygon miss Poringland/Caistor St Edmund: North of Heath Farm (Polygon miss Poringland: North of Heath Farm (Polygon mis	South_Norfolk	Near Certain Reasonably Foreseeable Near Certain More than Likely More than Likely Near Certain Reasonably Foreseeable Near Certain Near Certain Reasonably Foreseeable More than Likely Near Certain Reasonably Foreseeable More than Likely Near Certain	C3	Residential	Dwellings	972 40 23 30 1800 180 30 45 52 20 16 60 10 6 16 39 30	0 0 0 0 0 0 0 0 0 0 0 0 0 0 0 0 0 0 0	972 40 23 30 1800 30 45 145 52 20 16 60 10 6 16 39 30	0 0 0 0 0 0 0 0 0 0 0 0 0 0 0 0 0 0 0	770 0 23 15 165 125 0 45 125 52 0 16 60 10 6 16 39 30	93 0 3 2 20 1 0 5 15 6 0 2 7 1 1	1111 2 0 3 2 2 2 24 2 0 6 6 118 8 0 0 2 2 9 1 1 1 2 6 4	0 8 8 55 5 4 4 0 0 115 117 0 0 5 5 5 5 5 5 5 5 5 5 5 5 5 5 5 5 5	0 8 8 5 5 59 4 0 0 16 45 19 0 6 6 21 4 2 6 6 11 11 11	107 1 3 3 2 2 2 3 2 2 0 0 6 6 117 7 7 0 2 2 8 8 1 1 1 2 2 5 5	36 0 0 0 0 0 0 0 0 0 0 0 0 0 0 0 0 0 0 0	7 2	18 367 7 111 1 7 7 799 8 6 8 8 5 25 9 0 0 0 0 0 0 0 0 0 0 0 0 0 0 0 0 0 0 0	7 3 0 0 0 0 0 0 0 0 0 0 0 0 0 0 0 0 0 0	0 0 0 0 0 0 0 0 0 0 0 0 0 0 0 0 0 0 0	0 0 0 0 0 0 0 0 0 0 0 0 0 0 0 0 0 0 0	2 0 0 0 0 0 0 0 0 0 0 0 0 0 0 0 0 0 0 0	2 0 0 0 0 0 0 0 0 0 0 0 0 0 0 0 0 0 0 0	2 0 0 0 0 0 0 0 0 0 0 0 0 0 0 0 0 0 0 0	0 0 0 0 0 0 0 0 0 0 0 0 0 0 0 0 0 0 0	5 0 0 0 1 1 0 0 0 0 0 0 0 0 0 0 0 0 0 0	5 0 0 0 1 1 0 0 0 1 1 0 0 0 0 0 0 0 0 0
D13 D14 D15 D16 D17 D18 D19 D20 D21 D22 D23 D24 D25 D26 D27 D28 D29 D30	615136-305709 2015/1697 2017/2843 2018/0111 & 2018/0112 2011/2093 620784-298234 2014/0319 2016/2328 626483-302517 2018/2232 2015/2326 2016/2153 2017/0616 2014/2472 & 2016/2424 2017/2477 620357-302662 620324-295933 2014/0823	Hethersett: North Village Hethersett: North of Grove Road (Polygon missing) Little Melton: Gibbs Close Little Melton: South of School Lane Long Stratton:LNGS1 allocation (Polygon missing) Mulbarton: The Rosery/Long Lane Newton Flotman: Flordon Road/Church Road Poringland: The Street, South of Stoke Road Poringland: The Street, South of Stoke Road Poringland: The Street, North of Shotsham Road Poringland: The Ridings Poringland: The Ridings Poringland/Caistor St Edmund: North of Heath Farm (Polygon miss Poringland/Cistor St Edmund: North of Heath Farm (Polygon miss Poringland/Costs: Oscilla Cong Lane Stoke Holy Cross: South of Long Lane Stoke Holy Cross: Vest of Chandler Road Spooner Row: Chapel Lane/Bunwell Road Swardeston: Bobbins Way Swardeston: Main Road Tasburgh: Church Road Thastoric Chequiers Road (Polygon missing)	South_Norfolk	Near Certain Reasonably Foreseeable Near Certain More than Likely Near Certain Reasonably Foreseeable Near Certain Near Certain Near Certain Near Certain Reasonably Foreseeable More than Likely Near Certain More than Likely More than Likely Near Certain	C3 C	Residential	Dwellings	972 40 23 30 1800 180 30 45 145 52 20 16 60 10 6 16 39 30 20 18	0 0 0 0 0 0 0 0 0 0 0 0 0 0 0 0 0 0 0	972 40 23 30 1800 180 30 45 145 52 20 16 60 10 6 16 39 30 20 18	0 0 0 0 0 0 0 0 0 0 0 0 0 0 0 0 0 0 0	770 0 23 15 165 12 0 45 125 52 0 16 60 10 6 16 39 30 20 18	93 0 3 2 20 1 0 5 15 6 0 2 7 1 1 2 5 4 4 2 2	1111 2 0 3 2 2 24 2 2 0 6 18 8 0 2 9 1 1 1 2 6 6 4 3 3 3	53 0 8 5 5 5 4 4 0 0 15 41 17 0 0 5 5 5 13 10 7 7	0 8 5 5 5 5 9 4 0 0 16 4 5 19 0 0 6 6 221 4 2 6 6 14 11 7 7 6 6	0 3 2 2 3 2 2 0 6 6 117 7 7 0 2 2 8 8 1 1 2 2 5 5 4 4 3 3 2 2 1 1 2 2 1 1 2 2 1 1 1 2 2 1 1 1 2 2 1	33 113 36 30 0 0 0 33 111 2 2 7 7 22 7 7 22 6 6 7 7 22 2 8 8 8 6 6 111 3 3 103 3 9 9 8	7 2	18 36: 0 0 0 0 1111 14 7 7 799 18 6 6 9 9	7 3 0 0 0 0 0 0 0 0 0 0 0 0 0 0 0 0 0 0	0 0 0 0 0 0 0 0 0 0 0 0 0 0 0 0 0 0 0	0 0 0 0 0 0 0 0 0 0 0 0 0 0 0 0 0 0 0	2 0 0 0 0 0 0 0 0 0 0 0 0 0 0 0 0 0 0 0	2 0 0 0 0 0 0 0 0 0 0 0 0 0 0 0 0 0 0 0	2 0 0 0 0 0 0 0 0 0 0 0 0 0 0 0 0 0 0 0	0 0 0 0 0 0 0 0 0 0 0 0 0 0 0 0 0 0 0	5 0 0 0 1 1 0 0 0 0 0 0 0 0 0 0 0 0 0 0	5 0 0 0 0 0 0 0 0 0 0 0 0 0 0 0 0 0 0 0
D13 D14 D15 D16 D17 D18 D19 D20 D21 D22 D23 D24 D25 D26 D27 D28 D29 D30 D31	615136-305709 2015/1697 2017/2843 2018/0111 & 2018/0112 2011/2093 620784.298234 2010/1332 2014/0319 2016/2388 626483-302517 2018/2322 2015/2326 2016/2153 2017/0616 2014/2472 & 2016/2424 2017/2247 620357-302662 620324-295933 2014/0823 624680-307337	Hethersett: North of Grove Road (Polygon missing) Little Melton: Gibbs Close Little Melton: South of School Lane Long Stratton: NoSt 3 liocation (Polygon missing) Mulbarton: The Rosery/Long Lane Newton Flotman: Flordon Road/Church Road Poringland: The Street, South of Stoke Road Poringland: The Street, North of Shotsham Road Poringland: The Roser, North of Shotsham Road Poringland: Health Farm Poringland/Clastor St Edmund: North of Heath Farm (Polygon miss Poringland/Clastor St Edmund: North of Heath Farm (Polygon miss Stoke Holy Cross: South of Long Lane Stoke Holy Cross: South of Long Lane Stoke Holy Cross: South of Long Lane Stoke Holy Cross: Bobbins Way Swardeston: Bobbins Way Swardeston: Main Road Tasburgh: Church Road Tharston: Chequers Road (Polygon missing) Trowse: May Gurney/Keir site & Carrow Yacht Club	South_Norfolk	Near Certain Reasonably Foreseeable Near Certain More than Likely More than Likely Near Certain Reasonably Foreseeable Near Certain Near Certain Near Certain Reasonably Foreseeable More than Likely Near Certain More than Likely More than Likely Near Certain Reasonably Foreseeable	C3 C	Residential	Dwellings	972 40 23 30 1800 1800 45 145 52 20 16 60 10 6 16 39 30 20 18	0 0 0 0 0 0 0 0 0 0 0 0 0 0 0 0 0 0 0	972 40 23 30 1800 1800 30 45 145 52 20 16 60 10 6 16 39 30 20 18	0 0 0 0 0 0 0 0 0 0 0 0 0 0 0 0 0 0 0	770 0 23 15 165 12 0 45 125 52 0 16 60 10 6 16 39 30 20 18	93 0 3 2 20 1 0 5 15 6 0 2 7 1 1 2 5 4 2 2	111 2 0 3 2 24 24 2 0 0 6 6 18 8 0 0 2 9 1 1 1 2 2 6 6 4 4 3 3 3 3 3 3 3	53 0 8 5 5 64 4 0 0 115 117 0 0 5 20 3 2 2 5 13 10 7 6 7	0 8 5 5 59 4 0 0 16 45 19 0 0 6 6 21 4 2 2 6 6 11 11 7 7 6 6 7 7	0 3 2 2 3 2 2 0 6 6 17 7 7 0 2 2 8 1 1 1 2 2 3 3 3 3 4 4 4 4 4 5 5 5 5 5 5 5 5 5 5 7 7 7 7 8 8 8 8 7 8 8 8 8	3 113 36 0 0 0 0 3 111 2 2 7 7 22 8 66 8 24 8 66 9 2 2 8 8 11 55 11 33 12 2 8 8 14 14 14 14 15 16 16 17 17 17 18 17 18 18 18 18 18 18 18 18 18 18 18 18 18 1	7 2	18 36: 0 0 0 0 0 7 111 1 7 7 79 9 8 6 6 8 8 7 29 8 5 8 8 1 1 199 8 1 1 1 1 1 1 1 1 1 1 1 1 1	7 3 0 0 0 0 0 0 0 0 0 0 0 0 0 0 0 0 0 0	0 0 0 0 0 0 0 0 0 0 0 0 0 0 0 0 0 0 0	0 0 0 0 0 0 0 0 0 0 0 0 0 0 0 0 0 0 0	2 0 0 0 0 0 0 0 0 0 0 0 0 0 0 0 0 0 0 0	2 0 0 0 0 0 0 0 0 0 0 0 0 0 0 0 0 0 0 0	2 0 0 0 0 0 0 0 0 0 0 0 0 0 0 0 0 0 0 0	0 0 0 0 0 0 0 0 0 0 0 0 0 0 0 0 0 0 0	5 0 0 0 1 0 0 0 0 0 0 0 0 0 0 0 0 0 0 0	5 0 0 0 1 0 0 0 0 0 0 0 0 0 0 0 0 0
D13 D14 D15 D16 D17 D18 D19 D20 D21 D22 D23 D24 D25 D26 D27 D28 D29 D30 D31 D32	015136-305709 2015/1697 2017/2843 2018/0111 & 2018/0112 2011/2093 620784.298234 2010/1332 2014/0319 2016/2388 626483-302517 2018/2322 2015/2326 2016/2153 2017/0616 2014/2472 & 2016/2424 2017/2247 620357-302662 620324-295933 2014/0823 624680-307337 2016/0803, 2016/0805 & 2014/0981	Hethersett: North of Grove Road (Polygon missing) Little Melton: Gibbs Close Little Melton: South of School Lane Long Stratton: NoSt allocation (Polygon missing) Mulbarton: The Rosery/Long Lane Newton Flotman: Flordon Road/Church Road Poringland: The Street, South of Stoke Road Poringland: The Street, North of Shotsham Road Poringland: Health Farm Poringland: The Ridlings Poringland/Claistor St Edmund: North of Heath Farm (Polygon miss Poringland/Claistor St Edmund: North of Heath Farm (Polygon miss Stoke Holy Cross: South of Long Lane Stoke Holy Cross: South of Long Lane Stoke Holy Cross: West of Chandler Road Spooner Row: Chapel Lane/Bunwell Road Swardeston: Bobbins Way Swardeston: Main Road Tasburgh: Church Road Tharston: Chequers Road (Polygon missing) Trowse: May Gurney/Keir Site & Carrow Yacht Club Trowse: White Horse Lane	South_Norfolk	Near Certain Reasonably Foreseeable Near Certain More than Likely More than Likely Near Certain Reasonably Foreseeable Near Certain Near Certain Near Certain Reasonably Foreseeable More than Likely Near Certain Reasonably Foreseeable More than Likely More than Likely Near Certain Reasonably Foreseeable Near Certain	C3	Residential	Dwellings	972 40 23 30 1800 1800 180 45 145 52 20 16 60 10 6 16 39 30 20 18	0 0 0 0 0 0 0 0 0 0 0 0 0 0 0 0 0 0 0	972 40 23 30 1800 1800 180 30 45 145 52 20 16 60 10 6 16 39 30 20 18 90 173	0 0 0 0 0 0 0 0 0 0 0 0 0 0 0 0 0 0 0	770 0 23 15 165 12 0 45 125 52 0 16 10 6 11 39 30 20 18 20 165	93 0 3 2 20 1 0 5 15 6 0 2 7 1 1 2 5 4 2 2 20	111 2 0 3 2 24 24 2 0 6 6 18 8 0 0 2 9 1 1 1 2 6 6 4 4 3 3 3 3 3 2 2 4	53 0 8 8 5 54 4 4 0 0 115 117 0 0 5 20 3 2 2 5 13 10 7 7 6 6 7 7	274 1 1 2 2 3 4 4 4 4 4 4 4 4 4 4 4 4 4 4 4 4 4	107 1 0 3 2 2 23 : 2 0 0 6 6 17 7 0 2 2 8 1 1 1 2 5 5 4 4 3 3 2 2 3 3 2 3 3 2 3	13 36 D 0 0 3 3 1.2 2 7 2 2 6 0 7 2.2 8 8 6(4 8 2) 8 8 2) 8 8 2) 1 1 3 2 2 8 8 2 1 1 3 3 2 8 6 6 10 4 4 4 1.1 3 3 10 3 3 3 10 3 3 7 2 2 8 8 6 4 7 7 2 2 8 8 6 7 2 2 8 8 7 2 2 8 8 8 2 9 9 2 2 9 8 8 2 9 9 2 2 8 8 8 3 3 3 3 3 3 3 3 3 3 3 3 3 10 4 4 4 1 1 1 1 1 1 1 1 1 1 1 1 1 1 1	7 2	18 36: 0 0 0 0 7 1114 77 77 79 38 6 6 8 8 11 19 38 6 8 8 14 14 6 100 6 100 77 79 79	7 3 0 0 0 0 0 0 0 0 0 0 0 0 0 0 0 0 0 0	0 0 0 0 0 0 0 0 0 0 0 0 0 0 0 0 0 0 0	0 0 0 0 0 0 0 0 0 0 0 0 0 0 0 0 0 0 0	2 0 0 0 0 0 0 0 0 0 0 0 0 0 0 0 0 0 0 0	2 0 0 0 0 0 0 0 0 0 0 0 0 0 0 0 0 0 0 0	2 0 0 0 0 0 0 0 0 0 0 0 0 0 0 0 0 0 0 0	0 0 0 0 0 0 0 0 0 0 0 0 0 0 0 0 0 0 0	5 0 0 0 0 0 0 0 1 0 0 0 0 0 0 0 0 0 0 0	5 0 0 0 1 0 0 0 0 0 0 0 0 0 0 0 0 0
D13 D14 D15 D16 D17 D18 D19 D20 D21 D22 D23 D24 D25 D26 D27 D28 D29 D30 D31	615136-305709 2015/1697 2017/2843 2018/0111 & 2018/0112 2011/2093 620784.298234 2010/1332 2014/0319 2016/2388 626483-302517 2018/2322 2015/2326 2016/2153 2017/0616 2014/2472 & 2016/2424 2017/2247 620357-302662 620324-295933 2014/0823 624680-307337	Hethersett: North of Grove Road (Polygon missing) Little Melton: Gibbs Close Little Melton: South of School Lane Long Stratton: NoSt 3 liocation (Polygon missing) Mulbarton: The Rosery/Long Lane Newton Flotman: Flordon Road/Church Road Poringland: The Street, South of Stoke Road Poringland: The Street, North of Shotsham Road Poringland: The Roser, North of Shotsham Road Poringland: Health Farm Poringland/Clastor St Edmund: North of Heath Farm (Polygon miss Poringland/Clastor St Edmund: North of Heath Farm (Polygon miss Stoke Holy Cross: South of Long Lane Stoke Holy Cross: South of Long Lane Stoke Holy Cross: South of Long Lane Stoke Holy Cross: Bobbins Way Swardeston: Bobbins Way Swardeston: Main Road Tasburgh: Church Road Tharston: Chequers Road (Polygon missing) Trowse: May Gurney/Keir site & Carrow Yacht Club	South_Norfolk	Near Certain Reasonably Foreseeable Near Certain More than Likely More than Likely Near Certain Reasonably Foreseeable Near Certain Near Certain Near Certain Reasonably Foreseeable More than Likely Near Certain More than Likely More than Likely Near Certain Reasonably Foreseeable	C3 C	Residential	Dwellings	972 40 23 30 1800 1800 45 145 52 20 16 60 10 6 16 39 30 20 18	0 0 0 0 0 0 0 0 0 0 0 0 0 0 0 0 0 0 0	972 40 23 30 1800 1800 30 45 145 52 20 16 60 10 6 16 39 30 20 18	0 0 0 0 0 0 0 0 0 0 0 0 0 0 0 0 0 0 0	770 0 23 15 165 12 0 45 125 52 0 16 60 10 6 16 39 30 20 18	93 0 3 2 20 1 0 5 15 6 0 2 7 1 1 2 5 4 2 2	111 2 0 3 2 24 24 2 0 6 6 18 8 0 0 2 9 1 1 1 2 6 6 4 4 3 3 3 3 3 2 2 4	53 0 8 8 5 54 4 4 0 0 115 117 0 0 5 20 3 2 2 5 13 10 7 7 6 6 7 7	274 1 1 1 2 2 1 4 2 2 6 6 1 1 1 1 7 6 6 7 7 5 9 1	107 1 0 3 2 23 : 2 0 0 6 6 17 7 0 2 2 8 8 1 1 1 2 2 5 5 4 4 3 3 2 2 3 3 2 3 3 2 3 3 2 3 3 2 3 3 2 3 3 3 2 2 3 3 3 2 3 3 3 2 3 3 3 3 2 3	3 113 36 0 0 0 0 3 111 2 2 7 7 22 8 66 8 24 8 66 9 2 2 8 8 11 55 11 33 12 2 8 8 14 14 14 14 15 16 16 17 17 17 18 17 18 18 18 18 18 18 18 18 18 18 18 18 18 1	7 2	18 36: 0 0 0 0 0 7 111 1 7 7 79 9 8 6 6 8 8 7 29 8 5 8 8 1 1 199 8 1 1 1 1 1 1 1 1 1 1 1 1 1	7 3 0 0 0 0 0 0 0 0 0 0 0 0 0 0 0 0 0 0	0 0 0 0 0 0 0 0 0 0 0 0 0 0 0 0 0 0 0	0 0 0 0 0 0 0 0 0 0 0 0 0 0 0 0 0 0 0	2 0 0 0 0 0 0 0 0 0 0 0 0 0 0 0 0 0 0 0	2 0 0 0 0 0 0 0 0 0 0 0 0 0 0 0 0 0 0 0	2 0 0 0 0 0 0 0 0 0 0 0 0 0 0 0 0 0 0 0	0 0 0 0 0 0 0 0 0 0 0 0 0 0 0 0 0 0 0	5 0 0 0 1 1 0 0 0 0 0 0 0 0 0 0 0 0 0 0	5 0 0 0 1 0 0 0 0 0 0 0 0 0 0 0 0 0
D13 D14 D15 D16 D17 D18 D19 D20 D21 D22 D23 D24 D25 D26 D27 D28 D29 D30 D31 D32	015136-305709 2015/1697 2017/2843 2018/0111 & 2018/0112 2011/2093 620784.298234 2010/1332 2014/0319 2016/2388 626483-302517 2018/2322 2015/2326 2016/2153 2017/0616 2014/2472 & 2016/2424 2017/2247 620357-302662 620324-295933 2014/0823 624680-307337 2016/0803, 2016/0805 & 2014/0981	Hethersett: North of Grove Road (Polygon missing) Little Melton: Gibbs Close Little Melton: South of School Lane Long Stratton: NoSt allocation (Polygon missing) Mulbarton: The Rosery/Long Lane Newton Flotman: Flordon Road/Church Road Poringland: The Street, South of Stoke Road Poringland: The Street, North of Shotsham Road Poringland: Health Farm Poringland: The Ridlings Poringland/Claistor St Edmund: North of Heath Farm (Polygon miss Poringland/Claistor St Edmund: North of Heath Farm (Polygon miss Stoke Holy Cross: South of Long Lane Stoke Holy Cross: South of Long Lane Stoke Holy Cross: West of Chandler Road Spooner Row: Chapel Lane/Bunwell Road Swardeston: Bobbins Way Swardeston: Main Road Tasburgh: Church Road Tharston: Chequers Road (Polygon missing) Trowse: May Gurney/Keir Site & Carrow Yacht Club Trowse: White Horse Lane	South_Norfolk	Near Certain Reasonably Foreseeable Near Certain More than Likely More than Likely Near Certain Reasonably Foreseeable Near Certain Near Certain Near Certain Reasonably Foreseeable More than Likely Near Certain Reasonably Foreseeable More than Likely More than Likely Near Certain Reasonably Foreseeable Near Certain	C3	Residential	Dwellings	972 40 23 30 1800 1800 180 45 145 52 20 16 60 10 6 16 39 30 20 18	0 0 0 0 0 0 0 0 0 0 0 0 0 0 0 0 0 0 0	972 40 23 30 1800 1800 180 30 45 145 52 20 16 60 10 6 16 39 30 20 18 90 173	0 0 0 0 0 0 0 0 0 0 0 0 0 0 0 0 0 0 0	770 0 23 15 165 12 0 45 125 52 0 16 10 6 11 39 30 20 18 20 165	93 0 3 2 20 1 0 5 15 6 0 2 7 1 1 2 5 4 2 2 20	1111 2 0 3 2 2 24 2 2 0 6 6 118 8 0 0 2 9 1 1 1 2 6 4 4 3 3 3 3 3 24 64 1	53 0 8 5 54 4 0 0 15 11 17 0 5 20 3 3 2 2 5 5 6 7 7 6 6 7 7 7 6 6 7 7 7 8 8 8 8 8 8 8 8 8 8 8 8 8	0 8 8 5 5 9 4 0 0 16 45 19 0 6 6 21 4 2 6 6 14 11 7 7 6 6 7 5 9 157	0 3 2 2 3 2 2 0 6 6 117 7 0 2 8 1 1 1 2 2 5 5 4 4 3 3 2 2 3 3 3 2 3	13 36 D 0 0 3 3 1.2 2 7 2 2 6 0 7 2.2 8 8 6(4 8 2) 8 8 2) 8 8 2) 1 1 3 2 2 8 8 2 1 1 3 3 2 8 6 6 10 4 4 4 1.1 3 3 10 3 3 3 10 3 3 7 2 2 8 8 6 4 7 7 2 2 8 8 6 7 2 2 8 8 7 2 2 8 8 8 2 9 9 2 2 9 8 8 2 9 9 2 2 8 8 8 3 3 3 3 3 3 3 3 3 3 3 3 3 10 4 4 4 1 1 1 1 1 1 1 1 1 1 1 1 1 1 1	77 2 2	18 36: 0 0 0 0 7 1111 14 7 7 799 8 6 6 33 221 5 5 60 5 5 25 6 0 0 0 6 6 8 8 5 7 298 8 5 8 8 1 199 8 144 6 9 9 6 6 100 7 799 2 210	7 3 0 0 0 0 0 0 0 0 0 0 0 0 0 0 0 0 0 0	0 0 0 0 0 0 0 0 0 0 0 0 0 0 0 0 0 0 0	0 0 0 0 0 0 0 0 0 0 0 0 0 0 0 0 0 0 0	2 0 0 0 0 0 0 0 0 0 0 0 0 0 0 0 0 0 0 0	2 0 0 0 0 0 0 0 0 0 0 0 0 0 0 0 0 0 0 0	2 0 0 0 0 0 0 0 0 0 0 0 0 0 0 0 0 0 0 0	0 0 0 0 0 0 0 0 0 0 0 0 0 0 0 0 0 0 0	5 0 0 0 0 0 0 0 1 0 0 0 0 0 0 0 0 0 0 0	5 0 0 0 1 0 0 0 0 0 0 0 0 0 0 0 0 0
D13 D14 D15 D16 D17 D18 D19 D20 D21 D22 D23 D24 D25 D26 D27 D28 D29 D30 D31 D32 D33 D34	615136-305709 2015/1697 2017/2843 2018/0111 & 2018/0112 2011/2093 620784-298234 2010/1332 2014/0319 2016/2388 626483-302517 2018/2232 2015/2326 2016/2153 2017/0616 2014/2472 & 2016/2424 2017/2247 620357-302662 620324-295933 2014/0823 624690-307337 2016/0803, 2016/0805 & 2014/0981 Various	Hethersett: North of Grove Road (Polygon missing) Little Melton: Gibbs Close Little Melton: South of School Lane Long Stratton:LNGS1 allocation (Polygon missing) Mulbarton: The Rosery/Long Lane Newton Flotman: Flordon Road/Church Road Poringland: The Street, South of Stoke Road Poringland: The Street, South of Stoke Road Poringland: The Street, North of Shotsham Road Poringland: The Ridings Poringland: The Ridings Poringland/Caistor St Edmund: North of Heath Farm (Polygon miss Poringland/Caistor St Edmund: North of Heath Farm (Polygon miss Poringland/Coastor St Edmund: North of Heath Farm (Polygon miss Poringland/Coastor St Edmund: North of Heath Farm (Polygon miss Poringland/Coastor St Edmund: North of Heath Farm (Polygon miss Stoke Holy Cross: South of Long Lane Stoke Holy Cross: Subt of Chandler Road Spooner Row: Chapel Lane/Bunwell Road Swardeston: Bobbins Way Swardeston: Main Road Tasburgh: Church Road Tasburgh: Church Road Tasburgh: Church Road Tarburgh: Church Road Trowse: May Gurney/Keir site & Carrow Yacht Club Trowse: White Horse Lane Wymondham: South Wymondham	South_Norfolk	Near Certain Reasonably Foreseeable Near Certain More than Likely More than Likely Near Certain Reasonably Foreseeable Near Certain More than Likely Near Certain Reasonably Foreseeable Near Certain Near Certain	C3	Residential	Dwellings	972 40 23 30 1800 180 30 45 145 52 20 16 60 10 6 11 39 30 20 18 90 173	0 0 0 0 0 0 0 0 0 0 0 0 0 0 0 0 0 0 0	972 40 23 30 1800 30 1800 30 45 145 52 20 16 60 10 6 16 39 30 20 18 90 173	0 0 0 0 0 0 0 0 0 0 0 0 0 0 0 0 0 0 0	770 0 23 15 165 122 0 45 125 52 0 16 60 10 6 16 39 30 20 18 20 165 441	93 0 3 2 20 1 0 5 15 6 0 2 7 1 1 2 5 4 2 2 2 3 4 5 5 5 6 6 7 7 8 8 8 9 9 9 9 9 9 9 9 9 9 9 9 9	1111 2 0 3 2 24 24 2 0 6 6 6 18 8 0 0 2 9 1 1 1 2 6 6 4 4 3 3 3 3 2 2 4 6 6 4 1 1 1 1 1 1 1 1 1 1 1 1 1 1 1 1	553 0 0 8 8 5 5 5 4 4 4 0 0 15 5 5 4 4 4 1 1 1 1 1 1 1 1 1 1 1 1 1	274 1 1 0 8 8 5 5 5 9 4 0 0 16 45 19 0 6 6 21 4 2 2 6 6 14 11 7 7 5 9 15 7 4 4 4	0 3 2 2 3 2 2 0 6 6 117 7 0 2 2 8 1 1 1 2 2 5 5 4 4 3 3 2 2 3 3 2 3 3 2 3 6 6 1 17	3 3 113 36 22 7 2 7 2 2 7 2 2 8 8 2 1 1 3 3 1 1 1 3 3 1 1 1 3 3 9 9 3 3 3 1 1 1 1	77 2 2 1 1 1 1 1 1 1 1 1 1 1 1 1 1 1 1 1	18 36: 0 0 0 0 7 1111 14 7 7 799 8 6 6 33 221 5 5 60 5 5 25 6 0 0 0 6 6 8 8 5 7 298 8 5 8 8 1 199 8 144 6 9 9 6 6 100 7 799 2 210	7 3 0 0 0 0 0 0 0 0 0 0 0 0 0 0 0 0 0 0	0 0 0 0 0 0 0 0 0 0 0 0 0 0 0 0 0 0 0	0 0 0 0 0 0 0 0 0 0 0 0 0 0 0 0 0 0 0	2 0 0 0 0 0 0 0 0 0 0 0 0 0 0 0 0 0 0 0	2 0 0 0 0 0 0 0 0 0 0 0 0 0 0 0 0 0 0 0	2 0 0 0 0 0 0 0 0 0 0 0 0 0 0 0 0 0 0 0	0 0 0 0 0 0 0 0 0 0 0 0 0 0 0 0 0 0 0	5 0 0 0 0 0 0 0 1 0 0 0 0 0 0 0 0 0 0 0	5 0 0 0 1 0 0 0 0 0 0 0 0 0 0 0 0 0
D13 D14 D15 D16 D17 D18 D19 D20 D21 D22 D23 D24 D25 D26 D27 D28 D29 D30 D31 D32 D33 D34 D35 D36	615136-305709 2015/1697 2017/2843 2018/0111 & 2018/0112 2011/2093 620784-298234 2016/1332 2014/0319 2016/2328 626483-302517 2018/232 2015/2326 2016/2153 2017/0616 2014/2472 & 2016/2424 2017/2247 620357-302662 620324-295933 2014/0823 624680-307337 2016/0803, 2016/0805 & 2014/0981 Various 2015/1405 2019/0536 2014/0799	Hethersett: North Village Hethersett: North of Grove Road (Polygon missing) Little Melton: Gibbs Close Little Melton: South of School Lane Long Stratton: Most and School Lane Long Stratton: Most and School Lane Newton Flotman: Flordon Road/Church Road Poringland: The Street, South of Stoke Road Poringland: The Street, South of Stoke Road Poringland: The Street, North of Shotsham Road Poringland: The Street, North of Shotsham Road Poringland/Caistor St Edmund: North of Heath Farm (Polygon miss Poringland/Caistor St Edmund: North of Heath Farm (Polygon miss Poringland/Caistor St Edmund: North of Heath Farm (Polygon miss Poringland/Fisidey: West of Octagon Barn, Bungay Road Stoke Holy Cross: West of Chandler Road Stoke Holy Cross: West of Chandler Road Syooner Row: Chapel Lane/Bunwell Road Swardeston: Bobbins Way Swardeston: Main Road Tasburgh: Church Road Tharston: Chequers Road (Polygon missing) Trowse: May Gurney/Keir site & Carrow Yacht Club Trowse: White Horse Lane Wymondham: South Wymondham Wymondham: West of Elm Farm, Norwich Common Wymondham: West of Elm Farm, Norwich Common Wymondham: Corperter's Barn	South_Norfolk	Near Certain Reasonably Foreseeable Near Certain More than Likely More than Likely Near Certain Reasonably Foreseeable Near Certain	C3	Residential	Dwellings	972 40 23 30 1800 1800 30 45 145 52 0 16 60 10 6 39 30 20 18 90 173 968	0 0 0 0 0 0 0 0 0 0 0 0 0 0 0 0 0 0 0	972 40 23 30 1800 180 30 45 145 52 20 16 60 10 6 16 39 30 20 18 90 173 968	0 0 0 0 0 0 0 0 0 0 0 0 0 0 0 0 0 0 0	770 0 23 15 165 12 0 45 125 52 0 16 60 10 6 16 39 30 20 18 20 185 441 124 300	93 0 3 2 20 1 0 5 15 6 0 2 7 1 1 2 5 4 2 2 2 20 53 15 36 5	1111 2 0 3 3 2 24 2 4 2 0 6 18 8 0 0 2 2 9 1 1 1 2 6 6 4 4 3 3 3 3 3 2 4 64 1 18	553 0 0 8 8 5 5 5 5 5 5 5 5 5 5 5 5 5 5 5 5	0 8 8 5 5 59 4 0 0 16 45 19 0 6 6 21 4 2 2 6 6 114 11 7 7 6 6 7 7 59 157 44 4 1107 116	0 3 3 2 2 3 2 2 0 6 6 17 7 7 0 2 8 8 1 1 1 2 2 5 5 4 3 3 2 2 3 3 2 3 6 6 1 17 4 4 2 6 6	113 36 00 0 0 33 1:1 12 72 144 77:2 144 77:2 15 88 54 13 10 14 77 2:1 18 8 54 18 55 18 55	77 2 2 1 1 1 1 1 1 1 1 1 1 1 1 1 1 1 1 1	18 36: 10 0 0 0 0 0 0 0 0 0 0 0 0 0 0 0 0 0 0	7 3 0 0 0 0 0 0 0 0 0 0 0 0 0 0 0 0 0 0	0 0 0 0 0 0 0 0 0 0 0 0 0 0 0 0 0 0 0	0 0 0 0 0 0 0 0 0 0 0 0 0 0 0 0 0 0 0	2 0 0 0 0 0 0 0 0 0 0 0 0 0 0 0 0 0 0 0	2 0 0 0 0 0 0 0 0 0 0 0 0 0 0 0 0 0 0 0	2 0 0 0 0 0 0 0 0 0 0 0 0 0 0 0 0 0 0 0	0 0 0 0 0 0 0 0 0 0 0 0 0 0 0 0 0 0 0	5 0 0 0 0 0 1 1 0 0 0 0 0 0 0 0 0 0 0 0	5 0 0 0 0 0 0 0 0 0 0 0 0 0 0 0 0 0 0 0
D13 D14 D15 D16 D17 D18 D19 D20 D21 D22 D23 D24 D25 D26 D27 D28 D29 D30 D31 D32 D33 D31 D32 D33 D33 D34 D35 D36 D37	615136-305709 2015/1697 2017/2843 2018/0111 & 2018/0112 2011/2093 620784-298234 2014/0319 2016/2388 626483-302517 2018/2232 2015/2326 2016/2153 2017/0816 2014/2472 & 2016/2424 2017/2247 620357-302662 620324-295933 2014/0823 2016/0803, 2016/0805 & 2014/0981 Various 2015/1405 2019/0536 2019/0536 2019/0536 2019/0536	Hethersett: North Village Hethersett: North of Grove Road (Polygon missing) Little Melton: Gibbs Close Little Melton: South of School Lane Long Stratton:LNGSt allocation (Polygon missing) Mulbarton: The Rosery/Long Lane Newton Flotman: Flordon Road/Church Road Poringland: The Street, South of Stoke Road Poringland: The Street, South of Stoke Road Poringland: The Street, North of Shotsham Road Poringland/ The Ridings Poringland/Caistor St Edmund: North of Heath Farm (Polygon miss Poringland/Caistor St Edmund: North of Heath Farm (Polygon miss Poringland/Caistor St Edmund: North of Heath Farm (Polygon miss Poringland/Cistor St Edmund: North of Heath Farm (Polygon miss Poringland/Sidey: West of Cotagon Barn, Bungay Road Stoke Holy Cross: West of Chandler Road Stoke Holy Cross: West of Chandler Road Syooner Row: Chapel Lane/Bunwell Road Swardeston: Bobbins Way Swardeston: Main Road Tasburgh: Church Road Tharston: Chequers Road (Polygon missing) Trowse: May Gurney/Keir site & Carrow Yacht Club Trowse: White Horse Lane Wymondham: South Wymondham Wymondham: South Wymondham Wymondham: Mest of Elm Farm, Norwich Common Wymondham: Mest of Elm Farm, Norwich Common Wymondham: Norwich Road/Spinks Lane (Polygon missing)	South_Norfolk	Near Certain Reasonably Foreseeable Near Certain More than Likely More than Likely Near Certain Reasonably Foreseeable Near Certain	C3	Residential	Dwellings	972 40 23 30 1800 180 30 45 145 52 20 16 60 10 6 16 39 30 20 18 90 173 968	0 0 0 0 0 0 0 0 0 0 0 0 0 0 0 0 0 0 0	972 40 23 30 1800 30 45 145 52 20 16 60 16 62 18 90 18 90 124 300 90 85	0 0 0 0 0 0 0 0 0 0 0 0 0 0 0 0 0 0 0	770 0 23 15 165 12 0 45 125 52 0 16 60 10 6 16 39 30 20 18 20 18 20 1441 124 300 45 85	93 0 3 2 20 1 0 5 15 6 0 2 7 1 1 2 5 4 2 2 2 20 53 15 36 5 10	1111 2 0 3 3 2 24 2 0 6 18 8 0 2 9 1 1 1 2 6 4 4 3 3 3 3 3 2 4 64 1 18 8 43 6 12	553 0 0 8 8 5 5 64 4 4 0 0 0 15 5 15 5 15 5 15 15 15 15 15 15 15 15	0 8 8 5 5 59 4 0 0 16 45 19 0 6 6 21 4 2 2 6 6 114 11 7 7 6 7 7 59 157 44 1107 16 30 0	0 3 2 2 3 2 2 0 6 6 17 7 7 0 2 8 8 1 1 1 2 2 5 5 4 3 2 2 3 2 2 3 2 3 6 6 1 17 7 4 4 2 6 6 1 1 7 4 4 2 6 6 1 1 7	113 36 0 0 0 0 3 1: 1 7: 1 44 7: 2 6: 8 8 2: 8 8 6: 8 2: 8 8 2: 8 8 6: 1 1 3 3 1: 1 5: 1 3 3 1: 1 7: 1 5: 2 1 8: 8 5: 8 5: 8 5: 8 5: 8 6: 8 7: 8 7: 8 8 6: 8 7: 8 8 6: 8 8 7: 8 8 6: 8 8 7: 8 8 6: 8 8 7: 8 8 6: 8 8 7: 8 8 6: 8 8 7: 8 8 6: 8 8 7: 8 8 6: 8 8 7: 8 8 6: 8 8 7: 8 8 8 6: 8 8 7: 8 8 8 6: 8 8 7: 8 8 8 6: 8 8 8 7: 8 8 8 6: 8 8 7: 8 8 8 6: 8 8 7: 8 8 8 6: 8 8 7: 8 8 8 6: 8 8 7: 8 8 8 6: 8 8 7: 8 8 8 6: 8 8 7: 8 8 8 6: 8 8 7: 8 8 8 6: 8 8 8 7: 8 8 8 8 6: 8 8 8 8 8 8 8 8 8 8 8 8 8 8 8 8 8 8 8	77 2 2 1 1 1 1 1 1 1 1 1 1 1 1 1 1 1 1 1	18 36: 10 0 0 0 0 0 0 0 0 0 0 0 0 0 0 0 0 0 0	7 3 0 0 0 0 0 0 0 0 0 0 0 0 0 0 0 0 0 0	0 0 0 0 0 0 0 0 0 0 0 0 0 0 0 0 0 0 0	0 0 0 0 0 0 0 0 0 0 0 0 0 0 0 0 0 0 0	2 0 0 0 0 0 0 0 0 0 0 0 0 0 0 0 0 0 0 0	2 0 0 0 0 0 0 0 0 0 0 0 0 0 0 0 0 0 0 0	2 0 0 0 0 0 0 0 0 0 0 0 0 0 0 0 0 0 0 0	0 0 0 0 0 0 0 0 0 0 0 0 0 0 0 0 0 0 0	5 0 0 0 0 0 1 1 0 0 0 0 0 0 0 0 0 0 1 1 3 3 1 1 2 0 0 1 1	5 0 0 0 0 0 0 0 0 0 0 0 0 0 0 0 0 1 1 3 3 1 1 2 0 0 1 1
D13 D14 D15 D16 D17 D18 D19 D20 D21 D22 D23 D24 D25 D26 D27 D28 D29 D30 D31 D32 D33 D34 D35 D34 D35 D36 D37 D38	615136-305709 2015/1697 2017/2843 2018/0111 & 2018/0112 2011/2093 620784-298234 2014/0319 2016/2328 626483-302517 2018/2232 2015/2326 2016/2353 2017/0247 620357-302662 620324-295933 2014/0823 624680-307337 2016/0803, 2016/0805 & 2014/0981 Various 2015/1405 2019/0536 2019/0536 2019/0536 2019/0536 2019/0536 2019/0536 2019/0536 2019/0536 2019/0536 2019/0536 2019/0536 2019/0536	Hethersett: North Village Hethersett: North of Grove Road (Polygon missing) Little Melton: Gibbs Close Little Melton: South of School Lane Long Stratton: Most and School Lane Long Stratton: Most and School Lane Newton Flotman: Flordon Road/Church Road Poringland: The Street, South of Stoke Road Poringland: The Street, South of Stoke Road Poringland: The Street, North of Shotsham Road Poringland: The Street, North of Shotsham Road Poringland/Caistor St Edmund: North of Heath Farm (Polygon miss Poringland/Caistor St Edmund: North of Heath Farm (Polygon miss Poringland/Caistor St Edmund: North of Heath Farm (Polygon miss Poringland/Fisidey: West of Octagon Barn, Bungay Road Stoke Holy Cross: West of Chandler Road Stoke Holy Cross: West of Chandler Road Syooner Row: Chapel Lane/Bunwell Road Swardeston: Bobbins Way Swardeston: Main Road Tasburgh: Church Road Tharston: Chequers Road (Polygon missing) Trowse: May Gurney/Keir site & Carrow Yacht Club Trowse: White Horse Lane Wymondham: South Wymondham Wymondham: West of Elm Farm, Norwich Common Wymondham: West of Elm Farm, Norwich Common Wymondham: Corperter's Barn	South_Norfolk	Near Certain Reasonably Foreseeable Near Certain More than Likely More than Likely Near Certain Reasonably Foreseeable Near Certain	C3	Residential	Dwellings	972 40 23 30 1800 1800 30 45 145 52 0 16 60 10 6 39 30 20 18 90 173 968	0 0 0 0 0 0 0 0 0 0 0 0 0 0 0 0 0 0 0	972 40 23 30 1800 180 30 45 145 52 20 16 60 10 6 16 39 30 20 18 90 173 968	0 0 0 0 0 0 0 0 0 0 0 0 0 0 0 0 0 0 0	770 0 23 15 165 12 0 45 125 52 0 16 60 10 6 16 39 30 20 18 20 185 441 124 300	93 0 3 2 20 1 0 5 15 6 0 2 7 1 1 2 5 4 2 2 2 20 53 15 36 5	1111 2 0 3 3 2 24 2 0 6 18 8 0 2 9 1 1 1 2 6 4 4 3 3 3 3 3 2 4 64 1 18 8 43 6 12	553 0 0 8 8 5 5 64 4 4 0 0 0 15 5 64 11 177 0 0 0 0 0 0 0 15 5 5 11 13 10 10 10 10 10 10 10 10 10 10 10 10 10	0 8 8 5 5 59 4 0 0 16 45 19 0 6 6 21 4 2 6 6 14 11 7 7 6 6 7 59 157 44 1107 16 30 0	0 3 3 2 2 3 2 2 0 6 6 17 7 7 0 2 8 8 1 1 1 2 2 5 5 4 3 3 2 2 3 3 2 3 6 6 1 17 7 4 4 2 6 6 12	113 36 00 0 0 33 1:1 12 72 144 77:2 144 77:2 15 88 54 13 10 14 77 2:1 18 8 54 18 55 18 55	77 2 2 1 1 1 1 1 1 1 1 1 1 1 1 1 1 1 1 1	18 36: 10 0 0 0 0 0 0 0 0 0 0 0 0 0 0 0 0 0 0	7 3 0 0 0 0 0 0 0 0 0 0 0 0 0 0 0 0 0 0	0 0 0 0 0 0 0 0 0 0 0 0 0 0 0 0 0 0 0	0 0 0 0 0 0 0 0 0 0 0 0 0 0 0 0 0 0 0	2 0 0 0 0 0 0 0 0 0 0 0 0 0 0 0 0 0 0 0	2 0 0 0 0 0 0 0 0 0 0 0 0 0 0 0 0 0 0 0	2 0 0 0 0 0 0 0 0 0 0 0 0 0 0 0 0 0 0 0	0 0 0 0 0 0 0 0 0 0 0 0 0 0 0 0 0 0 0	5 0 0 0 0 0 1 1 0 0 0 0 0 0 0 0 0 0 0 0	5 0 0 0 0 0 0 0 0 0 0 0 0 0 0 0 0 0 0 0
D13 D14 D15 D16 D17 D18 D19 D20 D21 D22 D23 D24 D25 D26 D27 D28 D29 D30 D31 D32 D33 D34 D35 D36 D37 D38	615136-305709 2015/1697 2017/2843 2018/0111 & 2018/0112 2011/2093 620784-298234 2011/0318 2016/2388 626483-302517 2018/0232 2014/2325 2015/2326 2016/2153 2017/0616 2014/2472 & 2016/2424 2017/2247 620357-302662 620324-295933 2014/0823 624680-307337 2016/0803, 2016/0805 & 2014/0981 Various 2015/1405 2019/0536 2014/0799 2012/1385 2016/2668 611104-301274	Hethersett: North of Grove Road (Polygon missing) Little Melton: Gibbs Close Little Melton: South of School Lane Long Stratton: NoSt allocation (Polygon missing) Mulbarton: The Rosery/Long Lane Newton Flotman: Flordon Road/Church Road Poringland: The Street, South of Stoke Road Poringland: The Street, South of Stoke Road Poringland: The Street, North of Shotsham Road Poringland: Heath Farm Poringland/Claistor St Edmund: North of Heath Farm (Polygon miss Poringland/Claistor St Edmund: North of Heath Farm (Polygon miss Poringland/Claistor St Edmund: North of Heath Farm (Polygon miss Poringland/Claistor St Edmund: North of Heath Farm (Polygon miss Stoke Holy Cross: South of Long Lane Stoke Holy Cross: South of Long Lane Stoke Holy Cross: West of Chandler Road Spooner Row: Chapel Lane/Bunwell Road Swardeston: Bobbins Way Swardeston: Main Road Tasburgh: Church Road Tharston: Chequers Road (Polygon missing) Trowse: May Gurney/Kei' site & Carrow Yacht Club Trowse: Woyderney/Kei' site & Carrow Yacht Club Trowse: White Horse Lane Wymondham: South Wymondham Wymondham: Carpenter's Barn Wymondham: Former Rugby Club, Tuttles Lane Wymondham: Norwich Road/Spinks Lane (Polygon missing) Wymondham: Sale Ground Wymondham: Friarscroft Lane	South_Norfolk	Near Certain Reasonably Foreseeable Near Certain More than Likely More than Likely Near Certain Reasonably Foreseeable Near Certain Near Certain Reasonably Foreseeable More than Likely Near Certain	C3	Residential	Dwellings	972 40 23 30 1800 1800 180 30 45 145 52 20 16 60 10 6 16 39 30 20 18 18 90 173 968 124 300 90 85	0 0 0 0 0 0 0 0 0 0 0 0 0 0 0 0 0 0 0	972 40 23 30 1800 1800 180 30 45 145 52 20 16 60 10 6 16 39 30 20 18 90 173 968 124 300 90 85	0 0 0 0 0 0 0 0 0 0 0 0 0 0 0 0 0 0 0	770 0 23 15 165 12 0 45 125 52 0 16 60 10 6 16 39 30 20 165 441 124 300 45 85 64	93 0 3 2 20 1 0 5 15 6 0 2 7 1 1 2 5 4 2 2 2 20 53 15 36 5 10 8	111	553 0 0 8 8 5 5 5 6 4 4 4 0 0 15 5 15 15 15 15 15 15 15 15 15 15 15 1	274 1 1 1 2 2 1 4 2 2 1 1 1 1 1 7 7 6 6 7 7 1 6 3 3 0 2 2 3 5 5	107 1 1 0 3 2 2 2 3 2 2 0 6 6 17 7 0 2 2 8 8 1 1 1 2 2 5 5 4 4 3 3 2 2 3 3 2 3 6 6 1 17 4 2 6 6 6 1 17 9 9 2 2	13 36 D 0 0 0 3 2 17 2 7 2 2 6 0 0 0 7 7 2 2 8 8 6(14 11 3) 2 8 8 22 8 9 22 8 1 1 55 1 3 3 1(14 12) 8 6 11 4 11 3 8 1 11 3 8 1 11 3 8 1 11 3 8 1 11 3 8 1 11 3 8 1 11 3 8 1 11 4 1 1 1 1 1 1 1 1 1 1 1 1 1 1 1 1	77 2 1 1 1 1 1 1 1 1 1 1 1 1 1 1 1 1 1 1	18 36: 0 0 0 0 0 7 111 1 7 7 79 1 8 6 6 10 10 1 1 1 1 1 1 1 1 1 1 1 1 1 1 1	7 3 0 0 0 0 0 0 0 0 0 0 0 0 0 0 0 0 0 0	0 0 0 0 0 0 0 0 0 0 0 0 0 0 0 0 0 0 0	0 0 0 0 0 0 0 0 0 0 0 0 0 0 0 0 0 0 0	2 0 0 0 0 0 0 0 0 0 0 0 0 0 0 0 0 0 0 0	2 0 0 0 0 0 0 0 0 0 0 0 0 0 0 0 0 0 0 0	2 0 0 0 0 0 0 0 0 0 0 0 0 0 0 0 0 0 0 0	0 0 0 0 0 0 0 0 0 0 0 0 0 0 0 0 0 0 0	5 0 0 0 0 0 1 1 0 0 0 0 0 0 0 0 0 0 1 1 3 3 1 1 2 0 0 1 1	5
D13 D14 D15 D16 D17 D18 D19 D20 D21 D22 D23 D24 D25 D26 D27 D28 D29 D30 D31 D32 D33 D34 D35 D36 D37 D38 D39 D39 D30 D31 D32 D33	615136-305709 2015/1697 2017/2843 2018/0111 & 2018/0112 2011/2093 620784-298234 2010/1332 2014/0319 2016/2388 6626483-302517 2018/2322 2015/2326 2015/2326 2016/2153 2017/0616 2011/2247 620357-302662 620324-295933 2014/0823 624680-307337 2016/0803, 2016/0805 & 2014/0981 Various 2015/1405 2019/0536 2014/0799 2012/1385 2016/2668 611104-301274 2011/2495	Hethersett: North of Grove Road (Polygon missing) Little Melton: Gibbs Close Little Melton: South of School Lane Long Stratton:NOS1 allocation (Polygon missing) Mulbarton: The Rosery/Long Lane Newton Flotman: Flordon Road/Church Road Poringland: The Street, South of Stoke Road Poringland: The Street, North of Shotsham Road Poringland: The Rivent, North of Shotsham Road Poringland: The Rivent, North of Shotsham Road Poringland: The Rivent, North of Shotsham Road Poringland/Road To Rivent Road Poringland/Stoke West of Cotagon Barn, Bungay Road Stoke Holy Cross: South of Long Lane Stoke Holy Cross: West of Chandler Road Spooner Row: Chapel Lane/Bunwell Road Swardeston: Main Road Tasburgh: Church Road Tharston: Chequers Road (Polygon missing) Trowse: May Gurney/Keir site & Carrow Yacht Club Trowse: White Horse Lane Wymondham: South Wymondham Wymondham: Sale Ground Wymondham: Sale Ground Wymondham: Sale Ground Wymondham: Firarscroft Lane Wymondham: Firarscroft Lane Wymondham: Land between London Road and Suton Lane	South_Norfolk	Near Certain Reasonably Foreseeable Near Certain More than Likely More than Likely Near Certain Reasonably Foreseeable Near Certain Near Certain Reasonably Foreseeable Near Certain Reasonably Foreseeable More than Likely More than Likely Mear Certain Near Certain Near Certain Near Certain Near Certain Near Certain Near Certain More than Likely More than Likely Near Certain Reasonably Foreseeable Near Certain	C3	Residential	Dwellings	972 40 23 30 1800 1800 180 30 45 145 52 16 60 10 6 16 39 30 20 18 90 173 968 124 300 90 85 64	0 0 0 0 0 0 0 0 0 0 0 0 0 0 0 0 0 0 0	972 40 23 30 1800 180 30 45 145 52 20 16 60 10 6 16 39 30 20 18 90 173 968 124 300 90 85 64	0 0 0 0 0 0 0 0 0 0 0 0 0 0 0 0 0 0 0	770 0 23 15 165 12 0 45 125 0 16 60 10 6 10 6 10 10 18 20 18 20 185 441 124 300 45 85 64	93 0 3 2 20 1 0 5 15 6 0 2 7 1 1 2 5 4 2 2 2 2 2 3 15 36 5 10 8	1111 2 0 3 3 2 24 2 0 6 18 8 0 0 2 1 1 1 2 6 6 4 3 3 3 3 3 2 4 6 6 4 1 18 4 3 6 6 12 9	553 0 0 8 8 5 5 5 6 4 4 0 0 15 5 15 15 15 15 15 15 15 15 15 15 15 1	2774 1 1 1 2 2 3 3 5 8 9 9 9	107 1 1 0 3 3 2 2 3 3 2 2 0 6 6 17 7 7 0 0 2 2 8 8 1 1 1 2 2 5 4 4 3 3 2 2 3 3 3 3 6 6 1 6 6 1 1 7 4 2 6 6 1 1 7 9 9 2 3 3 5 5 5 5 6 6 1 1 7 9 2 3 3 5 5 6 6 6 1 1 7 9 2 3 3 5 6 6 6 1 1 7 1 7 1 7 1 7 1 7 1 7 1 7 1 7	13 36 0 0 0 0 3 1 1 2 7 2 7 7 11 11 11 3	77 22 11 11 11 11 11 11 11 11 11 11 11 11	18 36: 10 0 0 0 0 7 111 17 7 799 18 6 6 0 0 0 3 211 15 5 600 16 8 8 8 8 8 8 8 8 8 8 8 8 8 8 8 8 8 8 8	7 3 0 0 0 0 0 0 0 0 0 0 0 0 0 0 0 0 0 0	0 0 0 0 0 0 0 0 0 0 0 0 0 0 0 0 0 0 0	0 0 0 0 0 0 0 0 0 0 0 0 0 0 0 0 0 0 0	2 0 0 0 0 0 0 0 0 0 0 0 0 0 0 0 0 0 0 0	2 0 0 0 0 0 0 0 0 0 0 0 0 0 0 0 0 0 0 0	2 0 0 0 0 0 0 0 0 0 0 0 0 0 0 0 0 0 0 0	0 0 0 0 0 0 0 0 0 0 0 0 0 0 0 0 0 0 0	5 0 0 0 1 0 0 0 0 0 0 0 0 0 0 0 0 0	5 0 0 0 0 0 1 1 0 0 0 0 0 0 0 0 0 0 0 1 1 3 3 1 1 2 0 0 1 1 0 0 0 0 0 0 0 0 0 0 0 0 0
D13 D14 D15 D16 D17 D18 D19 D20 D21 D22 D23 D24 D25 D26 D27 D28 D29 D30 D31 D32 D33 D34 D35 D36 D37 D38 D39 D40 D41	615136-305709 2015/1697 2017/2843 2018/0111 & 2018/0112 2011/2013 620784-298234 2011/0319 2016/2388 626483-302517 2018/0232 2014/0319 2016/2388 626483-302517 2018/2232 2015/2326 2016/2153 2017/0616 2014/2472 & 2016/2424 2017/2247 620357-302662 620324-295933 2014/0823 624680-307337 2016/0803, 2016/0805 & 2014/0981 Various 2015/1405 2019/0536 2014/0799 2012/1385 2016/2668 611104-301274 2011/2495 Micro Windfall	Hethersett: North of Grove Road (Polygon missing) Little Melton: Gibbs Close Little Melton: South of School Lane Long Stratton:NOSt allocation (Polygon missing) Mulbarton: The Rosery/Long Lane Newton Flotman: Flordon Road/Church Road Poringland: The Street, South of Stoke Road Poringland: The Street, North of Shotsham Road Poringland: The Street, North of Shotsham Road Poringland: The Ridings Poringland/Claistor St Edmund: North of Heath Farm Poringland/Claistor St Edmund: North of Heath Farm (Polygon miss Poringland/Sibley: West of Octagon Barn, Bungay Road Stoke Holy Cross: West of Chadler Road Stoke Holy Cross: West of Chadler Road Syoaner Row: Chapel Lane/Bunwell Road Swardeston: Bobbins Way Swardeston: Bobbins Way Swardeston: Bobbins Way Swardeston: Main Road Tasburgh: Church Road Tharston: Chequers Road (Polygon missing) Trowse: May Gurney/Kei' site & Carrow Yacht Club Trowse: Way Gurney/Kei' site & Carrow Yacht Club Trowse: White Horse Lane Wymondham: South Wymondham Wymondham: Gromer Rugby Club, Tuttles Lane Wymondham: Former Rugby Club, Tuttles Lane Wymondham: Norwich Road/Spinks Lane (Polygon missing) Wymondham: Farscroft Lane Wymondham: Land between London Road and Suton Lane SN NPA sites of 1 to 9 units with pp at 31 March 2019 (discounted) South Norfolik NPA Windfall assumption	South_Norfolk	Near Certain Reasonably Foreseeable Near Certain More than Likely More than Likely More than Likely Near Certain Reasonably Foreseeable Near Certain Near Certain Reasonably Foreseeable More than Likely Near Certain	C3	Residential	Dwellings	972 40 23 30 1800 1800 180 30 45 52 20 16 60 10 6 16 39 30 20 18 8 90 173 968 124 300 90 85 64 14 335 64	0 0 0 0 0 0 0 0 0 0 0 0 0 0 0 0 0 0 0	972 40 23 30 1800 1800 180 30 45 145 52 20 16 60 10 6 16 39 30 20 173 968 124 300 90 85 64 14 335 64	0 0 0 0 0 0 0 0 0 0 0 0 0 0 0 0 0 0 0	770 0 23 15 165 12 0 45 125 52 0 16 60 10 6 16 39 30 20 165 441 124 300 45 45 41 41 45 45 41 45 41 45 41 45 45	93 0 3 2 20 1 0 5 15 6 0 2 7 1 1 2 5 4 2 2 2 20 53 15 36 5 10 8	111	553 0 0 8 8 5 5 6 4 4 0 0 15 5 14 1 17 7 7 7 6 6 7 7 7 7 6 6 7 7 7 7 6 6 7 7 7 7 5 6 7 8 1 1 1 1 1 1 1 1 1 1 1 1 1 1 1 1 1 1	274 1 1 1 2 2 1 4 2 2 6 6 1 1 4 1 1 1 7 7 6 6 7 7 5 9 1 1 5 7 1 6 3 3 0 2 2 3 5 8 9 8 8 2 4 4 6 1 5 5 9 8 9 8 8 2 4 4 6	107 1 1 0 3 2 2 3 2 2 0 0 6 6 17 7 0 2 2 8 8 1 1 1 2 2 5 5 4 4 3 2 2 3 2 2 3 2 2 3 2 2 3 2 3 2 3 2	13 36 D 0 0 0 3 3 11 2 72 44 77 44 77 8 8 66 11 3 2 8 8 22 8 8 9 22 8 8 9 24 8 9 25 8 8 66 11 5 5 1 3 3 11 3 3 9 3 3 11 4 4 14 7 5 2 1 8 5 5 4 4 14 7 2 2 4 4 7 7 9 3 7 7 11 14 111 9 6 6	77 2 2 1 1 1 1 1 1 1 1 1 1 1 1 1 1 1 1 1	18 36: 0 0 0 0 0 7 111 1 7 7 7 19 8 6 6 0 0 0 0 33 211 5 5 600 6 8 8 7 29 9 8 5 5 25 5 5 5 1 4: 3 2 1 4 4 40 8 8 30 8 1 7 7 6 2 5 7 6 2 6 7 6 2 7 7 6 2 7 6 2 7 6 2 7 6 2 7 7 6 2 7 7 6 2 7 6 2 7 6 2 7 7 6 2 7 7 6 2 7 6 2 7 6 2 7 7 6 2 7 7 6 2 7 6 2 7 6 2 7 7 6 2 7 7 6 2 7 6 2 7 7 6 2 7 7 6 2 7 7 6 2 7 6 2 7 7 6 2 7 7 6 2 7 6 2 7 7 6 2 7 7 6 2 7 7 6 2 7 6 2 7 7 7 7	7 3 0 0 0 0 0 0 0 0 0 0 0 0 0 0 0 0 0 0	0 0 0 0 0 0 0 0 0 0 0 0 0 0 0 0 0 0 0	0 0 0 0 0 0 0 0 0 0 0 0 0 0 0 0 0 0 0	2 0 0 0 0 0 0 0 0 0 0 0 0 0 0 0 0 0 0 0	2 0 0 0 0 0 0 0 0 0 0 0 0 0 0 0 0 0 0 0	2 0 0 0 0 0 0 0 0 0 0 0 0 0 0 0 0 0 0 0	0 0 0 0 0 0 0 0 0 0 0 0 0 0 0 0 0 0 0	5 0 0 0 1 0 0 0 0 0 0 0 0 0 0 0 0 0	5
D13 D14 D15 D16 D17 D18 D19 D20 D21 D22 D23 D24 D25 D26 D27 D28 D29 D30 D31 D32 D33 D34 D35 D36 D37 D38 D39 D40 D41 D41 D42 D43	615136-305709 2015/1697 2017/2843 2018/0111 & 2018/0112 2011/2093 620784-298234 2014/0319 2016/2328 626483-302517 2018/2232 2015/2326 2016/2452 2017/2472 & 2016/2424 2017/2477 620357-302662 620324-295933 2014/0823 624680-307337 2016/0803, 2016/0805 & 2014/0981 Various 2015/1405 2019/0536 2014/0799 2012/1385 2016/2668 611104-301274 2014/2495	Hethersett: North of Grove Road (Polygon missing) Little Melton: Gibbs Close Little Melton: South of School Lane Long Stratton: NoSt allocation (Polygon missing) Mulbarton: The Rosery/Long Lane Newton Flotman: Flordon Road/Church Road Poringland: The Street, South of Stoke Road Poringland: The Street, South of Stoke Road Poringland: Health Farm Poringland: The Street, North of Shotsham Road Poringland: Clastor St Edmund: North of Heath Farm (Polygon miss Poringland/Clastor St Edmund: North of Heath Farm (Polygon miss Poringland/Clastor St Edmund: North of Heath Farm (Polygon miss Stoke Holy Cross: South of Long Lane Stoke Holy Cross: Wast of Octagon Barn, Bungay Road Stoke Holy Cross: Wast of Chandler Road Spooner Row: Chapel Lane/Bunwell Road Swardeston: Bobbins Way Swardeston: Bobbins Way Swardeston: Main Road Tasburgh: Church Road Tharston: Chequers Road (Polygon missing) Trowse: White Horse Lane Wymondham: South Wymondham Wymondham: South Wymondham Wymondham: Carpenter's Barn Wymondham: Carpenter's Barn Wymondham: Triarscroft Lane Wymondham: Friarscroft Lane Wymondham: Land between London Road and Suton Lane SN NPA sites of 1 to 9 units with pp at 31 March 2019 (discounted)	South_Norfolk	Near Certain Reasonably Foreseeable Near Certain More than Likely More than Likely More than Likely Near Certain Reasonably Foreseeable Near Certain Near Certain Reasonably Foreseeable More than Likely Near Certain	C3	Residential	Dwellings	972 40 23 30 1800 1800 180 30 45 145 52 20 16 60 10 6 16 39 30 20 18 90 173 968 124 300 90 85 64	0 0 0 0 0 0 0 0 0 0 0 0 0 0 0 0 0 0 0	972 40 23 30 1800 1800 1800 180 30 45 145 52 20 16 60 10 6 16 39 20 18 90 173 968 124 300 90 85 64	0 0 0 0 0 0 0 0 0 0 0 0 0 0 0 0 0 0 0	770 0 23 15 165 12 0 45 125 52 0 16 60 10 6 16 39 20 18 20 185 441 124 300 45 45 45 46 41 42 50 41	93 0 3 2 20 1 0 5 15 6 0 2 7 1 1 2 5 4 2 2 2 2 0 53 15 36 5 10 8 8 2 30 2 8	1111 2 0 3 3 2 24 2 0 6 18 8 0 0 2 9 1 1 1 2 6 4 3 3 3 3 3 2 4 64 1 18 43 6 12 9 9 9 9 9 9 9 9 9 9 9 9 9 9 9 9 9 9 9	553 0 0 8 8 5 5 5 5 5 5 5 5 5 5 5 5 5 5 5 5	2774 1 1 1 2 2 3 3 5 8 9 8 2 4 4 6 1 1 1 1 2 7 5 9	107 1 1 0 3 3 2 2 3 2 0 6 6 17 7 0 0 2 8 8 1 1 1 2 2 5 4 4 3 3 2 2 3 3 3 6 6 1 17 4 2 6 6 6 12 9 9 2 2 3 5 3 2 3 3 5 3 2 3 3 5 3 2 18 4 4 4 4 4 4 4 4 4 4 4 4 4 4 4 4 4 4	13 36 0 0 0 3 3 11 2 7 2 44 77 44 77 8 61 8 22 8 8 61 8 22 8 8 22 8 8 61 8 22 8 8 22 8 2	77 2 3 4 4 4 4 1 1 1 1 1 1 1 1 1 1 1 1 1 1 1	18 36: 10 0 0 0 0 7 111 17 7 799 18 6 6 0 0 0 3 211 15 5 600 5 25 10 0 0 6 8 8 8 8 8 8 8 8 8 8 8 8 8 8 8 8	7 3 0 0 0 0 0 0 0 0 0 0 0 0 0 0 0 0 0 0	0 0 0 0 0 0 0 0 0 0 0 0 0 0 0 0 0 0 0	0 0 0 0 0 0 0 0 0 0 0 0 0 0 0 0 0 0 0	2 0 0 0 0 0 0 0 0 0 0 0 0 0 0 0 0 0 0 0	2 0 0 0 0 0 0 0 0 0 0 0 0 0 0 0 0 0 0 0	2 0 0 0 0 0 0 0 0 0 0 0 0 0 0 0 0 0 0 0	0 0 0 0 0 0 0 0 0 0 0 0 0 0 0 0 0 0 0	5 0 0 0 1 0 0 0 0 0 0 0 0 0 0 0 0 0	5

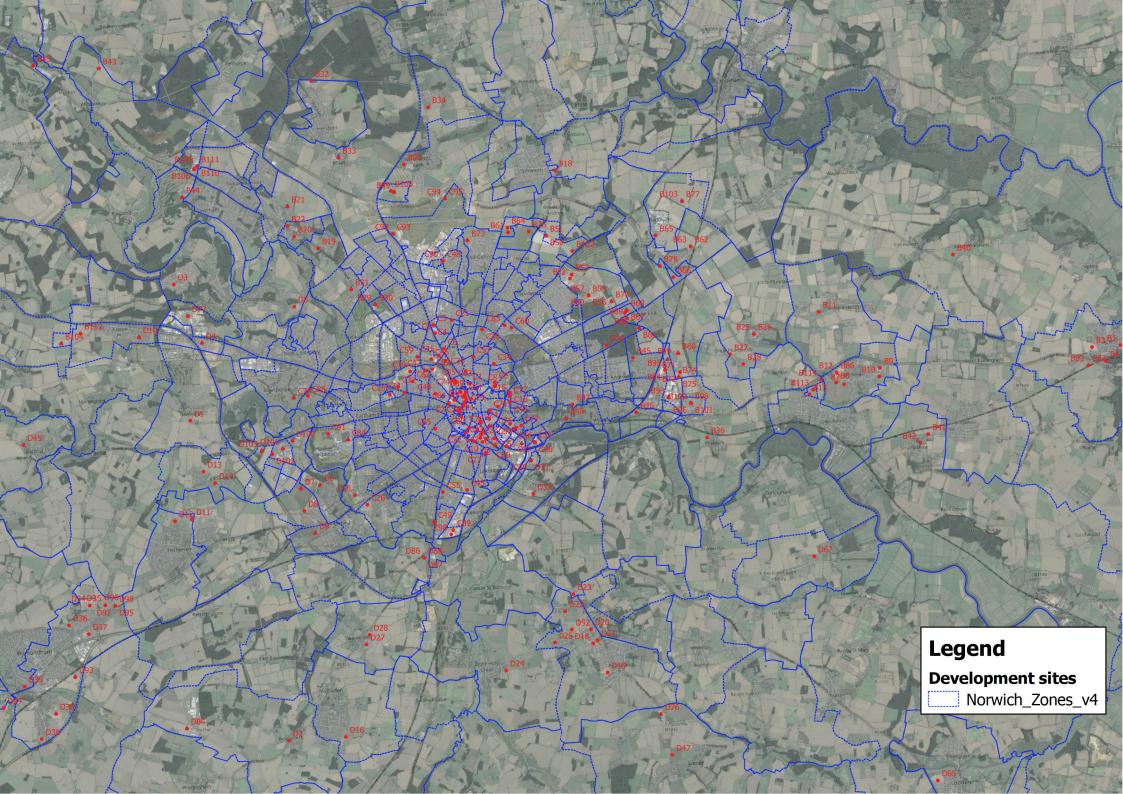
D46	2017/0100	Barnham Broom: Rush Green Road, Bell Road	South Norfolk Near Certain	C3	Residential	Dwellings	24	0	24	0	24	3	3	8	9	3	4	11	7	11	0	0	0	0	0	0	0	0	0
D47	2014/2041	Brooke: High Green Farm	South_Norfolk Near Certain	C3	Residential	Dwellings	11	0	11	0	11	1	2	4	4	2	2	5	3	5	0	0	0	0	0	0	0	0	0
D48	2016/0482	Dickleburgh: Langmere Road	South_Norfolk Near Certain	C3	Residential	Dwellings	14	0	14	0	14	2	2	5	5	2	2	7	4	7	0	0	0	0	0	0	0	0	0
D49	2018/0980	Dickleburgh: west of Norwich Road	South Norfolk More than Likely	C3	Residential		22	0	22	0	22	3	3	7	8	3	3	10	6	10	0	0	0	0	0	0	-	0	0
D50	612796-279979	Diss: North of Vinces Road (DIS1)	South_Norfolk More than Likely	C3	Residential	Dwellings	35	0	35	0	35	4	5	12	12	5	5	17	10	17	0	0	0	0	0	0	-	0	0
D30	012/70-2/77/7	DISS. NOTHER VINCES ROBU (DIST)	Journal Indian Elkery		Residential	Dwellings							'		12		J			17	U	0	U	U	U	0		-	-0
D51	2016/1566	Diss: Frenze Hall Lane (DIS4)	South_Norfolk Near Certain	C3	Residential	Dwellings	97	0	97	0	97	12	14	32	35	13	14	46	27	46	0	0	0	0	0	0	1	1	0
D52	611371-279423	Diss: South of Park Road (DIS2)	South Norfolk Hypothetical	C3	Residential	Dwellings	15	0	15	0	0	0	0	0	0	0	0	0	0	0	0	0	0	0	0	0	0	0	0
D53	611522-279565	Diss: Former Hamlins Factory Site (DIS6)	South Norfolk Hypothetical	C3	Residential	Dwellings	13	0	13	0	0	0	0	0	0	0	0	0	0	0	0	0	0	0	0	0	0	0	0
D54	611389-279536	Diss: Former Feather Factory Site (DIS7)	South Norfolk Hypothetical	C3	Residential	Dwellings	17	0	17	0	0	0	0	0	0	0	0	0	0	0	0	0	0	0	0	0		0	0
	2018/0121	Ditchingham: Tunney's Lane Field	South_Norfolk Near Certain	C3	Residential	Dwellings	24	0	24	0	24	3	3	8	9	3	4	11	7	11	0	0	0	0	0	0	-	0	0
	2018/1317	Earsham: Lodge Field	South_Norfolk Near Certain	C3	Residential	Dwellings	16	0	16	0	16	2	2	5	6	2	2	8	5	8	0	0	0	0	0	0		0	0
D57	2019/1013	Gillingham: Norwich Road	South Norfolk Near Certain	C3	Residential	Dwellings	22	0	22	0	22	2	2	7	0	2	2	10	4	10	0	0	0	0	0	0	- U	0	0
D58	2015/2536	Great Moulton: High Green	South Norfolk Near Certain	C3	Residential		7	0	7	0	7	1	1	2	2	1	1	2	2	2	0	0	0	0	0	0	-0	0	0
D59	2011/0026 & 2018/0092	Hales: former workshop, Yarmouth Road (polygon missing)	South_Norfolk Near Certain	C3	Residential	Dwellings	12	0	12	0	12	1	1	4	4	2	2	6	2	6	0	0	0	0	0	0	0	0	0
	2018/1934		South_Norfolk Near Certain	C3	Residential		20	0	20	0	20	1	3	7	7	2	2	10	6	10	0	0	0	0	0	0		0	0
		Hales: North of Yarmouth Road				Dwellings						2	- v	13	1	3	3		11		Ü	0	_	Ü		v	ŭ		0
D61	624513-282815	Harleston: Spirkett's Lane/Limes Close	South_Norfolk More than Likely	C3	Residential	Dwellings	95	0	95	0	40	5	6		14	6	6	19		19	0	0	0	0	0	0	ŭ	0	0
D62	2017/0099	Harleston: Former Howard Rotavator Works, Mendham Lane	South_Norfolk Near Certain	C3	Residential	Dwellings	35	0	35	0	35	4	5	12	12	5	5	17	10	17	0	0	0	0	0	0	-	0	0
D63	1998/1119	Harleston: Cranes Meadow	South_Norfolk Near Certain	C3	Residential	Dwellings	9	0	9	0	9	1	1	3	3	1	1	4	3	4	0	0	0	0	0	0		0	U
D64	2019/0864	Hempnall: off Bungay Road, west of Roland Drive	South_Norfolk Near Certain	C3	Residential	Dwellings	23	0	23	0	23	3	3	8	8	3	3	11	7	11	0	0	0	0	0	0		0	0
D65	2016/0853	Loddon: land north of George Lane	South_Norfolk More than Likely	C3	Residential	Dwellings	126	0	126	0	76	9	11	25	27	11	11	36	22	36	0	0	0	0	0	0		0	0
D66	2018/0598	Pulham Market: Sycamore Farm, Tattlepot Road	South_Norfolk Near Certain	C3	Residential	Dwellings	10	0	10	0	10	1	1	3	4	1	1	5	3	5	0	0	0	0	0	0		0	0
D67	2017/1649	Rockland St Mary: off Bee Orchid Way	South_Norfolk Near Certain	C3	Residential	Dwellings	21	0	21	0	21	3	3	7	7	3	3	10	6	10	0	0	0	0	0	0		0	0
D68	610812-279840	Roydon: Denmark Lane (DIS3)	South_Norfolk Near Certain	C3	Residential	Dwellings	42	0	42	0	42	5	6	14	15	6	6	20	12	20	0	0	0	0	0	0	0	0	0
D69	615387-279251	Scole: Old Norwich Road	South_Norfolk Reasonably Foreseeable	C3	Residential	Dwellings	15	0	15	0	0	0	0	0	0	0	0	0	0	0	0	0	0	0	0	0	0	0	0
D70	2019/0956	Scole: West of Norwich Road	South_Norfolk Near Certain	C3	Residential	Dwellings	18	0	18	0	18	2	3	6	6	2	3	9	5	9	0	0	0	0	0	0	0	0	0
D71	2017/0225	Tacolneston: Land adj. The Fields	South_Norfolk Near Certain	C3	Residential	Dwellings	21	0	21	0	21	3	3	7	7	3	3	10	6	10	0	0	0	0	0	0	0	0	0
D72	2017/2302	Thurlton: Beccles Road, west of College Road	South_Norfolk Near Certain	C3	Residential	Dwellings	25	0	25	0	25	3	4	8	9	3	4	12	7	12	0	0	0	0	0	0	0	0	0
D73	629224-294211	Woodton: rear of Georges House, The Street	South_Norfolk Near Certain	C3	Residential	Dwellings	22	0	22	0	22	3	3	7	8	3	3	10	6	10	0	0	0	0	0	0	0	0	0
D74	Micro	SN Rural sites of 1 to 9 units with pp at 31 March 2019 (discounted)	South_Norfolk Near Certain	C3	Residential	Dwellings	395	0	395	0	395	48	57	130	141	55	58	188	112	188	2	1	1	1	1	1	3	2	2
D75	Windfall	South Norfolk Rural Area Windfall Assumption	South_Norfolk Reasonably Foreseeable	C3	Residential	Dwellings	262	0	262	0	230	28	33	76	82	32	34	110	65	109	1	1	1	1	1	0	2	1	1
D76	628184-300537	Brooke (BKE3) 4.8ha, B1, B2, B8, mostly developed	South Norfolk Reasonably Foreseeable	B1,B2,B8	Mixed Business		5000	80	0	13	0	3	1	0	0	1	2	3	2	3	0	0	0	0	0	0	0	0	0
	615483-311208	Costessey, Longwater (COS3) 13.3ha, B1, B2, B8	South Norfolk Reasonably Foreseeable	B1.B2.B8	Mixed Business		133000	2128	0	340	0	74	21	8	13	25	66	87	47	74	7	3	1	4	4	1	11	8	3
D78	612774-279548	Diss (DIS8), 2.89ha B1 employment uses	South Norfolk Reasonably Foreseeable	B1	Business	SQM	28900	257	0	41	0	17	2	1	1	4	14	19	6	15	0	0	0	0	0	0		0	0
	613041-280105	Diss (DIS9), 4.22ha, B2, B8 employment uses	South Norfolk Reasonably Foreseeable	B2.B8	Mixed Business		42200	291	0	47	0	2	2	0	0	2	3	3	3	4	1	0	0	1	1	0	ŭ	1	0
D80	613030-279885	Diss (DIS10), 3.7ha, B1, B2, B8	South_Norfolk Reasonably Foreseeable	B1.B2.B8	Mixed Business		37000	592	0	95	0	21	6	2	4	7	18	24	13	21	2	1	0	1	1	0		2	1
D81	624778-283864	Harleston (HAR5), 1.23 ha, mixed use B1, small scale foodstore (A1	South_Norfolk Hypothetical	B1.A1	Mixed Business		12300	164	0	26	0	11	15	17	7	15	18	18	29	35	0	0	0	0	0	0		0	0
D82	624618-282753	Harleston (HAR6), 1.6ha, B1 and B2	South_Norfolk Reasonably Foreseeable	B1,R1	Mixed Business		16000	158	0	25	0	2	1 1	0	0	1 1	3	2	27	4	0	0	0	0	0	0	ŭ	0	0
	624882-282572	Harleston (HAR7), 4ha, B1, B2, B8	South_Norfolk Reasonably Foreseeable	B1.B2.B8	Mixed Business		40000	640	0	102	0	22	6	3	4	8	20	26	14	22	2	1	0	1	1	0		2	1
	615457-300148	Hethel (HETHEL2) 20ha, advanced engineering and technology bas	South_Norfolk Reasonably Foreseeable	B1,B2	Mixed Business		200000	1975	0	316	0	39	14	5	4	16	41	43	30	46	1	1	1	1	1	0		2	-
D85	603328-302299		- ,	B1,B2,B8	Mixed Business		2240	36	0	36	0	0	14	1	1	2	7	9	JU F	-10	1	0	0	0	0	0		1	0
D85	2017/2794	Hingham (HIN2), 2.24ha, B1, B2, B8 Keswick (KES2), 4ha, B1 business park		B1,B2,B8	Business	SQM	9400	84	0	13	0	8	2	0	1	3	4		2	8	0	0	0	0	0	0		0	0
	2017/2794	Keswick (KES2), 4ha, B1 business park Keswick (KES2), 4ha, B1 business park	South_Norfolk More than Likely South Norfolk More than Likely	B1	Business	SQM	9400	84	0	13	0	6	1	0	0	1	4	6	2	5	0	0	0	0	0	0	ŭ	0	0
									0		0	0			0	1			2	5	0	0		0		0	0		0
D88	2017/2794	Keswick (KES2), 4ha, B1 business park	South_Norfolk More than Likely	B1	Business	SQM	9402	84	0	13	0	6		0	U	1	4	6	2	5	0	0	0	0	0	v	Ü	0	0
D89	637040-297898	Loddon (LOD2 - Little Money Road), 1.1ha, B1, B2, B8	South_Norfolk More than Likely	B1,B2	Mixed Business		11000	109	0	17	0	10	1	0	U	1	2	12	2	3	0	0	0	0	0	0	-	0	U
D90	636692-297875	Loddon (LOD3 - Beccles Road), 1.84ha, B1, B2, B8	South_Norfolk More than Likely	B1,B2,B8	Mixed Business		18400	294	U	47	U	10	3	1	2	4	9	12	6	10	1	U 1	0	1	1	0	-	1	U
D91	2018/2732	Long Stratton AAP (LNGS2 - Tharston Industrial Estate) 2.5ha	South_Norfolk More than Likely	B1,B2,B8	Mixed Business		22000	352	0	56	0	12	4	ı	2	4	11	14	8	12	ı	1	0	1	- 1	0		1	U
D92	625795-302802	Poringland (POR3), 4.3ha, B1 business park	South_Norfolk Reasonably Foreseeable	B1,B2,B8	Mixed Business		43000	688	0	110	0	24	/	3	4	8	21	28	15	24	2	1	0	1	11	0		2	1
D93	612459-301527	Wymondham AAP (WYM5) Browick Road	South_Norfolk Reasonably Foreseeable	B1,B2,B8	Mixed Business		150000	2400	0	384	0	83	24	9	15	29	74	98	53	84	8	4	2	5	5	2		9	3
D94	610543-300701	Wymondham AAP (WYM6) Chestnut Drive Business Park	South_Norfolk Reasonably Foreseeable	B1,B2,B8	Mixed Business		50000	800	0	128	0	28	8	3	5	10	25	33	18	28	3	1	1	2	2	1		3	1
D95	2017/2924	Wymondham AAP (WYM7) Elm Farm Business Park (1.48ha)	South_Norfolk Reasonably Foreseeable	B1	Business	SQM	2309	21	0	21	0	9	1	0	1	2	7	9	3	7	0	0	0	0	0	0		0	0
D96	0	Wymondham AAP (WYM7) Elm Farm Business Park (1.48ha)	South_Norfolk Reasonably Foreseeable	B2	Industrial	SQM	298	3	0	3	0	1	0	0	0	0	1	1	1	1	0	0	0	0	0	0		0	0
D97	0	Wymondham AAP (WYM7) Elm Farm Business Park (1.48ha)	South_Norfolk Reasonably Foreseeable	B8	Warehouse	SQM	298	1	0	1	0	0	0	0	0	0	0	0	0	0	0	0	0	0	0	0	0	0	0
D98	0	Wymondham AAP (WYM7) Elm Farm Business Park (1.48ha)	South_Norfolk Reasonably Foreseeable	D1	Leisure	SQM	379	2	0	2	0	0	0	0	0	0	0	0	0	0	0	0	0	0	0	0	0	0	0
	611389-279536	Diss (DIS7), 2.21ha, non food retail, leisure (D2), offices (A2 only)	South_Norfolk Reasonably Foreseeable	D2,A2	Mixed Business		22100	152	0	24	0	6	5	12	4	5	13	10	11	25	0	0	0	0	0	0		0	0
D100	2012_1477E	Norwich Research Park North East site	South_Norfolk Near Certain	B1b	R&D	SQM	24610	197	0	14	0	6	1	0	0	1	5	7	2	5	0	0	0	0	0	0	0	0	0
D101	2012_1477W	Norwich Research Park North West site	South_Norfolk Near Certain	B1b	R&D	SQM	43640	349	0	271	0	113	16	7	9	23	90	122	40	96	1	1	1	1	1	1	2	1	1
D102	2012 10005	Name with Dancards Dark Courts Foot site	Could Norfell Non Cort	D1h	Do D	1400	F/00F	45.4	0	425		100	2/	10	15	20	1.45	107	//	155	2	1	1	2	1	1	2	2	2
D102	2012_1880E	Norwich Research Park South East site	South_Norfolk Near Certain	B1b	R&D	SQM	56805	454	U	435	U	182	26	10	15	38	145	197	64	155	2	1	1	2	- 1		3	2	2
D103	2012_1880W	Norwich Research Park South West site	South Norfolk Near Certain	B1b	R&D	SQM	47580	381	0	0	0	0	0	0	0	0	0	0	0	0	0	0	n	0	0	0	0	0	0
D103	ZU1Z_100UVV	INDI WICH RESEARCH PAIK SOUTH WEST SITE	SOULIT_NOTION Near Certain	BID	K&D	SUM	4/380	381	U	U	U	U	"	U	"	U	"	U	U	U	U	U	U	U	U	U	U	U	U
•		 	•																										

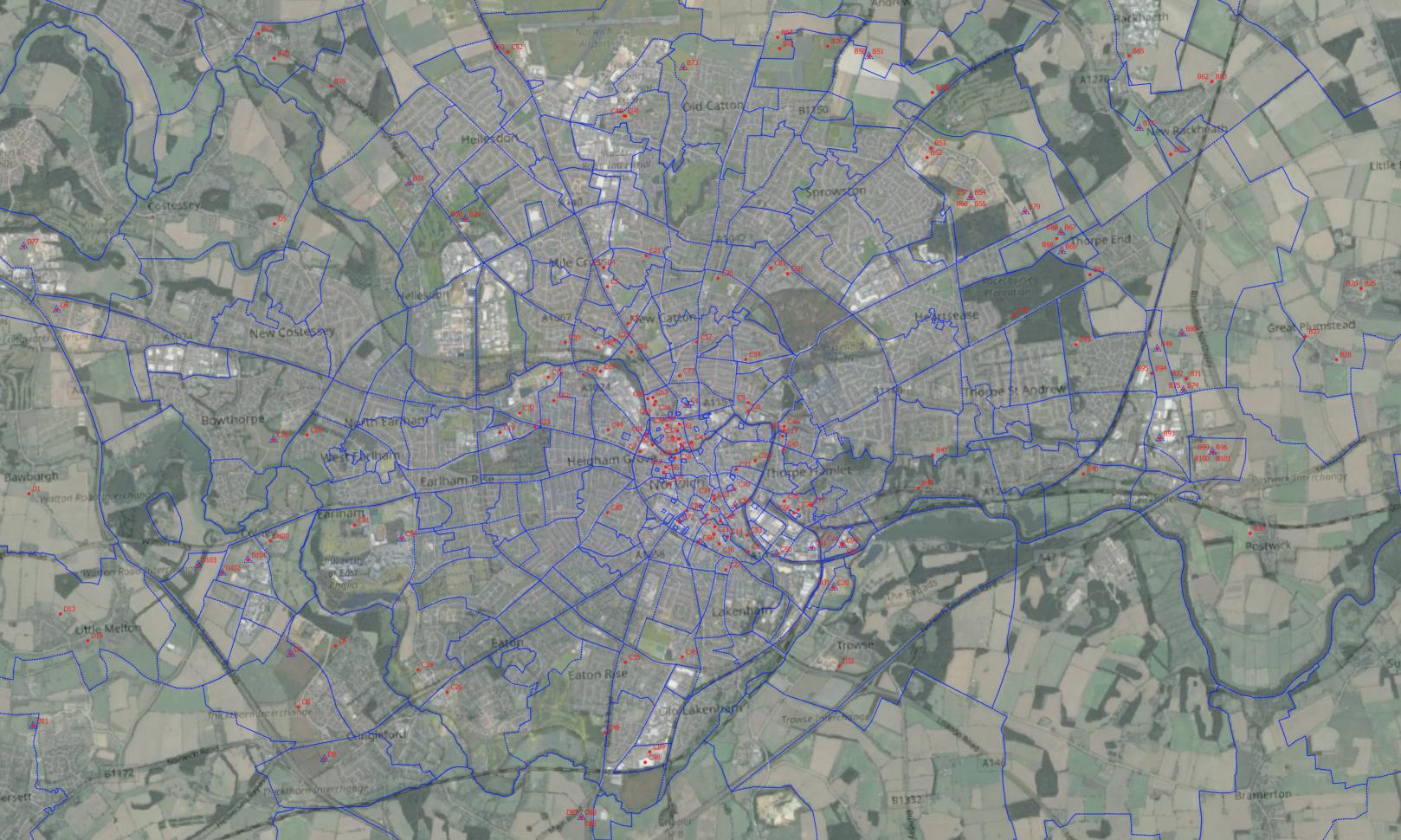
																Light Veh	icles - Cars	and LGVs								HGVs			
													13	14	15	16	2040	18	19		21	22	23	24	25	26 2040		28	
													00.00.00.00	Arrivals	17.00 19.00		Departures		08-00 00-00	Total	17.00 10.00	00.00.00.00	Arrivals	17.00 10.00		Departures		28-00-00-00-1	Total 0:00-16:00 17:00-
Model										TatalDavell /		2040Dwell	08:00-09:00	10:00-16:00	17:00-18:00	08:00-09:00	10:00-16:00	17:00-18:00	08:00-09:00	10:00-16:00	17:00-18:00	08:00-09:00	10:00-16:00	17:00-18:00	38:00-09:00	10:00-16:00	17:00-18:00 0	3:00-09:00 10	7:00-16:00 17:00-
Model Reference	Application Number	Site Name	District	Uncertainty	Landuse	Site Type	Unit	Total Size	Total Jobs	TotalDwell / Beds / Area	2040Jobs	/ Beds / Sqm	AM	IP	PM	AM	IP	PM	AM	IP	PM	AM	IP	PM	AM	IP	PM	AM	IP PI
A1	3PL/2017/0996/O	Attleborough Sue (emp)	Breckland	Near Certain	A1	Retail	SQM	2600	173	0	173	0	115	184	227	91	185	207	206	370	434	1	1	1	1	1	1	2	2 :
A2	3PL/2017/0996/O	Attleborough Sue (emp)	Breckland	Near Certain	A2	Financial	SQM	1400	88	0	88	0	37	5	2	3	8	29	40	13	31	0	0	0	0	0	0	1	0 (
A3	3PL/2017/0996/O	Attleborough Sue (emp)	Breckland	Near Certain	D1	Leisure	SQM	2100	8	0	8	0	0	1	0	0	1	0	0	2	0	0	0	0	0	0	0	0	0 (
A4	3PL/2017/0996/O	Attleborough Sue (res)	Breckland	Near Certain	C3	Residential	Dwellings	4000	0	4000	0	4000	484	577	1316	1424	555	588	1908	1132	1904	16	12	12	12	12	8	28	24 2
A5 A6	3PL/2015/0546/O 3PL/2012/0958/H	Former Grampian Food Site Land at London Road	Breckland Breckland	Near Certain Near Certain	C3	Residential Residential	Dwellings Dwellings	165 375	0	165 375	0	165 375	20 45	24 54	54 123	59 134	23 52	24 55	79 179	47 106	79 179	1	0	0	0	0	0	1 3	1 1
A7	3PL/2017/1615/D	Land North of Norwich Road	Breckland	Near Certain	C3	Residential	Dwellings	327	0	327	0	327	40	47	108	116	45	48	156	93	156	1	1	1	1	1	1	2	2 2
A8 A9	3PL/2016/0325/F 3PL/2016/1454/H	Land at Haverscroft House Farm Former Malthouse	Breckland Breckland	Near Certain Near Certain	C3	Residential Residential	Dwellings Dwellings	200 127	0	200 127	0	200 127	24 15	29 18	66 42	71 45	28 18	29 19	95 61	57 36	95 60	1	0	0	0	0	0	1	1 1
A10 A11	3PL/2017/0563/O 3PL/2015/1487/O	Westfield Road Land off Swanton Road	Breckland Breckland	Near Certain Near Certain	C3	Residential Residential	Dwellings Dwellings	100 216	0	100 216	0	100 216	12 26	14 31	33 71	36 77	14 30	15 32	48 103	28 61	48 103	0	0	0	0	0	0	1 2	1 1
	3PL/2016/1397/F	Land at Greenfields Road	Breckland Breckland	Near Certain Near Certain	C3 C3	Residential Residential	Dwellings	279 130	0	279 130	0	279 130	34 16	40 19	92 43	99 46	39 18	41 19	133 62	79 37	133 62	1	1 0	1	1	1	1	2	2 1
A14	3PL/2015/1155/0 3PL/2015/0917/0	Land off Sporle Road Norwich Road, Swaffham	Breckland	Near Certain	C3	Residential	Dwellings Dwellings	185	0	185	0	185	22	27	61	66	26	27	88	52	88	1	1	1	1	1	0	1	1
A16	3PL/2017/1487/O 3PL/2017/1487/O	Land to the West of Brandon Road Land to the West of Brandon Road	Breckland Breckland	Near Certain Near Certain	A1 C2	Retail Residential	SQM Beds	650 104	43 21	0 104	43 0	0	29 0	46 0	57 0	23 0	46 0	52 0	52 0	92 0	109	0	0	0	0	0	0	0	0 0
A17 A18	3PL/2017/1487/O 3PL/2019/0270/D	Land to the West of Brandon Road Land to the north of Norwich Road Swaffham	Breckland Breckland	Near Certain Near Certain	C3	Residential Residential	Dwellings Dwellings	160 165	0	160 165	0	160 165	19 20	23 24	53 54	57 59	22 23	24 24	76 79	45 47	76 79	1	0	0	0	0	0	1	1 1
A19	3PL/2019/0713/D	Land to the west of Watton Road Swaffham	Breckland	Near Certain	C3	Residential	Dwellings	175	0	175	0	175	21	25	58	62	24	26	83	50	83	1	1	1	1	1	0	1	1 1
A20	3PL/2011/0805/O	Land North of Red House Norwich Road, Thetford, Croxton & Kilverstone	Breckland	Near Certain	C3	Residential	Dwellings	5000	0	5000	0	5000	605	722	1645	1780	693	735	2385	1415	2380	20	15	15	15	15	10	35	30 2
A21	3PL/2011/0805/O	Land North of Red House Norwich Road, Thetford, Croxton & Kilverstone	Breckland	Near Certain	B1,B2,B8	Mixed Busines	s SQM	22500	360	0	360	0	78	23	9	14	27	69	92	49	78	7	4	2	4	5	2	12	8 3
A22	3PL/2017/1576/D	Land North of Red House Norwich Road, Thetford, Croxton & Kilverstone	Breckland	Near Certain	C3	Residential	Dwellings	343	0	343	0	343	42	50	113	122	48	50	164	97	163	1	1	1	1	1	1	2	2
A23 A24	3PL/2018/0952/O 3PL/2015/0254/O	Land at Thetford Road Land south of Mallard Road	Breckland Breckland	Near Certain Near Certain	C3	Residential Residential	Dwellings Dwellings	180 177	0	180 177	0	180 177	22 21	26 26	59 58	64 63	25 25	26 26	86 84	51 50	86 84	1	1	1	1 1	1	0	1	1 1
A25	3PL/2011/0088/D 3PL/2016/0084/F	Former RAF Radar Site Lancaster Avenue	Breckland Breckland	Near Certain Near Certain	C3 C3	Residential Residential	Dwellings Dwellings	113 106	0	113 106	0	113 106	14	16 15	37 35	40 38	16 15	17 16	54 51	32 30	54 50	0	0	0	0	0	0	1	1 1
A27	LP[025]011	Land to the west of Shipdham Road	Breckland	More than likely	C3	Residential	Dwellings	130	0	130	0	130	16	19	43	46	18	19	62	37	62	1	0	0	0	0	0	1	1 1
A28 A29	LP[025]023 LP[025]030	Land off Shipdham Road Land to the east of Shipdham Road	Breckland Breckland	More than likely More than likely	C3	Residential Residential	Dwellings Dwellings	210 290	0	210 290	0	210 290	25 35	30 42	69 95	75 103	29 40	31 43	100 138	59 82	100 138	1	1	1	1	1	1	2	2
	LP[097]009 LP[097]010	Land to the east of Brandon Road Land to the south of Norwich Road	Breckland Breckland	More than likely More than likely	C3	Residential Residential	Dwellings Dwellings	175 185	0	175 185	0	175 185	21 22	25 27	58 61	62 66	24 26	26 27	83 88	50 52	83 88	1	1	1	1	1	0	1	1 1
	LP[097]018 3PL/2019/0722/F	Land to the north of Norwich Road Shipdham Airfield Industrial Estate	Breckland Breckland	More than likely Near Certain	C3 B2	Residential Industrial	Dwellings SQM	165 980	0 11	165 0	0 11	165 0	20	24	54	59 1	23	24	79	47	79	1 0	0	0	0	0	0	1	1 1
A34	3PL/2017/1552/F	Trox UK Ltd,Caxton Way Thetford	Breckland	Near Certain	B8	Warehouse	SQM	1841	9	0	9	0	0	0	0	0	0	0	0	0	0	0	0	0	0	0	0	1	0 (
A35 A36	3PL/2017/0840/O 3PL/2017/0840/O	Tulip Viking, Caxton Road, Thetford Tulip Viking, Caxton Road, Thetford	Breckland Breckland	Near Certain Near Certain	B1a B1,B8	Office Mixed Busines	s SQM	557 13338	19 85	0	19 85	0	9	3	1	1	3	9	10	6	10	2	1	0	1	1	0	3	1 1
A37 A38	3PL/2019/1167/O 3PL/2019/1167/O	Land to the west of Caxton Way Thetford Land to the west of Caxton Way Thetford	Breckland Breckland	Near Certain Near Certain	B1 B2	Business Industrial	SQM SQM	5000 5000	44 56	0	44 56	0	19 11	6	3	2	4	15 11	20 15	7	16 14	0	0	0	0	0	0	0	0 0
A39	3PL/2019/1167/O 3PL/2012/1045/O. 3PL/2017/0773/D	Land to the west of Caxton Way Thetford Quantrill Structural Engineers Ltd Church Road, Griston IP25 6QA	Breckland Breckland	Near Certain Near Certain	B8 B2	Warehouse	SQM SQM	5000 270	25	0	25	0	1	1 0	0	0	1 0	1	1	1	1	1 0	0	0	1 0	1 0	0	2	1 0
A41	3PL/2012/1045/O, 3PL/2017/0773/D 20140787	Quantrill Structural Engineers Ltd Church Road, Griston IP25 6QA	Breckland	Near Certain	B1	Business	SQM	390 6	3	0	3	0	1	0	0	0	0	1	2	1	1 2	0	0	0	0	0	0	0	0 (
	20152044	Land to North of, Springfield, Acle, Norwich, NR13 3JW Land to North of, Springfield, Acle, Norwich, NR13 3JW	Broadland Broadland	Near Certain Near Certain	C3 C3	Residential Residential	Dwellings Dwellings	4	0	4	0	4	0	1	1	1	1	1	2	1	2	0	0	0	0	0	0	0	0 0
B4	20172189 20180941	Land north of Norwich Road, Acle, Norwich Land Adj. Hillside Farm,,,, Reedham Road, Acle, Norwich, NR13 3DF	Broadland Broadland	Near Certain Near Certain	C3	Residential Residential		140 30	0	140 30	0	140 30	17 4	20 4	46 10	50 11	19 4	21 4	67 14	40 8	67 14	0	0	0	0	0	0	0	0 (
B5 B6	20140298 20161711	Land North of, Sir William's Lane,, Aylsham, Norwich Aegel House, Burgh Road, Aylsham, Norwich, NR11 6AS	Broadland Broadland	Near Certain Near Certain	C3	Residential Residential	Dwellings Dwellings	40 22	0	40 22	0	40 22	5 3	6	13 7	14 8	6	6	19 10	11 6	19 10	0	0	0	0	0	0	0	0 (
B7	20141710 20150262	Land Adj. 20, Yarmouth Road, Blofield, Norwich, NR13 4JS Former Piggeries, Manor Farm, Yarmouth Road, Blofield, Norwich, NR13 4JS	Broadland Broadland	Near Certain Near Certain	C3	Residential Residential	Dwellings Dwellings	6	0	6	0	6	1	1	2	2	1	1	3	2	3	0	0	0	0	0	0	0	0 (
B8 B9	20150700	Garden Farm, Land South of Yarmouth Road and North of Lingwood Road, Blofield, Nor	Broadland	Near Certain	C3 C3	Residential	Dwellings	13 21	0	13 21	0	13 21	3	3	7	5 7	3	3	10	6	10	0	0	0	0	0	0	0	0 0
	20150794 20162199	Garden Farm, Phase 2, Land South of Yarmouth Road, Blofield, Norwich, NR13 4JG Land off Blofield Corner Road, Blofield Heath, Norwich	Broadland Broadland	Near Certain Near Certain	C3	Residential Residential	Dwellings Dwellings	20 36	0	20 36	0	20 36	4	3 5	7 12	7 13	3 5	3 5	10 17	6 10	10 17	0	0	0	0	0	0	0	0 0
B12 B13	20172131 20161483	Land to the north of Yarmouth Road, Blofield, Norwich Land at Yarmouth Road, Postwick/Brundall, Norwich	Broadland Broadland	Near Certain More than Likely	C3	Residential Residential	Dwellings Dwellings	163 155	0	163 155	0	163 155	20 19	24 22	54 51	58 55	23 21	24 23	78 74	46 44	78 74	1	0	0	0	0	0	1	1 1
B14 B15	20150082 CAW2	Land North of Mead Close, Buxton With Lamas, Norwich, NR10 5EL Land East of Gayford Road	Broadland Broadland	More than Likely Reasonably Foreseeable	C3 C3	Residential Residential	Dwellings Dwellings	20	0	20	0	20	2	3	7	7	3	3	10	6	10	0	0	0	0	0	0	0	0 0
B16	20170075	Land adj former Railway Line, Rectory Road, Coltishall, Norwich, NR12 7HR	Broadland	Near Certain	C3	Residential	Dwellings	30	0	30	0	30	4	4	10	11	4	4	14	8	14	0	0	0	0	0	0	0	0 (
B17 B18	COL2 20150991	Land at Jordan's Scrapyard Land adj St Marys Care Home, North Walsham Road, Spixworth, Norwich, NR12 7BZ	Broadland Broadland	Reasonably Foreseeable Near Certain	C3	Residential Residential	Dwellings Dwellings	30 18	0	30 18	0	30 18	2	3	10	11	2	3	14 9	5	9	0	0	0	0	0	0	0	0 0
B19 B20	20170196 20170212	Former David Rice Hospital Site, Drayton High Road, Drayton, Norwich Land off Drayton High Road, Drayton, Norwich	Broadland Broadland	Near Certain Near Certain	C3	Residential Residential	Dwellings Dwellings	29 71	0	29 71	0	29 71	4 9	4 10	10 23	10 25	4 10	4 10	14 34	8 20		0	0	0	0	0	0	0	0 (
	DRA1	Land Adj., Hall Lane, Drayton, Norwich	Broadland	Near Certain	C3	Residential	Dwellings	200	0	200	0	200	24	29	66	71	28	29	95	57	95	1	1	1	1	1	0	1	1
B23	DRA2 20160632 EDE1	Land East of School Road Aitchison Brothers Garage, 75 The Green, Freethorpe, Norwich, NR13 3NY	Broadland Broadland	Hypothetical Near Certain More than Likely	C3	Residential Residential	Dwellings Dwellings	20 19	0	20 19	0	20 19	2	3	6	7 7	3	3 1	10 9	5	10 9	0	0	0	0	0	0	0	0 0
B25	FRE1 20130906	Land north of Palmers Lane Land at Former Little Plumstead Hospital, Hospital Road, Great Little Plumstead, Norwig	Broadland Broadland	More than Likely Near Certain	C3	Residential Residential	Dwellings Dwellings	10 21	0	10 21	0	10 21	3	3	7	7	3	3	5 10	6	10	0	0	0	0	0	0	0	0 (
B26 B27	20160808 20161151	Little Plumstead Hospital West, Hospital Road, Little Plumstead, Norwich, NR13 5EW Land to the North East Side of, Church Road, Great Plumstead, Norwich	Broadland Broadland	Near Certain Near Certain	C3	Residential Residential		35 11	0	35 11	0	35 11	1	5	12 4	12 4	5 2	5 2	17 5	10 3	17 5	0	0	0	0	0	0	0	0 0
B28 B29	20171999 20171514	Land off Rosebery Road, Great Plumstead, Norwich, NR13 SEA Phase 1, Royal Norwich Golf Club, Drayton High Road, Hellesdon, Norwich, NR6 SAH	Broadland Broadland	Near Certain Near Certain	C3	Residential Residential	Dwellings	22 95	0	22 95	0	22 95	3 11	3 14	7 31	8 34	3 13	3 14	10 45	6 27	10 45	0	0	0	0	0	0	1	0 (
B30	20151770	Royal Norwich Golf Club, Drayton High Road, Hellesdon, Norwich, NR6 5AH	Broadland	Near Certain	C3	Residential	Dwellings	892	0	892	0	892	108	129	293	318	124	131	425	252	425	4	3	3	3	3	2	6	5
B32	HEL1 20161770	Land at Hospital Grounds, southwest of Drayton Road Land to the East of Holt Road, Horsford, Norwich	Broadland Broadland	Reasonably Foreseeable Near Certain	C3	Residential Residential	Dwellings Dwellings	300 254	0	300 254	0	300 254	36 31	43 37	99 84	107 90	42 35	44 37	143 121	85 72	143 121	1	1	1 1	1	1	1	2	2 2
	20181136 HNF1	Land West of Holt Road, Horsford, Norwich Land East of Manor Road	Broadland Broadland	Near Certain Near Certain	C3	Residential Residential	Dwellings Dwellings	84 69	0	84 69	0	84 69	10 8	12 10	28 23	30 25	12 10	12 10	40 33	24 20		0	0	0	0	0	0	1 0	1 (
B35	20160525	Offices, Atlas Works, Norwich Road, Lenwade, Norwich, NR9 5SL	Broadland	Hypothetical	C3	Residential	Dwellings	22	0	22	0	22	3	3	7	8	3	3	10	6	10	0	0	0	0	0	0	0	0 (
B37	20171116 20151061	Oaks Lane, Postwick, Norwich, NR13 5HD Land at Station Road, Reedham, Norwich	Broadland Broadland	Near Certain Near Certain	C3	Residential Residential	Dwellings Dwellings	12 19	0	12 19	0	12 19	2	3	6	7	3	3	9	5	6	0	0	0	0	0	0	0	0 0
	871709 REP1	New Road, Reepham Land off Broomhill Lane	Broadland Broadland	Reasonably Foreseeable More than Likely	C3	Residential Residential	Dwellings Dwellings	9 120	0	9 120	0	9 120	1 15	1 17	3 39	3 43	1 17	1 18	4 57	3 34	4 57	0	0	0	0	0	0	0	0 0
B40	20161643 20150188	Land West of Burlingham Road, South Walsham, Norwich, NR13 6DN Former Hamper People, 31, Norwich Road, Strumpshaw, Norwich, NR13 4AG	Broadland Broadland	Near Certain Near Certain	C3 C3	Residential Residential	Dwellings	21	0	21	0	21	3	3	7	7	3	3	10	6	10	0	0	0	0	0	0	0	0 0
B42	20171622	Land at Mill Road, Strumpshaw, Norwich	Broadland	Near Certain	C3	Residential	Dwellings	10	0	10	0	10	1	1	3	4	1	1	5	3	5	0	0	0	0	0	0	0	0 (
B43 B44	20181400 20172148	1-4 Station Road, Swannington, Norwich, NR9 5SY Land off Beech Avenue, Taverham, Norwich	Broadland Broadland	Near Certain Near Certain	C3	Residential Residential	Dwellings Dwellings	93	0	93	0	93	1 11	1 13	31	33	1 13	1 14	3 44	26	3 44	0	0	0	0	0	0	1	0 (
B45	20172148	Oasis Sport and Leisure Centre, 4 Pound Lane, Thorpe St Andrew, Norwich, NR7 0UB	Broadland	Hypothetical	C3	Residential	ge	27	0	27	0	27	3	4	9		4	4	13	8		0	0	0	0	0	0	0	0 0
B46 B47	20160423 20160425	Land at Griffin Lane,, Thorpe St Andrew, Norwich Pinebanks, 9, Yarmouth Road, Thorpe St Andrew, Norwich, NR7 0EA	Broadland Broadland	More than Likely More than Likely	C3 C3	Residential Residential	Dwellings Dwellings	71 231	0	71 231	0	71 231	9 28	10	23 76	25	10 32	10 34	34 110	20 65	34	0	0	0	0	0	0	0 2	0 (
	20170811	27 Yarmouth Road, Thorpe St Andrew, Norwich, NR7 0EA	Broadland	Near Certain	C3	Residential		25	0	25	0	25	3			9		4		7			0	0	0	0			0 (

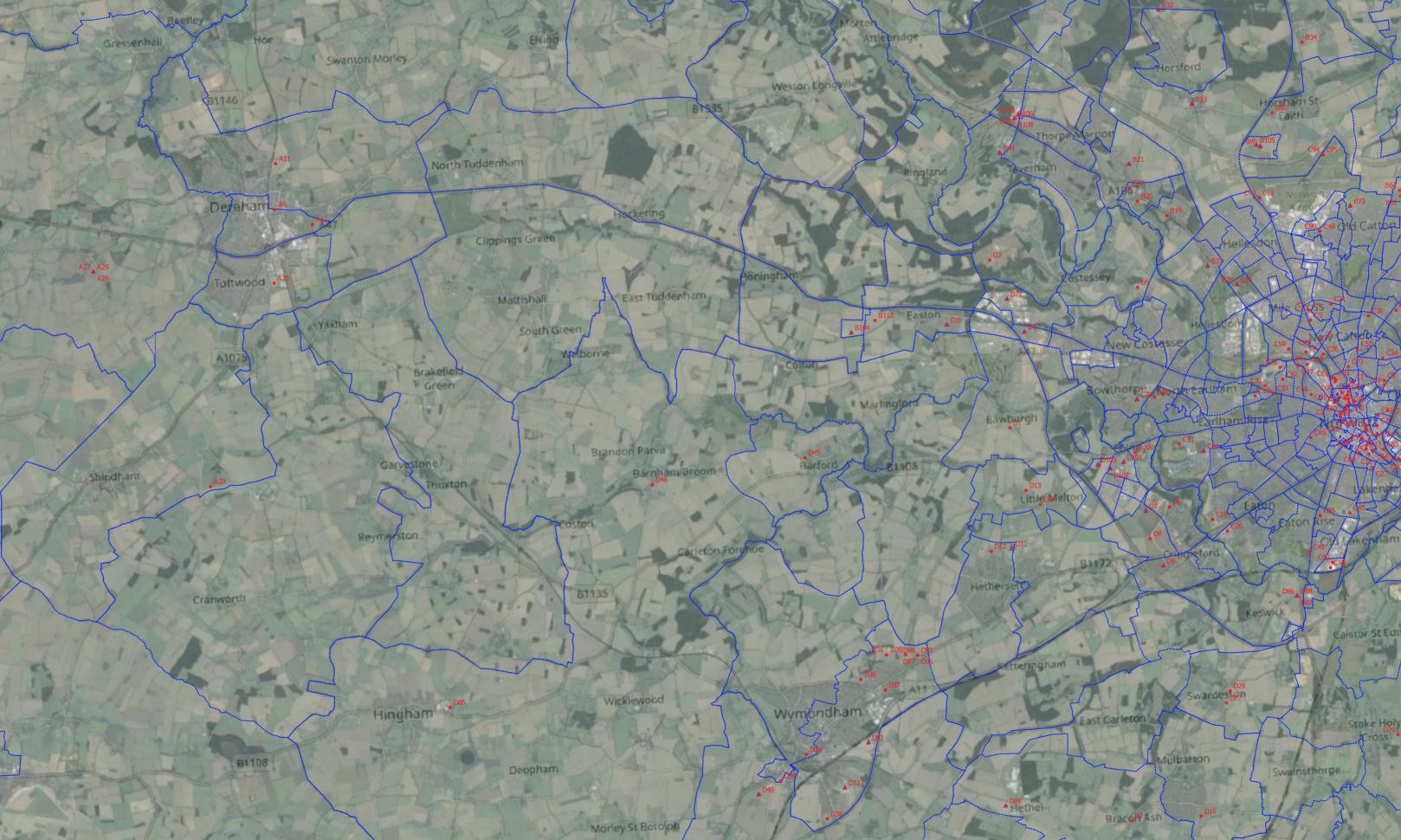
B51	20090886	Land at Brook Farm & Laurel Farm, Green Lane, Thorpe St Andrew, Norwich	Broadland	More than Likely	C3	Residential	Dwellings		0 600	0	600	73	87 197	214	83		86		286	2	2	2	2	2	1	4	4 3
	20161058 20161058	Land to the North of Sprowston and Old Catton, Btn Wroxham Road & St Faiths Road, S Land to the North of Sprowston and Old Catton, Btn Wroxham Road & St Faiths Road, S	Broadland Broadland	More than Likely More than Likely	C3	Residential Residential	Dwellings Dwellings		0 733 0 2787	0	733 2787		106 241 402 917	261 992	102 386		50 329		349 1327	3 11	8	8	2	8	6	5 20	4 4 17 14
	20142051	Phase 4, Blue Boar Lane, Sprowston, Norwich	Broadland	Near Certain	C3	Residential	Dwellings	66	0 66	0	66	8	10 22	23	9	10	31	19	31	0	0	0	0	0	0	0	0 0
	20131787	Phase 5, Blue Boar Lane, Sprowston, Norwich	Broadland	Near Certain	C3	Residential	Dwellings		0 1	0	1		0 0		0		0		0	0	0	0	0	0		0	0 0
	20130209	Phase 1a - Part 1, Land at Blue Boar Lane, Sprowston, Norwich	Broadland	Near Certain	C3	Residential	Dwellings		0 115	0	115	14	17 38	41	16		55	33	55	0	0	0	0	0	0	1	1 1
	20130224 20160751	Phase 1a - Part 2, Land at Blue Boar Lane, Sprowston, Norwich HH3 & HH4, Land at Blue Boar Lane, Sprowston, Norwich	Broadland Broadland	Near Certain Near Certain	C3	Residential Residential	Dwellings Dwellings		0 54 0 254	0	54 254	-	8 18 37 84	19 90	7 35	-	26		26 121	1	1	0	1	0	0	2	0 0
B57	20160912	Parcel P3, Land at Blue Boar Lane, Sprowston, NR7 8RT	Broadland	Near Certain	C3	Residential	Dwellings	144	0 144	0	144		21 47	51	20	21	69	41	69	1	0	0	0	0	0	1	1 1
	20160911 20160928	Parcel P4, Land at Blue Boar Lane, Sprowston, Norwich, NR7 8RT Parcel TW2, Land at Blue Boar Lane, Sprowston, Norwich, NR7 8RN	Broadland Broadland	Near Certain Near Certain	C3	Residential Residential	Dwellings Dwellings		0 109 0 150	0	109 150	13 18	16 36 22 49	39 53	15 21		52 72	31 42	52 71	0	0	0	0	0	0	1	1 1
B60	20160930	Parcels TW3 & TW4, Land at Blue Boar Lane, Sprowston, Norwich, NR7 8RN	Broadland	Near Certain	C3	Residential	Dwellings	128	0 128	0	128	15	18 42	46	18	19	61	36	61	1	0	0	0	0	0	1	1 1
	20141725 20151591	Land East of, Buxton Road, Spixworth, Norwich Land off Salhouse Road, Rackheath	Broadland Broadland	Near Certain Near Certain	C3	Residential Residential	Dwellings Dwellings		0 225 0 29	0	225 29	27 4	32 74 4 10	80 10	31 4		07 14	8	107 14	0	1	0	1	1	0	0	1 1
B63	20171906	Land off Salhouse Road, Rackheath, Norwich, NR13 6PE	Broadland	Near Certain	C3	Residential	Dwellings		0 27	0	10	1	1 3	4	1	1	5	3	5	0	0	0	0	0	0	0	0 0
B64 B65	20152035 20152081	Land South of Moorsticks, Buxton Road, Spixworth, Norwich Land off Green Lane West, Rackheath, Norwich	Broadland Broadland	Near Certain More than Likely	C3	Residential Residential	Dwellings		0 19 0 50	0	19 50	6	3 6 7 16	7 18	7	-	9 24	5 14	9 24	0	0	0	0	0	0		0 0
B66	20160395	Land South of Green Lane East, Rackheath, Norwich	Broadland	Near Certain	C3	Residential	Dwellings Dwellings		0 157	0	157		23 52		22		75	44	75	1	0	0	0	0	0		1 1
B67	20160498	Land South of Salhouse Road, Sprowston, Norwich P1	Broadland	Near Certain	C3	Residential	Dwellings	243	0 243	0	243	29	35 80	87	34	36	16	69	116	1	1	1	1	1	0	2	1 1
B68	20160498	Land South of Salhouse Road, Sprowston, Norwich P2	Broadland	Near Certain	C3	Residential	Dwellings	560	0 560	0	560	68	81 184	199	78	82	67		267	2	2	2	2	2	1	4	3 3
	20170104 20161896	Land South of Salhouse Road, Sprowston, Norwich Racecourse Plantation, Plumstead Road East, Thorpe St Andrew, Norwich, NR7 9LW	Broadland Broadland	Near Certain More than Likely	C3	Residential Residential	Dwellings Dwellings		0 380	0	380	46 36	55 125 43 99	135 107	53 42		43		181	2	1	1	1	1	1	3	2 2
	20180193	Land North of Smee Lane, Great Plumstead, Norwich	Broadland	Near Certain	C3	Residential	Dwellings		0 272	0	272	33	39 89	97	38		30		129	1	1	1	1	1	1	2	2 1
	20180194	Land North of Smee Lane, Great Plumstead, Norwich	Broadland	Near Certain	C3	Residential	Dwellings	11 (0 11	0	11	1	2 4	4	2	2	5	3	5	0	0	0	0	0	0	0	0 0
	20180920 GT11	Land at St Faiths Road, Old Catton, Norwich Land East of Broadland Business Park	Broadland Broadland	Near Certain More than Likely	C3	Residential Residential	Dwellings Dwellings		0 328 0 315	0	328 315		47 108 45 104		45 44		56 50		156 150	1	1	1	1	1	1	2	2 2
B75	GT11	Land East of Broadland Business Park	Broadland	More than Likely	C3	Residential	Dwellings	235	0 235	0	235	28	34 77	84	33	35	12	67	112	1	1	1	1	1			1 1
B76 B77	GT13 GT16	Norwich RFU North Rackheath	Broadland Broadland	Reasonably Foreseeable Reasonably Foreseeable	C3	Residential Residential	Dwellings Dwellings		0 250 0 3000	0	250 2539	30 307	36 82 366 835	89 904	35 352		19 211		119 1209	10	1 8	1 8	1 8	1 8	5	18	2 1 15 13
B78	GT18	Land South of Green Lane West	Broadland	More than Likely	C3	Residential	Dwellings	322	0 322	0	322	39	46 106	115	45	47	54	91	153	1	1	1	1	1	1	-	2 2
	GT20 GT21	White House Farm (North East) Land East of Broadland Business Park (North)	Broadland Broadland	More than Likely Reasonably Foreseeable	C3	Residential Residential	Dwellings Dwellings		0 516 0 350	0	516 350		74 170 51 115	184 125	72 49		46 67		246 167	1	2	1	2	2	1	2	3 3
B81	GT8	Land North of Plumstead Road	Broadland	Reasonably Foreseeable	C3	Residential	Dwellings	45	0 45	0	45	5	6 15	16	6	7	21	13	21	0	0	0	0	0	0	•	0 0
B82 B83	639643-309893 639643-309893	Acle, west of Acle Sation (ACL2), B1, B2, B8 employment element 1 Acle, former station yard (ACL3) B2 1ha min	Broadland Broadland	Reasonably Foreseeable Reasonably Foreseeable	B1 B2	Business Industrial	SQM SQM		2 0	74	0	0 15	0 0	0	0 8		0	0	0 18	0	0	0	0	0	0	0	0 0
B84	620566-327916	Aylsham, Dunkirk Industrial Estate east, south of Banningham Roa	Broadland	Reasonably Foreseeable	B2	Industrial	SQM		33 0	222	0		23 10	17	25		50	48	55	3	3	1	2	3	1	5	7 2
	620007-327705 632897-309699	Aylsham, Dunkirk Industrial Estate west, south of Banningham Roa Blofield, South of A47/north of Yarmouth Road, employment elem	Broadland Broadland	Reasonably Foreseeable Reasonably Foreseeable	B2 B1	Industrial Business	SQM SQM		11 0	74 24	0	15 10	8 3	6	8		20	16	18	1	1	0	1	1	0	2	2 1
B87	602674-324280	Foulsham, Old Railway Yard, Station Road (FOU2), 1.1ha	Broadland	Reasonably Foreseeable		Mixed Busines	s SQM		76 0	117	0		7 3	5	9	-	30	16	26	2	1	1	1	1	-	4	3 1
B88 B89	627219-311301 621014-314536	Growth Triangle (GT7) Land south of salhouse Road Non residentia Horsham St Faith, North of Norwich Airport (HNF2) B1, B2, B8; 35h	Broadland Broadland	Reasonably Foreseeable	A1	Retail Mixed Busines	SQM s SQM		0 0	0 3733	0	900	233 92	144	279	720	52	512	012	75	27	16	45	47	16	119	95 22
	621272-315278	Horsham St Faith, Abbey Farm (HNF3) B1, B2, B8, 2.9ha	Broadland	Reasonably Foreseeable Reasonably Foreseeable	B1,B2,B8 B1,B2,B8	Mixed Busines	s SQM		64 0	3/33	0	67	233 92 19 8	144	23		53 79		812 67	75 6	3	16	45 4	47			85 32 7 3
	610102-323497	Reepham, former station yard (REP2), employment element	Broadland	Near Certain	A1	Retail	MDS		28 0	0	0	0	0 0	0	0	-	0	0	0	0	0	0	0	0	-	-	0 0
	610102-323497 628391-309029	Reepham, former station yard (REP2), employment element Thorpe St Andrew, Thorpe Business Park (TSA1) B1, B2, B8, 45.9ha	Broadland Broadland	Near Certain Reasonably Foreseeable	C2 B1,B2,B8	Residential Mixed Busines	SQM s SQM		12 0 344 0	7344	0	1592	0 0 459 181	284	0 549		0 876	1008	0 1597	147	73	32	0	93			0 0
B94	628297-309770	Growth Triangle, Broadland Business Park north (GT9)	Broadland	Reasonably Foreseeable	B1	Business	SQM	7800 6	9 0	69	0	29	4 2	2	6	23	31	10	25	0	0	0	0	0	0	1	0 0
B95 B96	0 628988-308874	Growth Triangle, Broadland Business Park north (GT9) Growth Triangle, Broadland Gate (GT10)	Broadland Broadland	Reasonably Foreseeable Reasonably Foreseeable	B2,B8 B1,B8	Mixed Busines Mixed Busines			43 0 69 0	343 269	0	18 29	9 3	3 4	13		33	25 19	27 31	6	2	1	3	3	1	9	8 3 5 2
B97	0	Growth Triangle, Broadland Gate (GT10)	Broadland	Reasonably Foreseeable	A1,A2,A3,A4	Retail	SQM	4500 10	09 0	109	0	23	39 49	15	37		38	76	88	0	0	0	0	0	0		0 0
B98 B99	0	Growth Triangle, Broadland Gate (GT10) Growth Triangle, Broadland Gate (GT10)	Broadland Broadland	Reasonably Foreseeable Near certain	C1 A1	Residential Retail	Beds SQM		20 0 30 0	20 80	0		4 6 85 105	7 42	86		95	171	10 200	0	0	1	1	1	0		0 0
B100	0	Growth Triangle, Broadland Gate (GT10)	Broadland	Reasonably Foreseeable	C1,A3,A4,D	Mixed Retail	SQM	2100 1	19 0	19	0	1	3 3	2	2	1	3	5	5	0	0	0	0	0	0	0	0 0
B101 B102	628988-308874 GT12	Growth Triangle, Land East of Broadland Business Park (GT11) GT12 North Sprowston and Old Catton	Broadland Broadland	Reasonably Foreseeable Reasonably Foreseeable		Primary School Mixed Busines		20000 16000 2	20000 56 0	256	0	0 55	0 0	10	19	-	0 65	35	0 56	5	3	1	3	3	-	-	0 0
B103	GT16	North Rackheath	Broadland	Reasonably Foreseeable	B1,B2,B8	Mixed Busines	s SQM	250000 40	000 0	2640	0	572	165 65		197	509	74	362	574	53	26	11	32	34	11	84	60 23
B104 B105	LDO HNF2	Food Enterprise Park Honingham Land east of the A140 and north of the NDR, Horsham St Faith	Broadland Broadland	Near Certain Near Certain		Mixed Busines Mixed Busines	s SQM s SQM		055 0	696 4480	0	37 971	24 6 280 110	173	27 335		42 144		55 974	17 90	7 45	3 19	11 54	10 57			16 7 102 39
B106	20171001	Taverham, land at Fir Covert Road 5.6ha (TAV1) Supermarket, PFS,	Broadland	Near Certain	B1	Business	SQM	650 5	6 0	56	0	23	3 1	2	5	19	25	8	20	0	0	0	0	0	0		0 0
B107 B108	20171001	Taverham, land at Fir Covert Road 5.6ha (TAV1) Supermarket, PFS, Taverham, land at Fir Covert Road 5.6ha (TAV1) Supermarket, PFS,	Broadland Broadland	Near Certain Near Certain	A1 A5	Retail Food	SQM SQM		60 0 01 0	360 91	0	0	383 472 15 21	190	385 10		28		901	0	0	0	3	0	0	0	4 4 0 0
	20171001	Taverham, land at the covert Road 5.6ha (TAV1) Supermarket, PTS,	Broadland	Near Certain	A1	Retail	SQM		14 0	114	0		122 150				-		286	-	1	1	1	1	0	-	1 1
	20171001 20171001	Taverham, land at Fir Covert Road 5.6ha (TAV1) Supermarket, PFS,	Broadland	Near Certain	A3,A4	Mixed Busines	s SQM		91 0 26 0	91	0	0 35	15 21 54 66			2 58	0	26		0	0	0	0	0	0	0	0 0
	612600-310745	Taverham, land at Fir Covert Road 5.6ha (TAV1) Supermarket, PFS, Food Hub Easton Phase 1	Broadland Broadland	Near Certain Near Certain		Mixed Busines Mixed Busines			26 0	126 10	0	1	0 0	23 0	52 0	1	1		124	0	0	0	0	0	0	0	0 0
	632265-309240	(Broadland 20161483) RESIDENTIAL DEVELOPMENT & RETAIL DEVELOPMENT YARMOU	Broadland	Near Certain	C3	Residential	Dwellings		0 155	0	155		22 51		21		74		74	1	0	0	0	0	0		1 1
	632475-309505 623023-309408	(Broadland 20161483) RESIDENTIAL DEVELOPMENT & RETAIL DEVELOPMENT YARMOU Anglia Square (7)	Broadland Norwich	Near Certain Reasonably Foreseeable	B2 C3	Industrial Residential	SQM Dwellings		1 0 0 1200	0	1200	0 145	0 0 173 395	0 427	166		72	340	0 571	5	0 4	0 4	0 4	0	2	8	0 0
	CC11 R21	Argyle Street (3) Aylsham Road District Centre, 291-293 and land at Arminghall Clos	Norwich Norwich	Reasonably Foreseeable Reasonably Foreseeable	C3	Residential	Dwellings	12						2	4		4	3	4	0	0	0	0	0	0	0	0 0
C4 C5		Aylsham Road, 165-187 (3)				Residential	Dwellings	100	0 12 0 100	0	9 100	1 12	1 3	36	14		48	28	48				0	0			1 1
		Aylsham Road, 261-277 (3)	Norwich Norwich	Reasonably Foreseeable Reasonably Foreseeable	C3	Residential Residential Residential	Dwellings Dwellings Dwellings	20 50	0 100 0 20 0 50		100 20 50	12 2 6		36 7		15		6	10 24	0	0	0	0	0	0		1 1 0 0 0 0 0 0
C6 C7	R23 C22 - Halls18/01315/F	Aylsham Road, 261-277 (3) Aylsham Road, Former Pupil Referral Unit (3) Barn Road Car Park (3)	Norwich Norwich Norwich	Reasonably Foreseeable Reasonably Foreseeable Reasonably Foreseeable Near Certain	C3 C3	Residential Residential Residential Residential	Dwellings Dwellings Dwellings Beds	20 (50 (11 (302	0 100 0 20 0 50 0 11 302	0 0 0 0	100 20 50 11 302	12 2 6 1 37	14 33 3 7 7 16 2 4 44 99	36 7 18 4	14 3 7 2 42	15 3 7 2	48 10 24 5 44	6 14 3 85	10 24 5 144	0 0 0	0 0 0 1	-	-	0 0 1	0 0 1	0	0 0 0 0 0 0 2 2
C6 C7 C8 C9	R23 C22 - Halls18/01315/F CC17a15/01927/O (new full consent post April R16	Aylsham Road, 261-277 (3) Aylsham Road, Former Pupil Referral Unit (3) Barn Road Car Park (3) 22 Barrack Street - CC17a St James Place (1a) New outline pp Barrack Street, 126-128	Norwich Norwich Norwich Norwich Norwich	Reasonably Foreseeable Reasonably Foreseeable Reasonably Foreseeable Near Certain Near Certain Reasonably Foreseeable	C3 C3 C3 C3 C3	Residential Residential Residential Residential Residential Residential	Dwellings Dwellings Dwellings Beds Dwellings Dwellings	20 (0 50 (1 11 (1) 302 220 (1) 15 (1)	0 100 0 20 0 50 0 11 302 0 220 0 15	0 0 0 0 0 0	100 20 50 11 302 220	12 2 6 1 37 27 2	14 33 3 7 7 16 2 4 44 99 32 72 2 5	36 7 18 4 108 78	14 3 7 2 42 31 2	15 3 7 2 44 32 2	48 10 24 5 44 05 7	6 14 3 85 62 4	10 24 5 144 105 7	0 0 0 1 1	-	0 0 1 1 0	0 0 1 1 0	0 0 1 1 0	0 0 1 0 0	0 0 2 2 2	0 0 0 0 0 0 2 2 1 1 0 0
C6 C7 C8 C9 C10	R23 C22 - Halls18/01315/F CC17a15/01927/O (new full consent post April R16 CC2 CC2	Aylsham Road, 261-277 (3) Aylsham Road, Former Pupil Referral Unit (3) Barn Road Car Park (3) 12 Barrack Street - CC17a St James Place (1a) New outine pp Barrack Street, 126-128 Ber Street 147-153 (3) Ber Street, 10-14 (3)	Norwich Norwich Norwich Norwich Norwich Norwich	Reasonably Foreseable Reasonably Foreseeable Reasonably Foreseeable Near Certain Near Certain Reasonably Foreseeable Reasonably Foreseeable More than Likely	C3 C3 C3 C3 C3 C3 C3	Residential Residential Residential Residential Residential Residential Residential Residential Residential	Dwellings Dwellings Beds Dwellings Dwellings Dwellings Dwellings Dwellings Dwellings	20 (1) (2) (3) (4) (4) (4) (4) (4) (4) (4) (4) (4) (4	0 100 0 20 0 50 0 11 302 0 220 0 15 0 20 0 10	0 0 0 0 0 0	100 20 50 11 302 220 15 20	12 2 6 1 37 27 2	14 33 3 7 7 16 2 4 44 99 32 72 2 5 3 7 1 3	36 7 18 4 108 78 5 7	14 3 7 2 42 31 2 3 1	15 3 7 2 44 32 2 3 1	48 10 24 5 44 05 7 10 5	6 14 3 85 62 4 6 3	10 24 5 144 105 7 10 5	0 0 0 1 1 0 0	0 1 1 0 0	0 0 1 1 0 0	0 0 1 1 0 0	0 0 1 1 0 0	0 0 1 0 0 0	0 0 2 2 2 0 0	0 0 0 0 0 0 2 2 1 1 1 0 0 0 0
C6 C7 C8 C9 C10 C11 C12 C13	R23 C22 - Halls18/01315/F CC17a15/01927/O (new full consent post April R16 CC2	Ayisham Road, 261-277 (3) Ayisham Road, Former Pupil Referral Unit (3) Barn Road Car Park (3) 2! Barrack Street - CC17a St James Place (1a) New outine pp Barrack Street 126-128 Ber Street 147-153 (3)	Norwich Norwich Norwich Norwich Norwich Norwich	Reasonably Foreseeable Reasonably Foreseeable Reasonably Foreseeable Near Certain Near Certain Reasonably Foreseeable Reasonably Foreseeable More than Likely Reasonably Foreseeable Near Certain	C3 C3 C3 C3 C3 C3	Residential Residential Residential Residential Residential Residential Residential	Dwellings Dwellings Dwellings Beds Dwellings Dwellings Dwellings Dwellings Dwellings Dwellings Dwellings Dwellings	20 () 50 () 11 () 302 () 220 () 15 () 10 () 20 () 5 () 5	0 100 0 20 0 50 0 11 302 0 220 0 15 0 20	0 0 0 0 0 0	100 20 50 11 302 220 15 20	12 2 6 1 37 27 2 2 2 1	14 33 3 7 7 16 2 4 44 99 32 72 2 5 3 7	36 7 18 4 108 78 5 7 4 7 2	14 3 7 2 42 31 2 3	15 3 7 2 44 32 2 3 1 3	48 10 24 5 44 05 7	6 14 3 85 62 4 6 3 6	10 24 5 144 105 7	0 0 0 1 1 0	0 1 1	0 0 1 1 0	0 0 1 1 0 0	0 0 1 1 0 0	0 0 1 1 0 0 0 0	0 0 2 2 2 0 0 0	0 0 0 0 0 0 2 2 1 1 0 0
C6 C7 C8 C9 C10 C11 C12 C13 C14 C15	R23 C22 - Halls18/01315/F CC17a15/01927/O (new full consent post April R16 CC2 CC3 CC1 16/01266/F 08/00671/F R14 (part06/00166/F	Aylsham Road, 261-277 (3) Aylsham Road, Former Pupil Referral Unit (3) Barn Road Car Park (3) 2 Barrack Street - CC17a St James Place (1a) New outine pp Barrack Street, 126-128 Ber Street, 147-153 (3) Ber Street, 10-14 (3) Ber Street, 10-19 (Scotts Yard) Bethel Street, 19-19 (Scotts Yard) Bethel Street, 59, Labour Club site (1a) Bishop Bridge Road, 29-31 (Box and Barrell Site) (1a)	Norwich Norwich Norwich Norwich Norwich Norwich Norwich Norwich Norwich Norwich Norwich Norwich	Reasonably Foreseeable Reasonably Foreseeable Reasonably Foreseeable Reasonably Foreseeable Near Certain Near Certain Reasonably Foreseeable Reasonably Foreseeable More than Likely Reasonably Foreseeable Near Certain Reasonably Foreseeable Reasonably Foreseeable	C3 C	Residential Residential Residential Residential Residential Residential Residential Residential Residential Residential Residential Residential	Dwellings Dwellings Beds Dwellings	20 (1) 50 (1) 11 (1) 302 (220 (1) 15 (20 (1) 10 (1) 20 (1) 5 (1) 6 (20 (1) 10 (1) 20 (1) 10 (1) 20 (1) 10 (1) 20 (1) 10 (0 100 0 20 0 50 0 11 302 0 220 0 220 0 20 0 10 0 20 0 5 0 20 0 20	0 0 0 0 0 0 0 0 0 0 0 0	100 20 50 111 302 220 15 20 10 20 5 6	12 2 6 1 37 27 2 2 2 1 1 2 1	14 33 3 7 7 16 2 4 44 99 32 72 2 5 3 7 1 3 3 7 1 2 1 2 3 7	36 7 18 4 108 78 5 7 4 7 2 2 2	14 3 7 2 42 31 2 3 1 3 1 1 3	15 3 7 2 44 32 2 3 1 1 3 1	448 100 224 5 444 005 7 110 5 110 2 3	6 14 3 85 62 4 6 3 6 1 2	10 24 5 144 105 7 10 5 10 2 3	0 0 0 1 1 1 0 0 0 0 0	0 1 1 0 0 0 0 0	0 0 1 1 0 0 0 0 0	0 0 1 1 1 0 0 0 0	0 0 1 1 0 0 0 0 0	0 0 1 0 0 0 0 0 0 0	0 0 2 2 2 0 0 0 0 0 0 0 0 0 0 0 0 0 0 0	0 0 0 0 0 0 2 2 2 1 1 0 0 0 0 0 0 0 0 0 0
C6 C7 C8 C9 C10 C11 C12 C13 C14 C15 C16	R23 C22 - Halls18/01315/F CC17a15/01927/O (new full consent post April R16 CC2 CC3 CC3 CC1 16/01266/F 08/00671/F R14 (part06/00166/F	Aylsham Road, 261-277 (3) Aylsham Road, 261-277 (3) Aylsham Road, Former Pupil Referral Unit (3) Barn Road Car Park (3) 2 Barrack Street - CC17a St James Place (1a) New outine pp Barrack Street, 126-128 Ber Street 147-153 (3) Ber Street, 10-14 (3) Ber Street, 10-14 (3) Ber Street, 1-13-119 (Scotts Yard) Ber Street, 173-119 (Scotts Yard) Bethel Street, 59, Labour Club site (1a) Bishop Bridge Road, 29-31 (Box and Barrell Site) (1a) Bishop Bridge Road, Egyptian Road and Ketts Hill, land at (3)	Norwich Norwich Norwich Norwich Norwich Norwich Norwich Norwich Norwich Norwich Norwich Norwich Norwich	Reasonably Foreseeable Reasonably Foreseeable Reasonably Foreseeable Reasonably Foreseeable Near Certain Near Certain Reasonably Foreseeable Reasonably Foreseeable More than Likely Reasonably Foreseeable Near Certain Reasonably Foreseeable Reasonably Foreseeable	C3 C	Residential	Dwellings Dwellings Beds Dwellings	20 () 50 () 11 () 302 () 220 () 6 () 15 () 6 () 6 () 6 () 6 () 7 (0 100 0 20 20 0 50 50 6 6 0 20 30 30 30 30 50 50 50 50 50 50 50 50 50 50 50 50 50	0 0 0 0 0 0 0 0 0 0 0 0	100 20 50 11 302 220 15 20 10 20 5 6 20 30	12 2 6 1 37 27 2 2 2 1 1 2 1 1 2	14 33 3 7 7 16 2 4 44 99 32 72 2 5 3 7 1 3 3 7 1 2 1 2 3 7 4 10	36 7 18 4 108 78 5 7 4 7 2 2 2 7	14 3 7 2 42 31 2 3 1 3 1 3 1 3 4	15 3 7 2 44 32 2 3 1 3 1 1 3 4	448 100 224 5 444 005 7 100 5 110 2 3 3 110	6 14 3 85 62 4 6 3 6 1 2 6 8	10 24 5 144 105 7 10 5 10 2 3 10	0 0 0 1 1 1 0 0 0 0 0	0 1 1 0 0 0 0 0 0	0 0 1 1 1 0 0 0 0 0	0 0 1 1 0 0 0 0 0 0 0	0 0 1 1 0 0 0 0 0 0	0 0 1 1 0 0 0 0 0 0 0	0 0 2 2 2 0 0 0 0 0 0 0 0 0 0 0 0 0 0 0	0 0 0 0 0 0 0 0 0 0 0 0 0 0 0 0 0 0 0
C6 C7 C8 C9 C10 C11 C12 C13 C14 C15 C16 C17	R23 C22 - Halls18/01315/F CC17a15/01927/O (new full consent post April R16 CC2 CC3 CC1 16/01266/F 08/00671/F R14 (part06/00166/F R15 R14 (part) 18/00081/DEM R42	Aylsham Road, 261-277 (3) Aylsham Road, Former Pupil Referral Unit (3) Barn Road Car Park (3) 2 Barrack Street - CC17a St James Place (1a) New outine pp Barrack Street - 126-128 Ber Street 147-153 (3) Ber Street, 10-14 (3) Ber Street, 10-14 (3) Ber Street, 10-19 (3) Ber Street, 113-119 (Scotts Yard) Bethel Street, 19, Labour Club site (1a) Bishop Bridge Road, 29-31 (Box and Barrell Site) (1a) Bishop Bridge Road, Egyptian Road and Ketts Hill, Iand at (3) Bishop Bridge Road, Ind east of (1a and 3) excl 29-31 Bishop Brid Bluebell Road, Bartram Mowers site (3, part 6b)	Norwich	Reasonably Foreseeable Reasonably Foreseeable Reasonably Foreseeable Reasonably Foreseeable Near Certain Reasonably Foreseeable Reasonably Foreseeable Reasonably Foreseeable Nore than Likely Reasonably Foreseeable Near Certain Reasonably Foreseeable Reasonably Foreseeable Reasonably Foreseeable Reasonably Foreseeable Reasonably Foreseeable Reasonably Foreseeable	C3 C	Residential	Dwellings Dwellings Dwellings Beds Dwellings	20 1 20 1 20 20 20 20 20	0 100 0 20 20 0 5 50 0 50 6 6 6 0 20 0 30 0 30 0 50 0 6 50 0 0 10 0 0 10 0 0 0 0 0 0 0 0 0 0 0	0 0 0 0 0 0 0 0 0 0 0 0 0	100 20 50 111 302 220 15 20 10 20 5 6 20 30 30 66	12 2 6 1 1 37 27 2 2 2 1 1 2 1 1 2 4 4	14 33 3 7 7 16 2 4 44 99 32 72 2 5 3 7 1 2 3 7 1 2 3 7 4 10 10 22	36 7 18 4 108 78 5 7 4 7 2 2 7 111 111 23	14 3 7 2 42 31 2 3 1 1 3 1 1 1 3 4 4 4	15 3 7 2 444 32 2 3 1 1 3 1 1 3 4 4 4	48 10 24 5 44 05 7 10 5 10 22 3 10 14 14 14	6 14 3 85 62 4 6 3 6 1 2 6 8 8 8	10 24 5 144 105 7 10 5 10 2 3 10 10 14 14 14	0 0 0 1 1 1 0 0 0 0 0 0 0 0 0 0 0 0	0 1 1 0 0 0 0 0 0 0 0 0 0 0 0 0 0 0	0 0 1 1 1 0 0 0 0 0 0 0	0 0 0 1 1 1 0 0 0 0 0 0 0 0 0 0	0 0 1 1 0 0 0 0 0 0 0 0	0 0 0 1 0 0 0 0 0 0 0 0 0 0 0 0 0 0 0	0 0 2 2 2 0 0 0 0 0 0 0 0 0 0 0 0 0 0 0	0 0 0 0 0 0 2 2 2 1 1 0 0 0 0 0 0 0 0 0 0
C6 C7 C8 C9 C10 C11 C12 C13 C14 C15 C16 C17 C18 C19	R23 C22 - Halls18/01315/F CC17a15/01927/O (new full consent post April R16 CC2 CC3 CC1 16/01266/F 08/00671/F R14 (part06/00166/F R15 R14 (part) 18/00081/DEM R42 R37	Aylsham Road, 261-277 (3) Aylsham Road, 261-277 (3) Aylsham Road, Former Pupil Referral Unit (3) Barn Road Car Park (3) 2 Barrack Street - CC17a St James Place (1a) New outine pp Barrack Street, 126-128 Ber Street 147-153 (3) Ber Street, 10-14 (3) Ber Street, 10-14 (3) Ber Street, 1-13-119 (Scotts Yard) Ber Street, 113-119 (Scotts Yard) Bethel Street, 59, Labour Club site (1a) Bishop Bridge Road, 29-31 (Box and Barrell Site) (1a) Bishop Bridge Road, Eyghtian Road and Ketts Hill, land at (3) Bishop Bridge Road, Land east of (1a and 3) excl 29-31 Bishop Brid Bluebell Road, Bartram Mowers site (3, part 6b) Bowthorpe Road, Norwich Community Hospital Site (3)	Norwich	Reasonably Foreseeable Reasonably Foreseeable Reasonably Foreseeable Reasonably Foreseeable Near Certain Near Certain Reasonably Foreseeable Reasonably Foreseeable More than Likely Reasonably Foreseeable	C3 C	Residential	Dwellings Dwellings Beds Dwellings Beds Dwellings	20 1 20 50 50 50 50 50 50 50	0 100 100 100 100 100 100 100 100 100 1	0 0 0 0 0 0 0 0 0 0 0 0 0 0 0 0 0 0 0	100 20 50 111 302 220 15 20 10 20 5 6 20 30 30 30 80	12 2 6 1 37 27 2 2 1 2 1 2 4 4 4 8	14 33 3 7 7 16 2 4 44 99 32 72 2 5 3 7 1 3 3 7 1 2 1 2 1 2 4 10 4 10 4 10 2 26	36 7 18 4 108 78 5 7 4 4 7 2 2 7 11 11 11 23 28	14 3 7 2 42 31 2 3 1 1 3 1 1 3 4 4 4 9	15 3 7 2 444 32 2 3 3 1 1 3 1 1 1 3 4 4 4 10 10 10 10 10 10 10 10 10 10 10 10 10	48 10 24 5 44 05 7 7 10 5 10 2 2 3 10 11 4 11 4 33 1 38 10 10 10 10 10 10 10 10 10 10 10 10 10	6 14 3 85 662 4 6 3 6 1 1 2 6 8 8 8 19 23	10 24 5 144 105 7 10 5 10 2 3 10 14 14 14 31 38	0 0 0 1 1 1 0 0 0 0 0 0 0 0 0 0 0 0 0	0 1 1 0 0 0 0 0 0 0 0 0 0 0 0 0 0 0 0 0	0 0 1 1 1 0 0 0 0 0 0 0 0	0 0 1 1 0 0 0 0 0 0 0	0 0 1 1 1 0 0 0 0 0 0 0 0 0 0 0 0 0 0 0	0 0 0 1 0 0 0 0 0 0 0 0 0 0 0 0 0 0 0 0	0 0 0 2 2 2 0 0 0 0 0 0 0 0 0 0 0 0	0 0 0 0 0 0 0 0 0 0 0 0 0 0 0 0 0 0 0
C6 C7 C8 C9 C10 C11 C11 C12 C13 C14 C15 C16 C17 C18 C19 C20 C21	R23 C22 - Halls18/01315/F CC17a15/01927/O (new full consent post April R16 CC2 CC3 CC1 Id/01266/F 08/00671/F R14 (part)06/00166/F R15 R14 (part) 8/00081/DEM R42 R37 R9 12/00875/O 18/01879/F	Ayisham Road, 261-277 (3) Ayisham Road, Former Pupil Referral Unit (3) Barn Road Car Park (3) 2 Barrack Street - CC17a St James Place (1a) New outline pp Barrack Street - CC17a St James Place (1a) New outline pp Barrack Street - (126-128 Ber Street 147-153 (3) Ber Street, 10-14 (3) Ber Street, 10-14 (3) Ber Street, 10-14 (3) Ber Street, 113-119 (Scotts Yard) Bethel Street, 59, Labour Club site (1a) Bishop Bridge Road 2, 9-31 (Box and Barrell Site) (1a) Bishop Bridge Road 2, 9-31 (Box and Barrell Site) (1a) Bishop Bridge Road 2, 160 (Box and Barrell Site) (1a) Bishop Bridge Road, 1and east of (1a and 3) excl 29-31 Bishop Brid Bluebell Road, Bartram Mowers site (3, part 6b) Bowthorpe Road, Norwich Community Hospital Site (3) Bracondale, Deal Ground (1a) excludes May Gurney/Carrow Yacht Bullard Road - Catton Housing Offices	Norwich	Reasonably Foreseeable Reasonably Foreseeable Reasonably Foreseeable Reasonably Foreseeable Near Certain Reasonably Foreseeable Reasonably Foreseeable Reasonably Foreseeable Nore than Likely Reasonably Foreseeable Near Certain Reasonably Foreseeable Reasonably Foreseeable Reasonably Foreseeable Reasonably Foreseeable Reasonably Foreseeable Reasonably Foreseeable	C3 C	Residential	Dwellings Dwellings Dwellings Beds Dwellings	20 1 20 1 20 20 20 20 20	0 100 100 100 100 100 100 100 100 100 1	0 0 0 0 0 0 0 0 0 0 0 0 0	100 20 50 111 302 220 15 20 10 20 5 6 20 30 30 66	12 2 6 1 37 27 2 2 1 1 2 1 1 2 4 4 4 8 10 6 6 7	14 33 3 7 7 16 2 4 44 99 32 72 2 5 3 7 1 3 3 7 1 2 1 2 1 2 3 7 4 10 4 10 10 22 12 26 79 181	36 7 7 18 4 108 7 7 4 7 2 2 2 7 111 111 23 28 196 2	14 3 7 2 42 31 2 3 1 1 3 1 1 1 3 4 4 4	15 3 7 2 44 32 2 3 1 1 3 4 4 4 10 12 81 1	48 10 24 5 5 44 05 7 10 5 10 2 2 3 10 14 14 14 14 33 8 662 3	6 14 3 85 62 4 6 3 6 1 1 2 6 8 8 8 19 23 156 2	10 24 5 144 105 7 10 5 10 2 2 3 10 14 14 14 31 38 262 3	0 0 0 1 1 1 0 0 0 0 0 0 0 0 0 0 0 0	0 1 1 0 0 0 0 0 0 0 0 0 0 0 0 0 0 0	0 0 1 1 1 0 0 0 0 0 0 0	0 0 0 1 1 1 0 0 0 0 0 0 0 0 0 0	0 0 1 1 0 0 0 0 0 0 0 0	0 0 0 1 0 0 0 0 0 0 0 0 0 0 0 0 0 0 0 0	0 0 0 2 2 0 0 0 0 0 0 0 0 0 0 0 0 0 0	0 0 0 0 0 0 0 0 0 0 0 0 0 0 0 0 0 0 0
C6 C7 C8 C9 C10 C11 C12 C13 C14 C15 C16 C17 C18 C19 C20	R23 C22 - Halls18/01315/F CC2 - Halls18/01315/F CC2 CC2 CC3 CC1 16/0126/F 08/00671/F R14 (part06/00166/F R15 R14 (part) 18/00081/DEM R42 R37 R9 12/00875/O 18/01879/F GNLP3053	Aylsham Road, 261-277 (3) Aylsham Road, 261-277 (3) Aylsham Road, Former Pupil Referral Unit (3) Barn Road Car Park (3) 2 Barrack Street - CC17a St James Place (1a) New outine pp Barrack Street, 126-128 Ber Street 147-153 (3) Ber Street, 10-14 (3) Ber Street, 10-14 (3) Ber Street, 10-14 (3) Ber Street, 1-13-119 (Scotts Yard) Bethel Street, 59, Labour Club site (1a) Bishop Bridge Road, 29-31 (Box and Barrell Site) (1a) Bishop Bridge Road, Egyptian Road and Ketts Hill, land at (3) Bishop Bridge Road, Land east of (1a and 3) excl 29-31 Bishop Brid Bluebell Road, Bartram Mowers site (3, part 6b) Bowthorpe Road, Norwich Community Hospital Site (3) Bracondale, Deal Ground (1a) excludes May Gurney/Carrow Yacht Bullard Road - Catton Housing Offices Carrow Works	Norwich	Reasonably Foreseeable Reasonably Foreseeable Reasonably Foreseeable Reasonably Foreseeable Near Certain Near Certain Reasonably Foreseeable Reasonably Foreseeable Reasonably Foreseeable More than Likely Reasonably Foreseeable Near Certain Reasonably Foreseeable Reasonably Foreseeable Reasonably Foreseeable Reasonably Foreseeable Reasonably Foreseeable Reasonably Foreseeable Nore than Likely Reasonably Foreseeable Reasonably Foreseeable Reasonably Foreseeable Reasonably Foreseeable Reasonably Foreseeable Reasonably Foreseeable	C3 C	Residential	Dwellings Dwellings Dwellings Beds Dwellings	20 1 20 1 302 302 302 303 303 303 304 305	0 100 100 100 100 100 100 100 100 100 1	0 0 0 0 0 0 0 0 0 0 0 0 0 0 0 0 0 0 0	100 20 50 50 111 302 220 15 20 10 20 5 6 6 20 30 30 66 80 5550 6	12 2 6 1 37 27 2 2 2 1 1 2 1 1 2 4 4 4 8 10 6 6 1 1 37 1 1 1 1 1 1 1 1 1 1 1 1 1 1 1 1	14 33 3 7 7 16 2 4 44 99 32 72 2 5 3 7 1 3 3 7 1 2 1 2 1 2 1 0 4 10 4 10 10 22 26 79 181 1 2 173 395	36 7 7 18 4 108 78 5 7 4 7 2 2 7 7 11 11 23 28 196 2	14 3 7 2 42 31 2 3 1 1 3 1 1 3 4 4 9 11 76 1 1 166	15 3 7 7 2 444 32 2 3 3 1 1 1 1 3 3 4 4 4 4 110 112 81 1176	48 10 24 5 5 44 05 7 10 5 10 2 2 3 10 11 14 14 14 31 38 8 662 3 77	6 14 3 85 62 4 6 6 3 6 1 2 6 8 8 19 23 156 2 3	10 24 5 144 105 7 10 5 10 2 3 10 14 14 14 31 38 262 3 571	0 0 0 1 1 1 0 0 0 0 0 0 0 0 0 0 0 0 0 0	0 1 1 0 0 0 0 0 0 0 0 0 0 0 0 0 0 0 0 0	0 0 0 1 1 1 0 0 0 0 0 0 0 0 0 0 0 0 0 0	0 0 1 1 1 0 0 0 0 0 0 0 0 0 0 0 0 0 0 0	0 0 1 1 1 0 0 0 0 0 0 0 0 0 0 0 0 0 0 0	0 0 0 1 1 0 0 0 0 0 0 0 0 0 0 0 0 0 0 0	0 0 0 2 2 2 0 0 0 0 0 0 0 0 0 0 0 0 0 0	0 0 0 0 0 0 0 0 0 0 0 0 0 0 0 0 0 0 0
C6 C7 C8 C9 C10 C11 C12 C13 C14 C15 C16 C17 C18 C19 C20 C21 C22 C23	R23 C22 - Halls18/01315/F CC17a15/01927/O (new full consent post April R16 CC2 CC3 CC1 Id/01266/F 08/00671/F R14 (part)06/00166/F R15 R14 (part) 8/00081/DEM R42 R37 R9 12/00875/O 18/01879/F	Ayisham Road, 261-277 (3) Ayisham Road, Former Pupil Referral Unit (3) Barn Road Car Park (3) 2 Barrack Street - CC17a St James Place (1a) New outline pp Barrack Street - CC17a St James Place (1a) New outline pp Barrack Street - (126-128 Ber Street 147-153 (3) Ber Street, 10-14 (3) Ber Street, 10-14 (3) Ber Street, 10-14 (3) Ber Street, 113-119 (Scotts Yard) Bethel Street, 59, Labour Club site (1a) Bishop Bridge Road 2, 9-31 (Box and Barrell Site) (1a) Bishop Bridge Road 2, 9-31 (Box and Barrell Site) (1a) Bishop Bridge Road 2, 160 (Box and Barrell Site) (1a) Bishop Bridge Road, 1and east of (1a and 3) excl 29-31 Bishop Brid Bluebell Road, Bartram Mowers site (3, part 6b) Bowthorpe Road, Norwich Community Hospital Site (3) Bracondale, Deal Ground (1a) excludes May Gurney/Carrow Yacht Bullard Road - Catton Housing Offices	Norwich	Reasonably Foreseeable Reasonably Foreseeable Reasonably Foreseeable Reasonably Foreseeable Near Certain Reasonably Foreseeable Reasonably Foreseeable Reasonably Foreseeable Reasonably Foreseeable Near Certain Reasonably Foreseeable	C3 C	Residential	Dwellings Dwellings Dwellings Beds Dwellings	20 1 20 1 11 11 11 11 11	0 100 100 100 100 100 100 100 100 100 1	0 0 0 0 0 0 0 0 0 0 0 0 0 0 0 0 0 0 0	100 20 50 111 302 220 15 20 10 20 5 6 20 30 30 66 80 5550	12 2 6 1 37 27 2 2 1 1 2 2 1 1 2 4 4 4 8 10 67 1	14 33 3 7 7 16 2 4 44 99 32 72 2 5 3 7 1 3 3 7 1 2 1 2 1 2 3 7 4 10 4 10 10 22 12 26 79 181	36 7 7 18 4 108 78 5 7 7 4 4 7 2 2 2 7 111 111 23 28 28 24 27 22 24 27	14 3 7 2 42 31 2 3 1 1 3 1 1 3 4 4 4 9 111 76	15 3 7 2 44 43 2 2 3 1 1 1 1 1 10 12 81 1 176 9	48 10 24 5 5 44 05 7 10 5 10 2 2 3 10 14 14 14 14 33 8 662 3	6 14 3 85 62 4 6 6 3 6 6 1 2 6 8 8 19 23 156 2 3 3 156 2	10 24 5 144 105 7 10 5 10 2 2 3 10 14 14 14 31 38 262 3	0 0 0 1 1 1 0 0 0 0 0 0 0 0 0 0 0 0 0 0	0 1 1 0 0 0 0 0 0 0 0 0 0 0 0 0 0 0 0 0	0 0 0 1 1 0 0 0 0 0 0 0 0 0 0 0 0 0 0 0	0 0 1 1 1 0 0 0 0 0 0 0 0 0 0 0 0 0 0 0	0 0 1 1 1 0 0 0 0 0 0 0 0 0 0 0 0 0 0 0	0 0 0 0 0 0 0 0 0 0 0 0 0 0 0 0 0 0 0	0 0 0 2 2 2 0 0 0 0 0 0 0 0 0 0 0 0 0 0	0 0 0 0 0 0 0 0 0 0 0 0 0 0 0 0 0 0 0
C6 C7 C8 C9 C10 C11 C12 C13 C14 C15 C16 C17 C18 C19 C20 C21 C22 C23 C24 C25	R23 C22 - Halls18/01315/F CC17a15/01927/O (new full consent post April R16 CC2 CC3 CC1 16/01266/F 08/00671/F R14 (part06/00166/F R15 R14 (part) 18/00081/DEM R42 R37 R9 12/00875/O 18/01879/F GNLP3063 18/00830/PDD 17/01482/F 13/01686/F18/01749/F 622813-308517	Aylsham Road, 261-277 (3) Aylsham Road, 261-277 (3) Aylsham Road, Former Pupil Referral Unit (3) Barn Road Car Park (3) 2 Barrack Street - CC17a St James Place (1a) New outine pp Barrack Street, 126-128 Ber Street 147-153 (3) Ber Street, 10-14 (3) Ber Street, 10-14 (3) Ber Street, 10-14 (3) Ber Street, 113-119 (Scotts Yard) Bethel Street, 59, Labour Club site (1a) Bishop Bridge Road, 29-31 (Box and Barrell Site) (1a) Bishop Bridge Road, 19-31 (Box and Barrell Site) (1a) Bishop Bridge Road, Land east of (1a and 3) excl 29-31 Bishop Brid Bluebell Road, Bartram Mowers site (3, part 6b) Bowthorpe Road, Norwich Community Hospital Site (3) Bracondale, Deal Ground (1a) excludes May Gurney/Carrow Yacht Bullard Road - Catton Housing Offices Carrow Works Cattle Market Street, 23, St Peters House (5) Cattle Market Street, 24 (permission) City Hall, land to the rear (3)	Norwich Norwic	Reasonably Foreseeable Reasonably Foreseeable Reasonably Foreseeable Reasonably Foreseeable Near Certain Reasonably Foreseeable Reasonably Foreseeable Reasonably Foreseeable More than Likely Reasonably Foreseeable	C3 C	Residential	Dwellings Dwellings Beds Dwellings Beds Dwellings	20	0 100 100 100 100 100 100 100 100 100 1	0 0 0 0 0 0 0 0 0 0 0 0 0 0 0 0 0 0 0	100 20 50 50 11 302 220 15 20 10 20 5 6 6 20 30 30 66 6 80 550 6 1200 61 9	12 2 6 1 37 27 2 2 2 1 1 2 2 4 4 4 8 8 10 67 1 1 1 1 1 1 1 1 2 7	14 33 3 7 7 16 2 4 44 99 32 72 2 5 3 7 1 3 3 7 1 2 1 2 1 2 1 2 2 6 79 181 1 2 10 22 26 79 11 3 7 7 1 0 1 0 1 0 1 0 1 0 1 0 1 0 1 0	36 7 7 18 4 108 78 5 7 4 7 2 2 7 7 111 23 28 196 2 2 2 7 7	14 3 7 2 42 31 2 3 1 1 3 1 1 3 4 4 4 9 11 166 8 1 1 3	15 3 7 2 44 44 32 2 2 3 1 1 3 4 4 4 10 12 81 11 11 11 11 11 11 17 6 9 9	48 10 24 5 44 05 7 10 5 10 2 3 10 14 14 14 31 33 8662 3 3772 29 4 10	6 14 3 85 62 4 6 6 3 6 1 1 2 6 8 8 8 156 2 2 340 17 3 3 6 6	10 24 5 144 105 7 10 5 10 2 3 10 14 14 31 38 262 3 571 29 4	0 0 0 1 1 1 0 0 0 0 0 0 0 0 0 0 0 0 0 0	0 1 1 0 0 0 0 0 0 0 0 0 0 0 0 0 0 0 0 0	0 0 1 1 1 0 0 0 0 0 0 0 0 0 0 0 0 0 0 0	0 0 0 1 1 0 0 0 0 0 0 0 0 0 0 0 0 0 0 0	0 0 1 1 1 0 0 0 0 0 0 0 0 0 0 0 0 0 0 0	0 0 0 1 1 0 0 0 0 0 0 0 0 0 0 0 0 0 0 0	0 0 0 2 2 2 0 0 0 0 0 0 0 0 0 0 0 0 0 0	0 0 0 0 0 0 0 0 0 0 0 0 0 0 0 0 0 0 0
C6 C7 C8 C9 C10 C11 C12 C13 C14 C15 C16 C17 C18 C19 C20 C21 C22 C22	R23 C22 - Halls18/01315/F CC17a15/01927/O (new full consent post April R16 CC2 CC3 CC3 CC1 16/01266/F 08/00671/F R14 (part) 68/00081/DEM R42 R37 R9 12/00875/O 18/01879/F GNLP3053 18/00380/PDD 17/01482/F 13/01686/F18/01749/F	Aylsham Road, 261-277 (3) Aylsham Road, Former Pupil Referral Unit (3) Barn Road Car Park (3) 2 Barrack Street - CC17a St James Place (1a) New outine pp Barrack Street - 126-128 Ber Street 17-153 (3) Ber Street, 10-14 (3) Ber Street, 10-14 (3) Ber Street, 10-14 (3) Ber Street, 113-119 (Scotts Yard) Bethel Street, 19, Labour Club site (1a) Bishop Bridge Road, 2-9-31 (Box and Barrell Site) (1a) Bishop Bridge Road, 2-9-31 (Box and Barrell Site) (1a) Bishop Bridge Road, 19, 191 (Box and Barrell Site) (1a) Bishop Bridge Road, 191 (Box and Barrell Site) (1a) Bishop Bridge Road, 191 (Box and Barrell Site) (1a) Bishop Bridge Road, 191 (Box and Barrell Site) (1a) Bishop Bridge Road, 191 (Box and Barrell Site) (1a) Bishop Bridge Road, 191 (Box and Barrell Site) (1a) Bishop Bridge Road, 191 (Box and Barrell Site) (1a) Bishop Bridge Road, 191 (Box and Barrell Site) (1a) Bishop Bridge Road, 191 (Box and Barrell Site) (1a) Bishop Bridge Road, 2-31 (Box and Barrell Site) (1a) Bishop Bridge Road, 2-31 (Box and Barrell Site) (1a) Bishop Bridge Road, 2-31 (Box and Barrell Site) (1a) Bishop Bridge Road, 2-31 (Box and Barrell Site) (1a) Bishop Bridge Road, 2-31 (Box and Barrell Site) (1a) Bishop Bridge Road, 2-31 (Box and Barrell Site) (1a) Bishop Bridge Road, 2-31 (Box and Barrell Site) (1a) Bishop Bridge Road, 2-31 (Box and Barrell Site) (1a) Bishop Bridge Road, 2-31 (Box and Barrell Site) (1a) Bishop Bridge Road, 2-31 (Box and Barrell Site) (1a)	Norwich Norwic	Reasonably Foreseeable Reasonably Foreseeable Reasonably Foreseeable Near Certain Near Certain Reasonably Foreseeable Reasonably Foreseeable Reasonably Foreseeable More than Likely Reasonably Foreseeable Near Certain Reasonably Foreseeable Reasonably Foreseeable Reasonably Foreseeable Reasonably Foreseeable Reasonably Foreseeable Reasonably Foreseeable More than Likely Reasonably Foreseeable Near Certain Hypothetical Near Certain Near Certain Reasonably Foreseeable	C3 C	Residential	Dwellings Dwellings Dwellings Beds Dwellings Beds Dwellings	20 1 20 1 11 11 11 11 11	0 100 100 100 100 100 100 100 100 100 1	0 0 0 0 0 0 0 0 0 0 0 0 0 0 0 0 0 0 0	100 20 50 11 302 220 15 20 10 20 5 6 6 80 550 6 1200 61	12 2 6 1 37 27 2 2 1 1 2 4 4 4 4 8 8 10 67 1 1 145 7 7	14 33 3 7 7 16 2 4 444 99 32 72 2 5 3 7 1 3 3 7 1 2 1 2 3 7 4 10 10 22 12 26 79 181 1 2 173 395 1 2 173 395 1 3 1 3 1 3 1 3 1 3 1 1 2 1 3 1 1 2 1 1 2 2 3 3 7 4 10 10 22 11 2 12 3 13 3 14 10 15 7 16 7 17 9 18 1 1 3 1 3 1 3 1 1 2 1 1 2 2 3 3 7 4 10 10 2 10 2 10 3 10	36 7 7 18 4 108 78 5 7 7 4 4 7 2 2 2 7 111 112 23 28 29 2 427 22 2 2 3 3 7 7	14 3 7 2 42 31 2 3 1 1 3 1 1 3 4 4 4 9 9 11 166 8 1	15 3 7 2 44 32 2 3 1 1 3 1 1 1 3 4 4 4 10 12 81 1 176 9 1	48 10 224 5 5 444 05 5 10 2 2 3 3 10 14 4 14 131 338 8 662 3 3 772 229 4 1 10 4 4	6 14 3 85 62 4 6 3 6 1 1 2 6 8 8 8 19 23 156 2 2 3 340 17 3 6 6 2	10 24 5 144 105 7 10 5 10 2 3 10 14 14 14 31 38 262 3 3 571 29 4	0 0 0 1 1 1 0 0 0 0 0 0 0 0 0 0 0 0 0 0	0 1 1 1 0 0 0 0 0 0 0 0 0 0 0 0 0 0 0 0	0 0 0 1 1 1 0 0 0 0 0 0 0 0 0 0 0 0 0 0	0 0 0 1 1 1 0 0 0 0 0 0 0 0 0 0 0 0 0 0	0 0 1 1 1 0 0 0 0 0 0 0 0 0 0 0 0 0 0 0	0 0 0 1 0 0 0 0 0 0 0 0 0 0 0 0 0 0 0 0	0 0 0 2 2 2 0 0 0 0 0 0 0 0 0 0 0 0 0 0	0 0 0 0 0 0 0 0 0 0 0 0 0 0 0 0 0 0 0
C6 C7 C8 C9 C10 C11 C12 C13 C14 C15 C16 C17 C18 C19 C20 C21 C22 C23 C24 C25 C26 C27 C28	R23 C22 - Halls18/01315/F C22 - Halls18/01315/F CC17a15/01927/O (new full consent post April R16 CC2 CC3 CC1 16/01266/F 08/00671/F R14 (part06/00166/F R15 R14 (part) 18/00081/DEM R42 R37 R9 12/00875/O 18/01879/F GNLP3053 18/00830/PDD 17/01482/F 13/01686/F18/01749/F 622813-308517 16/01951/F R7	Alysham Road, 261-277 (3) Alysham Road, Former Pupil Referral Unit (3) Barn Road Car Park (3) 2 Barrack Street - CC17a St James Place (1a) New outine pp Barrack Street, 126-128 Ber Street, 126-128 Ber Street, 10-14 (3) Ber Street, 10-14 (3) Ber Street, 10-19 (3) Ber Street, 10-19 (3) Ber Street, 10-19 (3) Ber Street, 133-119 (Scotts Yard) Bethel Street, 59, Labour Club site (1a) Bishop Bridge Road, 29-31 (Box and Barrell Site) (1a) Bishop Bridge Road, 29-31 (Box and Barrell Site) (1a) Bishop Bridge Road, Egyptian Road and Ketts Hill, Land at (3) Bishop Bridge Road, Indeast of (1a and 3) excl 29-31 Bishop Brid Bluebell Road, Bartram Mowers site (3, part 6b) Bowthorpe Road, Norwich Community Hospital Site (3) Bracondale, Deal Ground (1a) excludes May Gurney/Carrow Yacht Bullard Road - Catton Housing Offices Carrow Works Cartle Market Street, 24 (permission) City Hall, land to the rear (3) Church Lane, 2 and Eaton Street, 18 Citly Road, 24, John Youngs Ltd (3) The Close, Ferry Lane Garages	Norwich	Reasonably Foresseable Reasonably Foresseable Reasonably Foresseable Near Certain Near Certain Reasonably Foresseable Reasonably Foresseable Reasonably Foresseable Reasonably Foresseable Near Certain Reasonably Foresseable Reasonably Foresseable Reasonably Foresseable Reasonably Foresseable Reasonably Foresseable Reasonably Foresseable More than Likely Reasonably Foresseable Near Certain Near Certain Near Certain Reasonably Foresseable Near Certain Reasonably Foresseable Reasonably Foresseable Near Certain Reasonably Foresseable Near Certain Reasonably Foresseable	C3 C	Residential	Dwellings Dwellings Dwellings Beds Dwellings Beds Dwellings	20 1 20 1 1 1 1 1 1 1 1 1	0 100 100 100 100 100 100 100 100 100 1	0 0 0 0 0 0 0 0 0 0 0 0 0 0 0 0 0 0 0	100 20 50 11 302 220 15 20 10 20 5 6 6 20 30 30 66 6 80 550 6 1200 61 1200 61 7	12 2 6 6 1 37 27 2 2 1 1 2 2 1 1 1 4 4 4 8 8 10 66 6 7 7 7 7 1 1 1 1 1 1 1 1 1 1 1 1 1	14 33 3 7 7 16 2 4 444 99 32 72 2 5 3 7 1 3 3 7 1 2 1 2 1 2 3 7 4 10 4 10 4 10 10 22 2 26 79 181 1 2 11 2 26 79 181 1 3 3 7 4 10 4 10 5 7 6 7 7 8 8 9 9 9 9 9 9 9 9 9 9 9 9 9 9	36 7 7 18 4 108 78 5 7 4 7 2 2 2 7 7 111 111 23 28 196 2 2 427 22 3 3 7	14 3 7 2 42 31 2 3 1 1 3 4 4 9 11 76 1 1 166 8 1 3 1 6 1	15 3 7 2 44 44 32 2 2 3 1 1 3 3 1 1 1 1 1 1 1 1 1 1 1	188 100 101 101 101 101 101 101 101 101	6 14 3 85 62 4 6 6 3 3 6 6 1 2 6 8 8 8 19 23 156 2 2 3 340 117 3 6 6 2 13 2 2 13 2 2	10 24 5 144 105 7 10 10 2 3 3 114 14 14 13 38 262 3 3 571 29 4 10 4 4 21 3 3	0 0 0 1 1 1 0 0 0 0 0 0 0 0 0 0 0 0 0 0	0 1 1 0 0 0 0 0 0 0 0 0 0 0 0 0 0 0 0 0	0 0 0 1 1 1 0 0 0 0 0 0 0 0 0 0 0 0 0 0	0 0 0 1 1 1 0 0 0 0 0 0 0 0 0 0 0 0 0 0	0 0 1 1 1 0 0 0 0 0 0 0 0 0 0 0 0 0 0 0	0 0 0 1 0 0 0 0 0 0 0 0 0 0 0 0 0 0 0 0	0 0 0 2 2 2 0 0 0 0 0 0 0 0 0 0 0 0 0 0	0 0 0 0 0 0 0 0 0 0 0 0 0 0 0 0 0 0 0
C6 C7 C8 C9 C10 C11 C12 C13 C14 C15 C16 C17 C18 C19 C20 C21 C22 C23 C24 C25 C26 C27 C28 C29	R23 C22 - Halls18/01315/F C22 - Halls18/01315/F CC17a15/01927/O (new full consent post April R16 CC2 CC3 CC1 CC1 CC3 CC7 CC6 CC7 CC8 CC8 CC9 CC9 CC9 CC9 CC9 CC9 CC9 CC9	Aylsham Road, 261-277 (3) Aylsham Road, Former Pupil Referral Unit (3) Barn Road Car Park (3) 2 Barrack Street - CC17a St James Place (1a) New outine pp Barrack Street - CC17a St James Place (1a) New outine pp Barrack Street - (126-128 Ber Street, 126-128 Ber Street, 10-14 (3) Ber Street, 10-14 (3) Ber Street, 10-14 (3) Ber Street, 113-119 (Scotts Yard) Bethel Street, 59, Labour Club site (1a) Bishop Bridge Road, 29-31 (Box and Barrell Site) (1a) Bishop Bridge Road, 19 (Box and Barrell Site) (1a) Bishop Bridge Road, 19 (Box and Barrell Site) (1a) Bishop Bridge Road, 1, and east of (1a and 3) excl 29-31 Bishop Brid Bluebell Road, Bartram Mowers site (3, part 6b) Bowthorpe Road, Norwich Community Hospital Site (3) Bracondale, Deal Ground (1a) excludes May Gurney/Carrow Yacht Bullard Road - Catton Housing Offices Carrow Works Cattle Market Street, 23, St Peters House (5) Cattle Market Street, 24 (permission) City Hall, land to the rear (3) Church Lane, 2 and Eaton Street, 18 City Road, 24, John Youngs Ltd (3) The Close, Ferry Lane Garages Colegate, 51 (The Guild Yard) (5)	Norwich	Reasonably Foreseeable Reasonably Foreseeable Reasonably Foreseeable Reasonably Foreseeable Near Certain Near Certain Reasonably Foreseeable Reasonably Foreseeable Reasonably Foreseeable Near Certain Reasonably Foreseeable More than Likely Reasonably Foreseeable Near Certain Hypothetical Near Certain Reasonably Foreseeable Near Certain	C3 C	Residential	Dwellings Dwellings Beds Dwellings Beds Dwellings	20 1 20 1 11 11 11 11 11	0 100 100 100 100 100 100 100 100 100 1	0 0 0 0 0 0 0 0 0 0 0 0 0 0 0 0 0 0 0	100 20 50 111 302 220 15 20 10 20 5 6 6 20 30 30 30 66 80 550 6 1200 61 1200 61 9 9 9 9 9 9 9 9 9 9 9 9 9 9 9 9 9 9	12 2 6 1 37 27 2 2 1 1 1 2 4 4 4 8 10 67 1 1 145 7 1 1 2 4 4 4 4 1 1 1 1 1 1 1 1 1 1 1 1 1	14 33 3 7 7 16 2 4 44 99 32 72 2 5 3 7 1 3 3 7 1 2 1 2 1 2 2 2 5 3 7 1 2 2 5 3 7 7 1 2 1 2 2 3 7 2 2 5 3 7 1 2 1 2 2 3 7 2 4 10 4 10 2 2 1 2 2 2 5 3 7 7 1 3 3 7 4 10 4 10 5 2 1 2 1 2 1 3 7 7 1 1 2 1 2 1 3 7 7 1 1 2 1 2 1 2 1 3 7 7 1 1 2 1 2 1 2 1 3 7 7 4 10 4 10 7 9 9 181 1 2 1 2 1 3 7 9 1 1 2 1 2 1 3 7 9 1 1 2 1 2 1 2 1 3 7 9 1 1 2 1 2 1 2 1 3 7 9 1 1 2 1 2 1 2 1 3 1 7 1 1 2 1 2 1 3 1 7 1 1 2 1 2 1 3 1 7 1 1 2 1 2 1 3 1 7 1 8 1 9 1 9 1 9 1 9 1 9 1 9 1 9 1 9	36 7 7 18 4 108 7 5 7 7 4 7 2 2 2 7 7 11 11 12 28 196 2 427 22 2 427 22 3 7 7 3 16 2 16 2 2 2 3 17 3 3 4 4 16 4 17 4 4 17 4 17 4 17 4 17 4 17	14 3 7 2 42 31 2 3 1 1 3 1 1 1 3 4 4 4 9 11 166 8 1 3 1 1 1 1 1 1 1 1 1 1 1 1 1	15 3 7 2 44 32 2 3 1 1 3 1 1 1 1 3 4 4 4 1 10 11 17 6 9 1 1 1 1 1 1 1 1 1 1 1 1 1	488 100 244 155 165 165 165 165 165 165 165 165 165	6 14 3 85 62 4 6 6 3 3 6 6 1 2 6 8 8 8 19 23 156 2 2 3 340 117 3 6 6 2 13 2 2 13 2 2	10 24 5 144 105 7 10 5 10 2 3 10 14 14 11 31 38 262 3 571 29 4 10 4 21 3 18	0 0 0 1 1 1 0 0 0 0 0 0 0 0 0 0 0 0 0 0	0 1 1 0 0 0 0 0 0 0 0 0 0 0 0 0 0 0 0 0	0 0 1 1 1 0 0 0 0 0 0 0 0 0 0 0 0 0 0 0	0 0 0 1 1 1 0 0 0 0 0 0 0 0 0 0 0 0 0 0	0 0 1 1 1 0 0 0 0 0 0 0 0 0 0 0 0 0 0 0	0 0 0 1 0 0 0 0 0 0 0 0 0 0 0 0 0 0 0 0	0 0 0 2 2 2 2 0 0 0 0 0 0 0 0 0 0 0 0 0	0 0 0 0 0 0 0 0 0 0 0 0 0 0 0 0 0 0 0
C6 C7 C8 C9 C10 C11 C12 C13 C14 C15 C16 C17 C18 C19 C20 C21 C22 C23 C24 C25 C26 C27 C28 C29 C33	R23 C22 - Halls18/01315/F C22 - Halls18/01315/F CC17a15/01927/O (new full consent post April R16 CC2 CC3 CC1 16/01266/F 08/00671/F R14 (part06/00166/F R15 R14 (part) 18/00081/DEM R42 R37 R9 12/00875/O 18/01879/F GNLP3053 18/00830/PDD 17/01482/F 13/01666/F18/01749/F 622813-308517 16/01951/F R7 18/01079/F 18/01713/PDD 18/00917/O R10	Alysham Road, 261-277 (3) Alysham Road, Former Pupil Referral Unit (3) Barn Road Car Park (3) 2) Barrack Street - CC17a St James Place (1a) New outine pp Barrack Street 1, 26-128 Ber Street, 126-128 Ber Street, 10-14 (3) Ber Street, 10-14 (3) Ber Street, 10-19 (Scotts Yard) Bethel Street, 59, Labour Club site (1a) Bishop Bridge Road, 29-31 (Box and Barrell Site) (1a) Bishop Bridge Road, 29-31 (Box and Barrell Site) (1a) Bishop Bridge Road, Egyptian Road and Ketts Hill, Land at (3) Bishop Bridge Road, Inguest of (1a and 3) excl 29-31 Bishop Bridd Bluebell Road. Bartram Mowers site (3, part 6b) Bowthorpe Road, Norwich Community Hospital Site (3) Bracondale, Deal Ground (1a) excludes May Gurney/Carrow Yacht Bullard Road - Catton Housing Offices Carrow Works Cattle Market Street, 23, St Peters House (5) Cattle Market Street, 24 (permission) City Hall, land to the rear (3) Church Lane, 2 and Eaton Street, 18 City Road, 24, John Youngs Ltd (3) The Close, Ferry Lane Garages Colegate, 51 (The Guild Yard) (5) Constitution Hill, Constitution Motors Cremorne Lane, Utilities Site parts within Norwich (3)	Norwich	Reasonably Foresseable Reasonably Foresseable Reasonably Foresseable Reasonably Foresseable Near Certain Near Certain Reasonably Foresseable Reasonably Foresseable Reasonably Foresseable Near Certain Reasonably Foresseable Near Certain Reasonably Foresseable Near Certain Reasonably Foresseable Near Certain Reasonably Foresseable Near Certain Reasonably Foresseable	C3 C	Residential	Dwellings Dwellings Beds Dwellings Beds Dwellings	20	0 100 100 100 100 100 100 100 100 100 1	0 0 0 0 0 0 0 0 0 0 0 0 0 0 0 0 0 0 0	100 20 50 11 302 220 15 20 10 20 5 6 6 20 30 30 66 80 550 6 1200 61 9 20 8 8 45 7	12 2 6 1 37 27 2 2 1 1 2 2 1 1 2 4 4 4 8 10 67 1 1 145 7	14 33 3 7 7 16 2 4 444 99 32 72 2 5 3 7 1 3 3 7 1 2 1 2 1 2 3 7 4 10 4 10 4 10 10 22 12 26 79 181 1 2 17 2 1 3 3 7 4 10 4 10 5 7 6 7 9 181 1 2 1 3 1 2 2 3 3 7 1 1 2 2 3 3 7 4 10 4 10 5 7 6 7 7 9 181 1 2 2 6 7 9 181 1 3 3 9 5 9 6 15 6 15 6 15 6 15 6 15 6 15 7 12 7 13 8 15 8 1	36 7 7 18 18 4 108 78 5 7 4 7 2 2 7 11 11 23 28 196 2 427 427 22 3 7 3 16 6 2 13 4 36	14 3 7 2 42 31 2 3 1 1 3 4 4 9 11 76 1 1 166 8 1 3 1 6 1	15 3 7 2 44 43 32 2 3 1 1 3 1 1 1 1 1 1 1 1 1 1 1 1 1	488 100 244 155 144 155 155 160 160 160 160 160 160 160 160 160 160	6 14 3 85 62 4 6 6 1 2 6 6 8 8 8 19 15 6 2 3 340 17 7 3 3 6 2 2 10 3 3 3 2 10 3 3 3 3 3 3 3 3 3 3 3 3 3 3 3 3 3 3	10 24 5 144 105 7 10 2 3 10 14 14 11 31 38 262 3 571 12 9 4 1 10 1 10 1 10 1 10 1 10 1 10 1 10	0 0 0 1 1 1 0 0 0 0 0 0 0 0 0 0 0 0 0 0	0 1 1 0 0 0 0 0 0 0 0 0 0 0 0 0 0 0 0 0	0 0 0 1 1 1 1 0 0 0 0 0 0 0 0 0 0 0 0 0	0 0 0 1 1 1 0 0 0 0 0 0 0 0 0 0 0 0 0 0	0 0 0 1 1 1 0 0 0 0 0 0 0 0 0 0 0 0 0 0	0 0 0 1 0 0 0 0 0 0 0 0 0 0 0 0 0 0 0 0	0 0 0 2 2 2 2 0 0 0 0 0 0 0 0 0 0 0 0 0	0 0 0 0 0 0 0 0 0 0 0 0 0 0 0 0 0 0 0
C6 C7 C8 C9 C10 C11 C12 C13 C14 C15 C16 C17 C18 C19 C20 C21 C22 C23 C24 C25 C26 C26 C27 C28 C29 C30 C31 C32	R23 C22 - Halls18/01315/F CC17a15/01927/O (new full consent post April R16 CC2 CC3 CC3 CC1 16/01266/F 08/00671/F R14 (part) 68/00081/DEM R42 R37 R9 12/00875/O 18/01879/F GNLP3053 18/0187	Ayisham Road, 261-277 (3) Ayisham Road, Former Pupil Referral Unit (3) Barn Road Car Park (3) 2 Barrack Street - CC17a St James Place (1a) New outline pp Barrack Street - CC17a St James Place (1a) New outline pp Barrack Street, 126-128 Ber Street (147-153 (3) Ber Street, 10-14 (3) Ber Street, 10-14 (3) Ber Street, 10-14 (3) Ber Street, 113-119 (Scotts Yard) Bethel Street, 59, Labour Club site (1a) Bishop Bridge Road, 29-31 (Box and Barrell Site) (1a) Bishop Bridge Road, 29-31 (Box and Barrell Site) (1a) Bishop Bridge Road, 29-31 (Box and Barrell Site) (1a) Bishop Bridge Road, 28-31 (Box and Barrell Site) (3) Bishop Bridge Road, Jand east of (1a and 3) excl 29-31 Bishop Brid Bluebell Road, Bartram Mowers site (3, part 6b) Bowthorpe Road, Norwich Community Hospital Site (3) Bracondale, Deal Ground (1a) excludes May Gurney/Carrow Yacht Bullard Road - Catton Housing Offices Carrow Works Cattle Market Street, 23, St Peters House (5) Cattle Market Street, 24 (permission) City Hall, land to the rear (3) Church Lane, 2 and Eaton Street, 18 City Road, 24, John Youngs Ltd (3) The Close, Ferry Lane Garages Colegate, 51 (The Guild Yard) (5) Constitution Hill, Constitution Motors Cremorne Lane, Utilities Site parts within Norwich (3) Dereham Road, Iand & buildings adjacent to & Including 349A & 3	Norwich	Reasonably Foreseeable Reasonably Foreseeable Reasonably Foreseeable Reasonably Foreseeable Near Certain Near Certain Reasonably Foreseeable Reasonably Foreseeable Reasonably Foreseeable Near Certain Reasonably Foreseeable Noer than Likely Reasonably Foreseeable Reasonably Foreseeable Near Certain Hypothetical Near Certain Reasonably Foreseeable Reasonably Foreseeable Reasonably Foreseeable Reasonably Foreseeable	C3 C	Residential	Dwellings Dwellings Dwellings Beds Dwellings Beds Dwellings	20	0 100 100 100 20 20 11 302 20 0 20 10 10 10 10 10 10 10 10 10 10 10 10 10	0 0 0 0 0 0 0 0 0 0 0 0 0 0 0 0 0 0 0	100 20 50 50 111 302 220 15 20 10 20 5 6 6 20 30 30 30 66 80 550 6 1200 61 9 9 20 8 8 9 120 15 15 10 10 10 10 10 10 10 10 10 10 10 10 10	12 2 6 1 37 27 2 2 1 1 2 1 1 2 4 4 4 8 8 10 67 1 1 145 7 7	14 33 3 7 7 16 2 4 44 99 32 72 2 5 3 7 1 3 3 7 1 2 1 2 1 2 1 2 2 26 7 2 1 2 3 7 4 10 4 10 10 22 12 26 79 181 1 2 173 395 9 20 1 3 3 7 1 1 2 1 2 1 3 7 4 1 10 1 2 1 2 1 3 7 5 1 1 2 1 2 1 3 7 7 4 10 6 10 7 9 1 10 1 2 1 2 1 3 1 3 7 1 1 2 1 2 1 3 3 7 4 10 4 10 1 10 2 2 1 2 2 2 5 3 7 7 1 1 2 2 1 2 2 2 6 7 9 1 81 1 1 2 1 1 3 3 3 7 1 1 1 2 1 2 1 3 3 7 4 10 4 10 1 10 2 2 1 2 1 3 3 3 7 1 1 2 1 3 1 3 1 3 1 5 1 5 1 6 1 7 1 7 1 8 1 7 1 8 1 7 1 8 1 7 1 8 1 9 1 9 1 9 1 9 1 9 1 9 1 9 1 9	36 7 7 18 4 108 78 5 7 7 4 7 2 2 2 7 7 11 11 11 23 28 196 2 2 427 22 3 7 7 3 16 2 16 2 3 3 7 3 3 7 3 3 7 3 3 7 3 3 3 3 3 3 3	14 3 7 2 42 31 2 3 1 1 3 1 1 3 4 4 4 9 11 166 8 1 1 166 1 1 1 1 1 1 1 1 1 1 1 1 1	15 3 7 2 44 32 2 2 3 1 1 1 3 4 4 4 4 10 12 81 17 17 17 17 17 17 17 17 17 1	148 100 244 100 100 100 100 100 100 100 100 100 1	6 14 3 85 62 4 6 6 3 6 1 1 2 6 8 8 8 19 23 1156 2 340 117 3 6 2 13 13 2 10 3 3 228 7	10 24 5 144 105 7 10 5 10 2 3 10 14 14 31 38 262 3 571 29 4 21 3 10 4 21 3 10 4 10 10 10 10 10 10 10 10 10 10	0 0 0 1 1 1 0 0 0 0 0 0 0 0 0 0 0 0 0 0	0 1 1 0 0 0 0 0 0 0 0 0 0 0 0 0 0 0 0 0	0 0 0 1 1 1 0 0 0 0 0 0 0 0 0 0 0 0 0 0	0 0 0 1 1 1 0 0 0 0 0 0 0 0 0 0 0 0 0 0	0 0 1 1 1 0 0 0 0 0 0 0 0 0 0 0 0 0 0 0	0 0 0 1 0 0 0 0 0 0 0 0 0 0 0 0 0 0 0 0	0 0 0 0 0 0 0 0 0 0 0 0 0 0 0 0 0 0 0	0 0 0 0 0 0 0 0 0 0 0 0 0 0 0 0 0 0 0
C6 C7 C8 C9 C10 C11 C12 C13 C14 C15 C16 C17 C18 C19 C20 C21 C22 C23 C24 C25 C26 C27 C28 C29 C33	R23 C22 - Halls18/01315/F C22 - Halls18/01315/F CC17a15/01927/O (new full consent post April R16 CC2 CC3 CC1 In(01266/F 08/00671/F R14 (part06/00166/F R15 R14 (part) 18/00081/DEM R42 R37 R9 12/00875/O 18/01830/PDD 17/01482/F 13/01686/F18/01749/F 622813-308517 16/01951/F R7 18/01079/F 18/01779/F 18/01773/PDD 18/0097/O R10 R34 R34 R34 R33	Alysham Road, 261-277 (3) Alysham Road, Former Pupil Referral Unit (3) Barn Road Car Park (3) 2) Barrack Street - CC17a St James Place (1a) New outine pp Barrack Street 1, 26-128 Ber Street, 126-128 Ber Street, 10-14 (3) Ber Street, 10-14 (3) Ber Street, 10-19 (Scotts Yard) Bethel Street, 59, Labour Club site (1a) Bishop Bridge Road, 29-31 (Box and Barrell Site) (1a) Bishop Bridge Road, 29-31 (Box and Barrell Site) (1a) Bishop Bridge Road, Egyptian Road and Ketts Hill, Land at (3) Bishop Bridge Road, Inguest of (1a and 3) excl 29-31 Bishop Bridd Bluebell Road. Bartram Mowers site (3, part 6b) Bowthorpe Road, Norwich Community Hospital Site (3) Bracondale, Deal Ground (1a) excludes May Gurney/Carrow Yacht Bullard Road - Catton Housing Offices Carrow Works Cattle Market Street, 23, St Peters House (5) Cattle Market Street, 24 (permission) City Hall, land to the rear (3) Church Lane, 2 and Eaton Street, 18 City Road, 24, John Youngs Ltd (3) The Close, Ferry Lane Garages Colegate, 51 (The Guild Yard) (5) Constitution Hill, Constitution Motors Cremorne Lane, Utilities Site parts within Norwich (3)	Norwich	Reasonably Foresseable Reasonably Foresseable Reasonably Foresseable Reasonably Foresseable Near Certain Near Certain Reasonably Foresseable Reasonably Foresseable Reasonably Foresseable Near Certain Reasonably Foresseable Near Certain Reasonably Foresseable Near Certain Reasonably Foresseable Near Certain Reasonably Foresseable Near Certain Reasonably Foresseable	C3 C	Residential	Dwellings Dwellings Beds Dwellings Beds Dwellings	20	0 100 100 100 100 100 100 100 100 100 1	0 0 0 0 0 0 0 0 0 0 0 0 0 0 0 0 0 0 0	100 20 50 11 302 220 15 20 10 20 5 6 6 20 30 30 66 80 550 6 1200 61 9 20 8 8 45 7	12 2 6 6 1 37 27 2 2 1 1 2 2 1 1 1 2 4 4 4 4 8 10 67 7 1 11 145 7 7	14 33 3 7 7 16 2 4 444 99 32 72 2 5 3 7 1 3 3 7 1 2 1 2 1 2 3 7 4 10 4 10 4 10 10 22 12 26 79 181 1 2 17 2 1 3 3 7 4 10 4 10 5 7 6 7 9 181 1 2 1 3 1 2 2 3 3 7 1 1 2 2 3 3 7 4 10 4 10 5 7 6 7 7 9 181 1 2 2 6 7 9 181 1 3 3 9 5 9 6 15 6 15 6 15 6 15 6 15 6 15 7 12 7 13 8 15 8 1	36 7 7 18 18 4 108 78 5 7 4 7 2 2 2 7 11 11 23 196 2 427 22 3 7 3 16 2 13 4 36 9 4	14 3 7 2 42 31 2 3 1 1 3 4 4 9 11 76 1 166 8 1 1 3 1 1 1 1 1 1 1 1 1 1 1 1 1	15 3 7 2 44 44 32 2 2 3 1 1 3 4 4 4 10 12 81 11 11 11 11 11 11 11 11 11	488 100 244 155 144 155 155 160 160 160 160 160 160 160 160 160 160	6 14 3 85 62 4 6 6 3 3 6 6 1 2 6 8 8 8 19 23 156 2 340 17 3 3 6 6 2 10 3 3 40 7 3 3 3 28 7 3 3 3 3 28 7 3 3 3	10 24 5 144 105 7 10 2 3 10 14 14 11 31 38 262 3 571 12 9 4 1 10 1 10 1 10 1 10 1 10 1 10 1 10	0 0 0 1 1 1 0 0 0 0 0 0 0 0 0 0 0 0 0 0	0 1 1 0 0 0 0 0 0 0 0 0 0 0 0 0 0 0 0 0	0 0 0 1 1 1 1 0 0 0 0 0 0 0 0 0 0 0 0 0	0 0 1 1 1 0 0 0 0 0 0 0 0 0 0 0 0 0 0 0	0 0 0 1 1 1 0 0 0 0 0 0 0 0 0 0 0 0 0 0	0 0 0 0 0 0 0 0 0 0 0 0 0 0 0 0 0 0 0	0 0 0 0 0 0 0 0 0 0 0 0 0 0 0 0 0 0 0	0 0 0 0 0 0 0 0 0 0 0 0 0 0 0 0 0 0 0
C6 C7 C8 C9 C10 C11 C12 C13 C14 C15 C16 C17 C18 C19 C20 C21 C22 C23 C24 C25 C26 C27 C28 C29 C30 C31 C32 C33 C34 C35	R23 C22 - Halls18/01315/F C22 - Halls18/01315/F C22 - Halls18/01315/F CC17a15/01927/O (new full consent post April R16 CC2 CC3 CC1 Id-01266/F 08/00671/F R14 (part) 6/00166/F R15 R14 (part) 18/00081/DEM R42 R37 R9 12/00875/O 18/01879/F GNLP3063 18/00830/PDD 17/01482/F 13/01686/F18/01749/F 622813-308517 16/01951/F R7 18/01079/F 18/01079/F 18/01079/F 18/01079/F 18/01079/F R34 R33 R37 R25	Ayisham Road, 261-277 (3) Ayisham Road, Former Pupil Referral Unit (3) Barn Road Car Park (3) 2 Barrack Street - CC17a St James Place (1a) New outline pp Barrack Street - CC17a St James Place (1a) New outline pp Barrack Street - CC17a St James Place (1a) New outline pp Barrack Street - (126-128 Ber Street 147-153 (3) Ber Street, 10-14 (3) Ber Street, 10-14 (3) Ber Street, 113-119 (Scotts Yard) Bethel Street, 59, Labour Club site (1a) Bishop Bridge Road 2-9-31 (Box and Barrell Site) (1a) Bishop Bridge Road 2-9-31 (Box and Barrell Site) (1a) Bishop Bridge Road, Egyptian Road and Ketts Hill, land at (3) Bishop Bridge Road, Jand east of (1a and 3) excl 29-31 Bishop Brid Bluebell Road, Jand wowers site (3, part 6b) Bowthorpe Road, Norwich Community Hospital Site (3) Bracondale, Deal Ground (1a) excludes May Gurney/Carrow Yacht Bullard Road - Catton Housing Offices Carrow Works Cattle Market Street, 23, St Peters House (5) Cattle Market Street, 24 (permission) City Hall, land to the rear (3) Church Lane, 2 and Eaton Street, 18 City Road, 24, John Youngs Ltd (3) The Close, Ferry Lane Garages Colegate, 51 (The Guild Yard) (5) Constitution Hill, Constitution Motors Cremorne Lane, Utilities Site parts within Norwich (3) Dereham Road, Isnd & buildings adjacent to & Including 349A & 3 Dereham Road, Ste of former Earl of Leicester PH, 238a (3) Dibden Road, Van Dal Shoes and car park (3) Drayton Road, 31-93 (3)	Norwich	Reasonably Foreseeable Reasonably Foreseeable Reasonably Foreseeable Reasonably Foreseeable Near Certain Near Certain Reasonably Foreseeable Near Certain Reasonably Foreseeable Near Certain Reasonably Foreseeable	C3 C	Residential	Dwellings Dwellings Beds Dwellings Beds Dwellings	20	0 100 100 100 100 100 100 100 100 100 1	0 0 0 0 0 0 0 0 0 0 0 0 0 0 0 0 0 0 0	100 20 20 50 11 302 220 10 20 10 20 50 60 60 60 60 1200 61 61 92 92 93 94 94 94 94 94 94 94 94 94 95 96 96 97 97 97 97 97 97 97 97 97 97	12 2 6 1 37 27 2 2 1 1 2 1 1 2 4 4 4 8 8 10 67 1 1 145 7 1 1 2 1 1 1 1 1 1 1 1 1 1 1 1 1 1 1 1	14 33 3 7 7 16 2 4 44 99 32 72 2 5 3 7 1 3 3 7 1 2 1 2 1 2 1 2 2 3 7 1 2 1 2 2 3 7 1 1 2 1 2 1 2 2 3 7 1 1 2 1 2 1 2 2 2 5 5 3 7 1 1 2 1 2 1 3 7 7 1 1 2 1 2 1 3 7 7 4 10 4 10 10 10 10 10 10 10 10 10 10	36 7 7 18 18 4 108 78 5 7 7 4 7 2 2 7 11 11 23 28 196 2 427 22 3 7 11 11 23 16 2 427 427 22 3 7 4 4 7 9 4 4 9	14 3 7 2 42 31 2 3 1 1 3 4 4 9 111 76 8 1 1 166 8 1 1 5 1 1 1 1 1 1 1 1 1 1 1 1 1	15 3 7 2 44 43 32 2 3 1 1 3 1 1 1 1 3 4 4 4 4 10 12 81 1 176 9 1 1 7 1 1 1 1 1 1 1 1 1 1 1 1 1	488 100 2424 243 25 244 244 25 25 24 244 25 25 26 26 26 26 26 26 26 26 26 26 26 26 26	6 14 3 85 662 4 6 8 8 19 23 340 177 3 6 6 2 2 13 2 2 10 3 7 7 8 8	100 244 5 1444 1005 7 100 5 100 2 3 100 144 14 31 38 262 3 37 10 4 10 4 21 3 18 6 48 11 6 12 14	0 0 0 1 1 0 0 0 0 0 0 0 0 0 0 0 0 0 0 0	0 1 1 0 0 0 0 0 0 0 0 0 0 0 0 0 0 0 0 0	0 0 0 1 1 1 0 0 0 0 0 0 0 0 0 0 0 0 0 0	0 0 0 1 1 1 0 0 0 0 0 0 0 0 0 0 0 0 0 0	0 0 0 1 1 1 0 0 0 0 0 0 0 0 0 0 0 0 0 0	0 0 0 0 0 0 0 0 0 0 0 0 0 0 0 0 0 0 0	0 0 0 0 0 0 0 0 0 0 0 0 0 0 0 0 0 0 0	0 0 0 0 0 0 0 0 0 0 0 0 0 0 0 0 0 0 0
C6 C7 C8 C9 C10 C11 C12 C13 C14 C15 C16 C17 C18 C19 C20 C21 C22 C23 C24 C25 C26 C27 C28 C29 C30 C31 C32 C34 C35 C34 C35 C36 C37 C38 C34 C35 C36	R23 C22 - Halls18/01315/F CC2 - Halls18/01315/F CC17a15/01927/O (new full consent post April R16 CC2 CC3 CC1 16/01266/F 08/00671/F R14 (part) 6/00166/F R15 R14 (part) 18/00081/DEM R42 R37 R9 12/00875/O 18/01879/F GNLP3053 18/00830/PDD 17/01482/F 13/01686/F18/01749/F 622813-308517 16/01951/F R7 R8 18/0079/F 15/01713/PDD 18/0097/O R10 R34 R33 R17	Aylsham Road, 261-277 (3) Aylsham Road, Former Pupil Referral Unit (3) Barn Road Car Park (3) 2 Barrack Street - CC17a St James Place (1a) New outine pp Barrack Street - 126-128 Ber Street 17-153 (3) Ber Street, 10-14 (3) Ber Street, 10-14 (3) Ber Street, 10-14 (3) Ber Street, 113-119 (Scotts Yard) Bethel Street, 59, Labour Club site (1a) Bishop Bridge Road, 2-9.31 (Box and Barrell Site) (1a) Bishop Bridge Road, Egyptian Road and Ketts Hill, Land at (3) Bishop Bridge Road, 19-91 (Box and Barrell Site) (1a) Bishop Bridge Road, Ind east of (1a and 3) excl 29-31 Bishop Brid Bluebell Road, Bartram Mowers site (3, part 6b) Bowthorpe Road, Norwich Community Hospital Site (3) Bracondale, Deal Ground (1a) excludes May Gurney/Carrow Yacht Bullard Road - Catton Housing Offices Carrow Works Cattle Market Street, 24 (permission) City Hall, land to the rear (3) Church Lane, 2 and Eaton Street, 18 City Road, 24, John Youngs Ltd (3) The Close, Ferry Lane Garages Colegate, 51 (The Guild Yard) (5) Constitution Hill, Constitution Motors Cremorne Lane, Utilities Site parts within Norwich (3) Dereham Road, Site of former Earl of Leicseter PH, 238a (3) Dibden Road, Van Dal Shoes and car park (3)	Norwich	Reasonably Foreseeable Reasonably Foreseeable Reasonably Foreseeable Near Certain Near Certain Reasonably Foreseeable Reasonably Foreseeable Reasonably Foreseeable Reasonably Foreseeable More than Likely Reasonably Foreseeable Near Certain Reasonably Foreseeable Reasonably Foreseeable Reasonably Foreseeable Reasonably Foreseeable Reasonably Foreseeable More than Likely Reasonably Foreseeable Near Certain Near Certain Near Certain Reasonably Foreseeable Near Certain Reasonably Foreseeable Near Certain Reasonably Foreseeable Near Certain Reasonably Foreseeable	C3 C	Residential	Dwellings Dwellings Dwellings Beds Dwellings Beds Dwellings	20 1 20 1 1 1 1 1 1 1 1 1	0 100 100 100 100 100 100 100 100 100 1	0 0 0 0 0 0 0 0 0 0 0 0 0 0 0 0 0 0 0	100 20 20 50 11 302 220 15 20 10 20 5 6 20 30 30 66 80 550 6 1200 61 9 20 8 45 7 7 37 12 12 12 12 12 12 13 14 15 16 17 17 18 18 18 18 18 18 18 18 18 18	12 2 6 6 1 37 27 2 2 1 1 2 2 1 1 1 1 1 4 4 4 8 8 10 67 7 1 145 7 7 1 1 1 1 1 1 1 1 1 1 1 1 1 1 1 1 1	14 33 3 7 7 16 2 4 44 99 32 72 2 5 3 7 1 3 3 7 1 2 1 2 1 2 1 2 2 2 5 3 7 7 4 10 4 10 10 22 12 26 79 181 1 2 10 2 11 3 3 7 4 10 10 2 11 2 10 2 10 3 10 3 10 2 11 2 10 3 10 3 10 3 10 3 10 3 10 3 10 3 10 3 10 3 10 4 10 3 10	36 7 7 18 18 4 108 78 5 7 4 7 2 2 7 11 11 23 28 196 2 427 22 3 7 3 16 2 13 4 36 9 4 9 11	14 3 7 2 42 31 2 3 1 1 3 4 4 9 9 11 176 1 166 8 1 3 1 1 5 2 3 1 1 1 1 1 1 1 1 1 1 1 1 1	15 3 7 2 44 44 32 2 3 1 1 3 4 4 4 10 12 81 11 176 9 1 1 1 1 1 1 1 1 1 1 1 1 1	488 010 100 100 100 100 100 100 100 100 1	6 14 3 85 62 4 6 6 3 3 6 6 1 2 6 8 8 8 8 19 23 156 2 2 3 340 17 3 6 6 2 10 3 3 2 8 7 3 3 7 8 8 4 4	10 24 5 144 105 7 10 5 10 2 3 3 10 14 4 31 38 8 262 3 571 571 0 4 21 3 18 6 6 4 48 11 6 11 6 11 5 1 5 10 12	0 0 0 1 1 1 0 0 0 0 0 0 0 0 0 0 0 0 0 0	0 1 1 0 0 0 0 0 0 0 0 0 0 0 0 0 0 0 0 0	0 0 0 1 1 1 0 0 0 0 0 0 0 0 0 0 0 0 0 0	0 0 1 1 1 0 0 0 0 0 0 0 0 0 0 0 0 0 0 0	0 0 0 1 1 1 0 0 0 0 0 0 0 0 0 0 0 0 0 0	0 0 0 0 0 0 0 0 0 0 0 0 0 0 0 0 0 0 0	0 0 0 0 0 0 0 0 0 0 0 0 0 0 0 0 0 0 0	0 0 0 0 0 0 0 0 0 0 0 0 0 0 0 0 0 0 0
C6 C7 C8 C9 C10 C11 C12 C13 C14 C15 C16 C17 C18 C19 C20 C21 C22 C23 C24 C25 C26 C27 C28 C29 C30 C31 C32 C33 C34 C35 C36 C36 C37 C38	R23 C22 - Halls18/01315/F C22 - Halls18/01315/F CC17a15/01927/O (new full consent post April R16 C17a15/01927/O (new full consent post April R16 CC2 CC3 CC1 CC3 CC1 Id-01266/F 08/00671/F R14 (part) 6/00166/F R15 R14 (part) 18/00081/DEM R42 R37 R9 12/00875/O 18/01879/F GNLP3053 18/00830/PDD 17/01482/F 13/01686/F18/01749/F 622813-308517 16/01951/F R7 18/01079/F 18/01079/F 18/00917/O R10 R34 R33 R17 R25 R24 R36 R25 R24 I6/00699/F CC2114/01104/PDD	Aylsham Road, 261-277 (3) Aylsham Road, Former Pupil Referral Unit (3) Barn Road Car Park (3) 21 Barrack Street - CC17a St James Place (1a) New outline pp Barrack Street - CC17a St James Place (1a) New outline pp Barrack Street, 126-128 Ber Street, 10-14 (3) Ber Street, 10-14 (3) Ber Street, 10-14 (3) Ber Street, 59, Labour Club site (1a) Bishop Bridge Road (2-9 31 (Box and Barrell Site) (1a) Bishop Bridge Road, 2-9 31 (Box and Barrell Site) (1a) Bishop Bridge Road, Egyptian Road and Ketts Hill, land at (3) Bishop Bridge Road, Jand east of (1a and 3) excl 29-31 Bishop Brid Bluebell Road, Bartam Mowers site (3, part 6b) Bowthorpe Road, Norwich Community Hospital Site (3) Bracondale, Deal Ground (1a) excludes May Gurney/Carrow Yacht Bullard Road - Catton Housing Offices Carrow Works Cattle Market Street, 23, St Peters House (5) Cattle Market Street, 24 (permission) City Hall, land to the rear (3) Church Lane, 2 and Eaton Street, 18 City Road, 24, John Youngs Ltd (3) The Close, Ferry Lane Garages Colegate, 51 (The Guild Yard) (5) Constitution Hill, Constitution Motors Cremorne Lane, Utilities Site parts within Norwich (3) Dereham Road, Jiste of former Earl of Leicester PH, 238a (3) Dibden Road, Van Dal Shoes and car park (3) Drayton Road, 3193 (3) Drayton Road, 36-42 Duke Street, EEB site (1a, 3 and 5)	Norwich	Reasonably Foreseeable Reasonably Foreseeable Reasonably Foreseeable Reasonably Foreseeable Near Certain Near Certain Reasonably Foreseeable Near Certain Reasonably Foreseeable Near Certain Reasonably Foreseeable	C3 C	Residential	Dwellings Dwellings Beds Dwellings Beds Dwellings	20	0 100 100 100 100 100 100 100 100 100 1	0 0 0 0 0 0 0 0 0 0 0 0 0 0 0 0 0 0 0	100 20 20 50 11 302 220 15 20 10 20 5 6 20 30 30 66 80 80 6 1200 61 9 20 8 8 10 10 20 10 10 20 10 10 10 10 10 10 10 10 10 1	12 2 6 6 1 37 27 2 2 1 1 2 2 1 1 2 4 4 4 8 8 10 67 7 1 1 145 7 7 1 1 2 1 1 1 2 1 1 1 1 1 1 1 1 1 1 1	144 33 3 7 7 16 2 4 44 99 32 72 2 5 3 7 1 3 3 7 1 2 1 2 1 2 1 2 1 2 2 3 7 1 1 2 1 2 1 2 2 3 3 7 1 1 2 1 2 1 2 2 3 3 7 1 1 2 1 2 1 3 3 7 1 1 2 1 3 3 7 1 1 2 1 3 3 7 1 1 2 1 2 1 3 3 7 4 10 4 10 4 10 5 79 9 181 1 1 2 1 73 9 20 1 73 1 3 3 7 1 1 2 1 7 1 8 1 9 1 1 2 1 7 1 7 1 8 1 9 1 1 2 1 7 1 7 1 8 1 9 1 1 2 1 7 1 7 1 7 1 8 1 8 1 9 1 9 1 1 2 1 7 1 7 1 8 1 9 1 1 2 1 7 1 7 1 8 1 1 2 1 7 1 7 1 8 1 1 2 1 7 1 7 1 8 1 8 1 9 1 1 2 1 7 1 7 1 8 1 1 2 1 7 1 7 1 8 1 8 1 8 1 8 1 8 1 8 1 8 1 8	36 7 7 18 4 108 7 7 5 7 4 7 7 2 2 2 7 11 11 23 196 22 427 22 427 22 13 3 16 2 13 4 36 9 4 9 11 5 13 25	14 3 7 2 42 31 2 3 1 3 1 1 3 4 4 4 9 9 11 166 8 1 1 166 8 1 1 1 1 1 1 1 1 1 1 1 1 1	15 3 7 2 44 44 32 2 3 1 1 3 4 4 4 4 10 12 81 11 176 9 1 1 176 9 1 1 1 1 1 1 1 1 1 1 1 1 1	488 010 444 444 444 444 444 444 445 445 445 44	6 14 3 85 62 4 4 6 1 2 2 6 8 8 8 19 19 2 3 340 17 7 3 3 28 7 7 8 8 4 1 10 2 20	10	0 0 0 1 1 1 0 0 0 0 0 0 0 0 0 0 0 0 0 0	0 1 1 0 0 0 0 0 0 0 0 0 0 0 0 0 0 0 0 0	0 0 0 1 1 1 0 0 0 0 0 0 0 0 0 0 0 0 0 0	0 0 0 1 1 1 0 0 0 0 0 0 0 0 0 0 0 0 0 0	0 0 0 1 1 1 0 0 0 0 0 0 0 0 0 0 0 0 0 0	0 0 0 1 1 0 0 0 0 0 0 0 0 0 0 0 0 0 0 0	0 0 0 0 0 0 0 0 0 0 0 0 0 0 0 0 0 0 0	0 0 0 0 0 0 0 0 0 0 0 0 0 0 0 0 0 0 0
C6 C7 C8 C9 C10 C11 C12 C13 C14 C15 C16 C17 C18 C19 C20 C21 C22 C23 C24 C25 C27 C28 C30 C31 C32 C34 C35 C36 C37 C38 C38 C39 C38 C39 C40	R23 C22 - Halls18/01315/F C22 - Halls18/01315/F C22 - Halls18/01315/F CC17a15/01927/O (new full consent post April R16 CC2 CC3 CC1 Id-01266/F 08/00671/F R14 (part)06/00166/F R15 R14 (part)08/0081/DEM R42 R37 R9 12/00875/O 18/00879/F GNLP3053 18/00830/PDD 17/01482/F 13/01686/F18/01749/F 622813-308517 16/01951/F R7 R7 18/01079/F 15/01713/PDD 18/00917/O R10 R34 R33 R17 R25 R24 16/00699/F	Aylsham Road, 261-277 (3) Aylsham Road, Former Pupil Referral Unit (3) Barn Road Car Park (3) 2 Barrack Street - CC17a St James Place (1a) New outline pp Barrack Street - CC17a St James Place (1a) New outline pp Barrack Street - (27a St James Place (1a) New outline pp Barrack Street - (27a St James Place (1a) New outline pp Ber Street, 10-14 (3) Ber Street, 10-14 (3) Ber Street, 10-14 (3) Ber Street, 113-119 (Scotts Yard) Bethel Street, 59, Labour Club site (1a) Bishop Bridge Road, 2-931 (Box and Barrell Site) (1a) Bishop Bridge Road, 1 (Box and Barrell Site) (1a) Bishop Bridge Road, 1 (Box and Barrell Site) (1a) Bishop Bridge Road, 1 (Box and Barrell Site) (1a) Bishop Bridge Road, 1 (Box and Barrell Site) (1a) Bishop Bridge Road, 1 (Box and Barrell Site) (1a) Bishop Bridge Road, 1 (Box and Barrell Site) (1a) Bishop Bridge Road, 1 (Box and Barrell Site) (1a) Bishop Bridge Road, 1 (Box and Barrell Site) (1a) Bishop Bridge Road, 1 (Box and Barrell Site) (1a) Bishop Bridge Road, 1 (Box and Barrell Site) (1a) Bishop Bridge Road, 2 (Box and Barrell Site) (1a) Bishop Bridge Road, 2 (Box and Barrell Site) (1a) Bishop Bridge Road, 1 (Box and Barrell Site) (1a) Bishop Bridge Road, 2 (Box and Barrell Site) (1a) Bishop Bridge Road, 2 (Box and Barrell Site) (1a) Bishop Bridge Road, 2 (Box and Barrell Site) (1a) Bishop Bridge Road, 2 (Box and Barrell Site) (1a) Bishop Bridge Road, 2 (Box and Barrell Site) (1a) Bishop Bridge Road, 2 (Box and Barrell Site) (1a) Bishop Bridge Road, 2 (Box and Barrell Site) (1a) Bishop Bridge Road, 2 (Box and Barrell Site) (1a) Bishop Bridge Road, 2 (Box and Barrell Site) (1a) Bishop Bridge Road, 2 (Box and Barrell Site) (1a) Bishop Bridge Road, 2 (Box and Barrell Site) (1a) Bishop Bridge Road, 2 (Box and Barrell Site) (1a) Bishop Bridge Road, 2 (Box and Barrell Site) (1a) Bishop Bridge Road, 2 (Box and Barrell Site) (1a) Bishop Bridge Road, 2 (Box and Barrell Site) (1a) Bishop Bridge Road, 2 (Box and Barrell Site) (1a) Bishop Bridge Road, 2 (Box and Barrell Site) (1a) Bishop Bridge Road, 2 (Bo	Norwich	Reasonably Foreseeable Reasonably Foreseeable Reasonably Foreseeable Near Certain Near Certain Reasonably Foreseeable Reasonably Foreseeable Reasonably Foreseeable Reasonably Foreseeable More than Likely Reasonably Foreseeable More than Likely Reasonably Foreseeable Reasonably Foreseeable Near Certain Hypothetical Near Certain Near Certain Reasonably Foreseeable Near Certain Reasonably Foreseeable	C3 C	Residential	Dwellings Dwellings Beds Dwellings Beds Dwellings Beds Dwellings	20	0 100 100 100 100 100 100 100 100 100 1	0 0 0 0 0 0 0 0 0 0 0 0 0 0 0 0 0 0 0	100 20 20 50 11 302 220 10 20 10 20 5 6 20 30 30 66 80 550 6 1200 61 9 20 8 45 7 7 37 12 15 20 30 30 45 45 45 45 45 45 45 45 45 45	12 2 6 1 37 27 2 2 1 1 2 1 1 2 4 4 8 8 10 67 1 1 145 7 1 1 2 1 1 1 1 2 4 4 4 8 8 1 1 1 1 1 1 1 1 1 1 1 1 1	14 33 3 7 7 16 2 4 44 99 32 72 2 5 3 7 1 3 3 7 1 2 1 2 1 2 1 2 2 25 3 7 4 10 4 10 10 22 12 26 79 181 1 2 173 395 9 20 1 3 3 7 1 1 2 1 2 1 2 1 3 3 7 4 10 4 10 10 22 11 2 10 2 10 2 11 3 10 2 10 2 10 3 10 3 10 2 10 3 10 3 10 3 10 3 10 4 10 5 10 5	36 7 7 18 4 108 7 7 4 7 7 2 2 2 7 11 11 12 23 28 196 2 427 22 3 16 2 13 16 2 13 4 36 9 11 5 13 25 54	14 3 7 2 42 31 2 3 1 1 3 1 1 1 3 4 4 4 9 11 166 8 1 1 5 2 1 1 1 1 1 1 1 1 1 1 1 1 1	15 3 7 2 44 32 2 2 3 3 1 1 1 3 4 4 4 10 12 81 11 176 9 1 1 1 7 1 1 1 1 1 1 1 1 1 1 1 1 1	488 010 10 10 10 10 10 10 10 10 10 10 10 10	6 14 3 85 662 4 6 6 11 2 2 6 8 8 8 19 123 156 2 2 340 17 3 6 6 2 1 3 2 8 7 7 8 8 4 1 10 20 43 7 7	10 24 5 144 105 7 10 5 10 2 3 3 10 14 4 14 131 38 262 3 571 29 4 10 4 21 3 18 6 6 448 11 6 6 12 14 7 7 18 18 33 72 12	0 0 0 1 1 1 0 0 0 0 0 0 0 0 0 0 0 0 0 0	0 1 1 0 0 0 0 0 0 0 0 0 0 0 0 0 0 0 0 0	0 0 0 1 1 1 0 0 0 0 0 0 0 0 0 0 0 0 0 0	0 0 1 1 1 0 0 0 0 0 0 0 0 0 0 0 0 0 0 0	0 0 0 0 0 0 0 0 0 0 0 0 0 0 0 0 0 0 0	0 0 0 0 0 0 0 0 0 0 0 0 0 0 0 0 0 0 0	0 0 0 0 0 0 0 0 0 0 0 0 0 0 0 0 0 0 0	0 0 0 0 0 0 0 0 0 0 0 0 0 0 0 0 0 0 0

C42	CC10	Garden Street, land at (3)	Norwich	Reasonably Foreseeable	C3	Residential	Dwellings	100	0	100	0	100	12	14 3	3 36	14	15	48	28	48	0	0	0	0	0	0	1 1	1
C43	R13	Gas Hill, Gas Holder (3)	Norwich	Reasonably Foreseeable	C3	Residential	Dwellings	15	0	15	0	15	2	2 !	5	2	2	7	4	7	0	0	0	0	0	0 (0 0	0
C44 C45	15/00272/F R4	Goldsmith Street (3) Hall Road, Hewett Yard (3)	Norwich Norwich	Near Certain Reasonably Foreseeable	C3	Residential Residential	Dwellings Dwellings	56 20	0	56 20	0	56 20	7 2	8 1	8 20	8	8	27 10	16 6	27 10	0	0	0	0	0	0 0	0 0	0
C46	R35	Havers Road Industrial Sites (3) (R35)	Norwich	Reasonably Foreseeable	C3	Residential	Dwellings	100	0	100	0	100	12	14 3	3 36	14	15	48	28	48	0	0	0	0	0	0 1	1 1	1
C47 C48	R28 R29	Heigham Street, 231-243 (3)	Norwich	Reasonably Foreseeable	C3	Residential	Dwellings	25 30	0	25 30	0	25 30	3	4 8	0 11	3 4	4	12 14	7	12 14	0	0	0	0	0	0 0	0 0	0
C49	R2	Hurricane Way (3) Ipswich Road, Norfolk Learning Difficulties Centre (3)	Norwich Norwich	Reasonably Foreseeable Reasonably Foreseeable	C3	Residential Residential	Dwellings Dwellings	10	0	10	0	10	1	1 3			1	5	3	5	0	0	0	0	0		0 0	0 0
C50		Kerrison Road, Carrow Quay; land north of (permission), Norwich City Football Club (pa		Near Certain	C3	Residential	Dwellings	323	0	323	0	323	39		115		47	154	91	154	1	1	1	1	1	1 2	2 2	. 2
C51 C52	R11 CC7	Kerrison Road/Hardy Road, Gothic Works, inc ATB Laurence Scott King Street, 125-129, 131-133 and Hobrough Lane	Norwich Norwich	Reasonably Foreseeable Reasonably Foreseeable	C3	Residential Residential	Dwellings Dwellings	400 20	0	400 20	0	400 20	48	58 13	142	55	59	191 10	113	190 10	0	1	0	0	0	0 0	0 0) 0
C53	CC8	King Street, King Street Stores (3)	Norwich	Reasonably Foreseeable	C3	Residential	Dwellings	20	0	20	0	20	2	3	7	3	3	10	6	10	0	0	0	0	0	0 0	0 0	0 0
C54 C55	CC6 04/00605/F 10/01926/F	King Street, St Annes Wharf (3) Little John Road, Parish Hall/Vicarage Garden (1a)	Norwich Norwich	Near Certain Near Certain	C3	Residential Residential	Dwellings	351	0	351	0	351	42	51 1	5 125	49	52	167	99	167	1	1	1	1	1	1 2	2 2	. 2
C56	CC13	Lower Clarence Road, car park (3)	Norwich	Reasonably Foreseeable	C3	Residential	Dwellings Dwellings	45	0	45	0	45	5	6 1	5 16	6	7	21	13	21	0	0	0	0	0	0 0	0 0	0 0
C57	10/02009/F	Magdalen Road, 118 (site of former Elm Tavern)	Norwich	Near Certain	C3	Residential	Dwellings	11	0	11	0	11	1	-	4	2	2	5	3	5	0	0	0	0	0	0 0	0 0	0
C58 C59	18/01524/F R36	Mary Chapman Court (3x) Mile Cross Depot (3)	Norwich Norwich	Near Certain Near Certain	C3	Residential Residential	Dwellings Dwellings	40 75	0	40 75	0	40 75	5	11 2	3 14 5 27	10	6 11	19 36	11 21	19 36	0	0	0	0	0	0 0	0 0	0 0
C60	R18	Mousehold Lane, Start Rite Factory site (3)	Norwich	Reasonably Foreseeable	C3	Residential	Dwellings	40	0	40	0	40	5		3 14		6	19	11	19	0	0	0	0	0	-	0 0	
C61 C62	15/01512/PDD R3216/00835/F	Muspole Street, Seymour House (7)	Norwich Norwich	Near Certain Near Certain	C3	Residential Residential	Dwellings	23 36	0	23 36	0	23 36	3 4	3 8	2 13	3 5	3 5	11 17	7	11 17	0	0	0	0	0	-	0 0	
C63	CC20	Northumberland Street, 120-130 (3) Application approved 2016-17 Oak Street / Sussex Street commercial sites, 160-162 Oak Street (3	Norwich	Reasonably Foreseeable	C3	Residential	Dwellings Dwellings	15	0	15	0	15	2	2 !		2	2	7	4	7	0	0	0	0	0	-	0 0	
C64	CC18	Oak Street, 140-154 (3)	Norwich	Reasonably Foreseeable	C3	Residential	Dwellings	10	0	10	0	10	1	1 3	3 4	1	1	5	3	5	0	0	0	0	0		0 0	
C65 C66	18/00004/F CC23	Oak Street, 161 (1a) Pottergate car park (3)	Norwich Norwich	Near Certain Reasonably Foreseeable	C3	Residential Residential	Dwellings Dwellings	40 20	0	40 20	0	40 20	5	6 1	3 14	6	3	19 10	11	19 10	0	0	0	0	0	0 0	0 0	
C67	18/01271/PDD18/01270/PDD	Pottergate, Kiln House, 27-43	Norwich	Near Certain	C3	Residential	Dwellings	35	0	35	0	35	4	5 1	2 12	5	5	17	10	17	0	0	0	0	0	0 (0 0	0
C68	CC29	Queens Road Sentinel House and Surrey Street car park (3)	Norwich	Reasonably Foreseeable	C3	Residential	Dwellings	40 40	0	40 40	0	40 40	5		3 14		6	19 19	11 11	19 19	0	0	0	0	0	0 0	0 0	-
C69 C70	R26 CC4	Raynham Street, north of (3) Rose Lane and Mountergate, land at (3)	Norwich Norwich	Reasonably Foreseeable Reasonably Foreseeable	C3	Residential Residential	Dwellings Dwellings	300	0	300	0	300	36		9 107		44	143	85	143	1	1	1	1	1	0 0	2 2	
C71	17/00361/U	St Faiths Lane, 60	Norwich	Near Certain	C3	Residential	Dwellings	41	0	41	0	41	5	6 1	3 15	6	6	20	12	20	0	0	0	0	0	0 0	0 0	0 0
C72 C73	17/00357/F18/01112/NMA R20	St Stephens Street, east side inc St Stephens Towers (3) Starling Road, Enterprise Garage (1a and 3)	Norwich Norwich	Near Certain Reasonably Foreseeable	C3	Residential Residential	Dwellings Dwellings	282 23	0	282 23	0	282 23	34	41 9 3 8			41	135 11	80 7	134 11	0	0	0	0	0	0 0	2 2	1 0
C74	09/00296/FCC19	Sussex Street, 70-72 (1a)	Norwich	Near Certain	C3	Residential	Dwellings	17	0	17	0	17	2		6		2	8	5	8	0	0	0	0	0		0 0	-
C75	CC14	Thorpe Road/Lower Clarence Road, Busseys Garage (3)	Norwich	Reasonably Foreseeable	C3	Residential	Dwellings	25 150	0	25 150	0	25 150	3	4 8			4	12	7	12 71	0	0	0	0	0	0 0	0 0	0 1
C76 C77	GNLP2164	Thorpe Road: 13-17 Norwich Mail Centre (3) Thorpe Road, 122 Eastgate House	Norwich Norwich	Reasonably Foreseeable Hypothetical	C3	Residential Residential	Dwellings Dwellings	150 20	0	150 20	0	150 20	18	3 3	9 53	21	3	72 10	42 6	10	0	0	0	0	0		0 0	0 0
C78	18/01586/RM15/00298/RM14/00874/RM13/02	CThree Score (1a)	Norwich	Near Certain	C3	Residential	Dwellings	847	0	847	0	847	102		9 302		125	404	240	403	3	3	3	3	3	2 6	6 5	5 4
C79 C80	R31 18/00652/PDD 18/00651/PDD18/00642/F	Waterworks Road, Heigham Water Treatment Works (3) Westlegate 1-17, boars Head yard and St Stephens Street 1-9	Norwich Norwich	Reasonably Foreseeable Near Certain	C3	Residential Residential	Dwellings Dwellings	150 69	0	150 69	0	150 69	18 8	22 4 10 2	9 53 3 25		22 10	72 33	42 20	71 33	0	0	0	0	0	0 1	0 0	1 0
C81	CC30	Westwick Street Car Park (3)	Norwich	Reasonably Foreseeable	C3	Residential	Dwellings	30	0	30	0	30	4		0 11	4	4	14	8	14	0	0	0	0	0	-	0 0	
C82	16/00456/F R19	BT Telephone Exchange, Westwick House, 70 Westwick Street	Norwich Norwich	Near Certain	C3	Residential	Dwellings	42 17	0	42 17	0	42 17	5	6 1	4 15	6	6	20	12	20	0	0	0	0	0	0 0	0 0	0
C83 C84	Halls R40	Windmill Road, land north of (1a and 3) Bluebell Road, Blackdale Building (UEA residences) (6a) 915 beds,	Norwich	Near Certain Near Certain	C3	Residential Residential	Dwellings Beds	401	80	401	0	401	49	58 13	12 143	56	59	191	113	191	2	1	1	1	1	1 :	3 2	2 2
C85	Care	Somerleyton Street, Somerley Care Home	Norwich	Near Certain	C2	Residential	Beds	66	13	66	0	66	3	6		6	4	7	11	8	0	0	0	0	0		0 0	0
C86 C87	Halls 17/01391/F. Halls	St Mildreds Road, 112 Duke Street, St Crispins House	Norwich Norwich	Near Certain Near Certain	Sui Generis Sui Generis	Bespoke Bespoke	Beds Beds	34 614	7 123	34 614	0	34 614	32	3 2 52 3	5 32	3 54	38	64	6 106	73	0	2	0	3	2	0 0	0 0	0 0
C88	GNLP0133-E - Halls	Bluebell Road, UEA Grounds Depot site	Norwich	Hypothetical	Sui Generis	Bespoke	Beds	400	80	400	0	400	21		3 21	35	25	42	69	48	0	1	0	2	1	0 2	2 2	2 0
C89	R1	Land at The Neatmarket, Hall Road (B1/B8 employment use)	Norwich	Reasonably Foreseeable	B1,B2,B8	Mixed Business	s SQM	45000	720 147	0	720	0	156 16	45 1	8 28	54	139 15	184 18	99 11	157 17	14	7	3	9	9		23 16	5 6
C90 C91	R29 R39	Two sites at Hurricane Way (B1/B8 employment use) Earlham Hall (business innovation centre, phase 2) B1(b)	Norwich Norwich	Reasonably Foreseeable Reasonably Foreseeable	B1,B8 B1	Mixed Business Business	s SQM SQM	23000 7000	62	0	147 62	0	26	4 1	2	5	21	28	9	22	0	0	0	0	0		0 0	0 0
C92	R30 17/01555/O	The Paddocks, Holt Road (B1.B2, B8 business uses or airport relate	Norwich	Near Certain	B1,B2,B8	Mixed Business	s SQM	7375	118	0	118	0	26	7	5	9	23	30	16	26	2	1	1	1	1		4 3	1
C93 C94	R30 13/00520/O1	The Paddocks, Holt Road (B1.B2, B8 business uses or airport relate Aviation Park, Norwich Airport (off Holt Road) Outline pp B1, B2, B	Norwich Norwich	Reasonably Foreseeable Near Certain	B1,B2,B8 B1,B2,B8	Mixed Business Mixed Business	s SQM s SQM	38325 47518	613 760	0	613 760	0	133 165	38 1 48 1	5 24 9 29	46 57	118 147	157 194	84 104	133 165	12 15	6 8	3	7	10		20 14	
C95	13/00520/02	Aviation Park, Norwich Airport (off Holt Road) Outline pp B1, B2, B	Norwich	Near Certain	B1,B2,B8	Mixed Business		47518	760	0	760	0	165		9 29	57	147	194	104	165	15	8	3	9	10	3 2	24 17	
C96 C97	R10	Utilities Site, Cremorne Lane (power generation)	Norwich Norwich	Reasonably Foreseeable	C3 R1 R2 R8	Residential	Dwellings	100	0 1104	100	0 1104	0	0 239	0 0	7 43	0 83	0 213	0 292	0 152	0 240	0 22	0 11	0	0 13	0 14	0 0	0 0 35 25	0 0
	16/00621/E	Utilities Site, Cremorne Lane (power generation)	Norwich	Reasonably Foreseeable	B1,B2,B8	Mixed Business	s SQM	69000		Ü		0	32	51 6		51	57	282 57			0	11	0	0	0	0 3	1 25	, 10
C98	16/00621/F	Neatmarket, Hall Road (unused former B and Q floorspace)	Norwich	Near Certain	AI	Retail	SQM	716	48	0	48			31 6		51	5/	5/	102	120	U	U		U	_	υ 1 0	1 1	1
D1 D2	2018/1550 618191.35-299825.288	Bawburgh: Stocks Hill, South of the Viallge Hall Bracon Ash: Norwich Road	South_Norfolk South_Norfolk	Near Certain Reasonably Foreseeable	C3	Residential Residential	Dwellings Dwellings	10 20	0	10 20	0	10 20	2	3	7 7	3	3	10	6	10	0	0	0	0	0	0 0	0 0	0
D3	2007/1443 & 2019/1683	Costessey: North of the River Tud/Queen's Hills (Polygon missing)	South_Norfolk	Near Certain	C3	Residential	Dwellings	46	0	46	0	46	6		5 16		7	22	13	22	0	0	0	0			0 0	
D4	2013/0567 & 2016/0402	Costessey: west of Lodge Farm	South_Norfolk	Near Certain	C3	Residential	Dwellings	279	0	279	0	279	34	40 9	2 99	39	41	133	79	133	1	1	1	1	1	1 :	2 2	<u>.</u> 1
D5	2014/1440	Costessey, Townhouse Road (Polygon missing)	South_Norfolk	Near Certain	C3	Residential	Dwellings	9	0	9	0	9	1	1 3	3	1	1	4	3	4	0	0	0	0	0	0 0	0 0	0 (
D6	619026-306674	Cringleford: North of the A11/Roundhouse Park (Polygons missing)	South_Norfolk	Near Certain	C3	Residential	Dwellings	50	0	50	0	50	6		6 18	7	7	24	14	24	0	0	0	0	0		0 0	
D7	2018/2200	Cringleford: Newfound Farm	South_Norfolk	Near Certain	C3	Residential	Dwellings	650	0	650	0	650	79		4 231		96	310	184	309	3	2	2	2	2	1 5	5 4	4 3
D8	Various	Cringleford: North of the A11/east of the A47/west of Roundhouse Way	South_Norfolk	Near Certain	C3	Residential	Dwellings	300	0	300	0	300	36	43 9	9 107	42	44	143	85	143	1	1	1	1	1	1 2	2 2	. 2
D9	Various	Cringleford: South of the A11/east of the A47/west of Cringleford village	South_Norfolk	Near Certain	C3	Residential	Dwellings	350	0	350	0	350	42	51 11	5 125	49	51	167	99	167	1	1	1	1	1	1 :	2 2	2 2
																											-+-	+-
D10	2014/2611 & 2019/1251	Easton: south and east of village	South_Norfolk	Near Certain	C3	Residential	Dwellings	954	0	954	0	954	115	138 31	4 340	132	140	455	270	454	4	3	3	3	3	2 7	7 6	5 5
-													-			-	-										-+	+
D11	2011/1804	Hethersett: North Village	South_Norfolk	Near Certain	C3	Residential	Dwellings	972	0	972	0	972	118	140 32	20 346	135	143	464	275	463	4	3	3	3	3	2 7	7 6	5 5
D12	615126 205700	Hothereatt: North of Crove Poad (Polymon missing)	Courth Monfall	Dogsonahly Forcessall	C2	Docidor#in!	Durollina	40		40	_	40		6	2 1.	— ,	4	10	11	10	0	0	0	0	0	0	0 0	
	615136-305709 2015/1697	Hethersett: North of Grove Road (Polygon missing) Little Melton: Gibbs Close	South_Norfolk South_Norfolk	Reasonably Foreseeable Near Certain	C3	Residential Residential	Dwellings Dwellings	40 23	0	40 23	0	40 23	3		3 14		3	19 11	7	19 11	0	0	0	0	0	-	0 0	
D14	2017/2843	Little Melton: South of School Lane	South_Norfolk	More than Likely	C3	Residential	Dwellings	30	0	30	0	30	4	4 1	0 11	4	4	14	8	14	0	0	0	0	0	0 0	0 0	0 0
	2018/0111 & 2018/0112 2011/2093	Long Stratton:LNGS1 allocation (Polygon missing) Mulbarton: The Rosery/Long Lane	South_Norfolk South_Norfolk	More than Likely Near Certain	C3	Residential Residential	Dwellings Dwellings	1800 180	0	1800 180	0	1800 180	218		9 641		265 26	859 86	509 51	857 86	7	5 1	5 1	5	5 1		13 11	1 9
D17	620784-298234	Newton Flotman: Flordon Road/Church Road	South_Norfolk	Reasonably Foreseeable	C3	Residential	Dwellings	30	0	30	0	30	4	4 1	0 11	4	4	14	8	14	0	0	0	0	0	0 0	0 0	0 0
D18 D19	2010/1332 2014/0319	Poringland: The Street, South of Stoke Road Poringland: The Street, North of Shotsham Road	South_Norfolk South_Norfolk	Near Certain Near Certain	C3	Residential Residential	Dwellings	45 145	0	45 145	0	45 145	5 18		5 16 8 52		7 21	21 69	13 41	21 69	0	0	0	0	0	0 0	0 0	0 1
D20	2016/2388	Poringland: The Street, North of Shotsham Road Poringland: Heath Farm	South_Norfolk	Near Certain	C3	Residential	Dwellings Dwellings	52	0	52	0	52	6		7 19		8	25	15	25	0	0	0	0			0 0	
D21	626483-302517	Poringland: The Ridings	South_Norfolk	Reasonably Foreseeable	C3	Residential	Dwellings	20	0	20	0	20	2		7		3	10	6	10	0	0	0	0	_			0 0
D22 D23	2018/2232 2015/2326	Poringland/Caistor St Edmund: North of Heath Farm (Polygon miss Poringland/Bixley: West of Octagon Barn, Bungay Road	South_Norfolk South_Norfolk	More than Likely Near Certain	C3	Residential Residential	Dwellings Dwellings	16 60	0	16 60	0	16 60	7	- '	0 21		9	8 29	5 17	8 29	0	0	0	0	0	0 0	0 0	0
D24	2016/2153	Stoke Holy Cross: South of Long Lane	South_Norfolk	Near Certain	C3	Residential	Dwellings	10	0	10	0	10	1	1 3	3 4	1	1	5	3	5	0	0	0	0	0	0 0	0 0	0 0
	2017/0616 2014/2472 & 2016/2424	Stoke Holy Cross: West of Chandler Road Spooner Row: Chapel Lane/Bunwell Road	South_Norfolk South_Norfolk	Near Certain Near Certain	C3	Residential Residential	Dwellings Dwellings	6 16	0	6 16	0	6 16	1 2		2 2	1 2	1 2	3	2	3	0	0	0	0	0		0 0	
D26 D27	2014/24/2 & 2016/2424 2017/2247	Spooner Row: Cnapei Lane/Bunweii Road Swardeston: Bobbins Way	South_Norfolk	Near Certain	C3	Residential	Dwellings	39	0	39	0	39	5		3 14		6	19	11	19	0	0	0	0	0		0 0	
D28	620357-302662	Swardeston: Main Road	South_Norfolk	More than Likely	C3	Residential	Dwellings	30	0	30	0	30	4		0 11		4	14	8	14	0	0	0	0	0		0 0	0
D29 D30	620324-295933 2014/0823	Tasburgh: Church Road Tharston: Chequers Road (Polygon missing)	South_Norfolk South_Norfolk	More than Likely Near Certain	C3	Residential Residential	Dwellings Dwellings	20 18	0	20 18	0	20 18	2		7 6		3	10 9	6 5	10 9	0	0	0	0	0		0 0	0 0
D31	624680-307337	Trowse: May Gurney/Keir site & Carrow Yacht Club	South_Norfolk	Reasonably Foreseeable	C3	Residential	Dwellings	90	0	90	0	90	11	13 3	0 32	12	13	43	25	43	0	0	0	0	0	0 1	1 1	1 0
	2016/0803, 2016/0805 & 2014/0981	Trowse: White Horse Lane	South_Norfolk	Near Certain	C3	Residential	Dwellings	173	0	173	0	173	21		7 62		25	83	49	82	1	1	1	1	1		1 1	1 1
D33	Various	Wymondham: South Wymondham	South_Norfolk	Near Certain	C3	Residential	Dwellings	968	0	968	0	968	117	140 31	8 345	134	142	462	274	461	4	3	3	3	3	2 7	7 6	5 5
D34	2015/1405	Wymondham: Carpenter's Barn	South_Norfolk	Near Certain	C3	Residential	Dwellings	124	0	124	0	124	15	18 4	1 44	17	18	59	35	59	0	0	0	0	0	0 1	1 1	1
	2019/0536	Wymondham: West of Elm Farm, Norwich Common	South_Norfolk	Near Certain	C3	Residential	Dwellings	300	0	300	0	300	36		9 107		44	143	85	143	1	1	1	1	1		2 2	2 2
D36	2014/0799	Wymondham: former Rugby Club, Tuttles Lane	South_Norfolk	Near Certain	C3	Residential	Dwellings	90	0	90	0	90	11	13 3	0 32	12	13	43	25	43	0	0	0	0	0	0 1	1 1	1 0
D37	2012/1385	Wymondham: Norwich Road/Spinks Lane (Polygon missing)	South_Norfolk	Near Certain	C3	Residential	Dwellings	85	0	85	0	85	10		8 30		12	41	24	40	0	0	0	0		0 1	1 1	
D38	2016/2668	Wymondham: Sale Ground	South_Norfolk	Near Certain	C3	Residential	Dwellings	64	0	64	0	64	8	9 2	1 23	9	9	31	18	30	0	0	0	0	0	0 0	0 0	0
D39	611104-301274	Wymondham: Friarscroft Lane	South_Norfolk	Near Certain	C3	Residential	Dwellings	14	0	14	0	14	2		5	2	2	7	4	7	0	0	0	0		0 0	0 0	0
D40 D41	2014/2495 Micro	Wymondham: Land between London Road and Suton Lane SN NPA sites of 1 to 9 units with pp at 31 March 2019 (discounted)	South_Norfolk South_Norfolk	Near Certain Near Certain	C3	Residential Residential	Dwellings Dwellings	335 230	0	335 230	0	335 230	41 28		0 119 6 82		49 34	160 110	95 65	159 109	1	1	1	1	1	0 2	2 2	2 2
D42	Windfall	South Norfolk NPA Windfall assumption	South_Norfolk	Reasonably Foreseeable	C3	Residential	Dwellings	262	0	262	0	262	32	38 8	6 93	36	39	125	74	125	1	1	1	1	1	1 2	2 2	2 1
D43	2011/0506	Ashwellthorpe: r/o Wood Farm, The Street	South_Norfolk	Near Certain	C3	Residential	Dwellings	31 15	0	31 15	0	31 15	4		0 11		5	15 7	9	15 7	0	0	0	0			0 0	
D44	2006/0171 611073-307750	Aslacton: Coopers Scrap Yard Barford: west of The Hall, off Church Lane	South_Norfolk South_Norfolk	Reasonably Foreseeable Hypothetical	C3	Residential Residential	Dwellings Dwellings	15 10	0	15 10	0	15 0	0		5 0	0	0	7	0	7	0	0	0	0			0 0	0 0
D45				/			,93		-			-	-					-	-	-	-	-				, ,	, ,	, ,

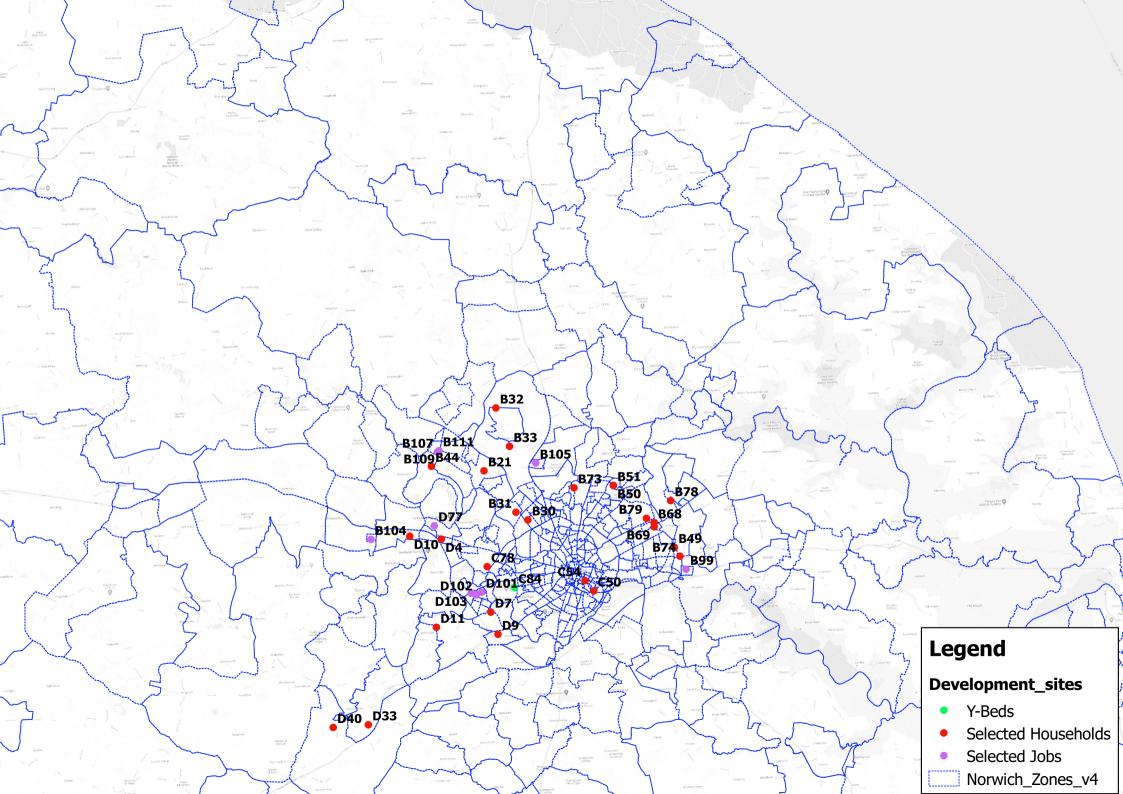
D46 2017/0100	Barnham Broom: Rush Green Road, Bell Road	South Norfolk	Near Certain	C3	Residential	Dwellings	24	0	24	0	24	3	3	8	9	3	4	11	7	11	0	0	0	0	0	0	0	0 0
D47 2014/2041	Brooke: High Green Farm	South_Norfolk	Near Certain	C3	Residential	Dwellings	11	0	11	0	11	1	2	4	4	2	2	5	3	5	0	0	0	0	0	0	0	0 0
D48 2016/0482	Dickleburgh: Langmere Road	South_Norfolk	Near Certain	C3	Residential	Dwellings	14	0	14	0	14	2	2	5	5	2	2	7	4	7	0	0	0	0	0	0	0	0 0
D49 2018/0980	Dickleburgh: west of Norwich Road	South_Norfolk	More than Likely	C3	Residential	Dwellings	22	0	22	0	22	3	3	7	8	3	3	10	6	10	0	0	0	0	0	0	0	0 0
D50 612796-279979	Diss: North of Vinces Road (DIS1)	South_Norfolk	More than Likely	C3	Residential	Dwellings	35	0	35	0	35	4	5	12	12	5	5	17	10	17	0	0	0	0	0	0		0 0
D51 2016/1566	Diss: Frenze Hall Lane (DIS4)	South_Norfolk	Near Certain	C3	Residential	Dwellings	97	0	97	0	97	12	14	32	35	13	14	46	27	46	0	0	0	0	0	0	1	1 0
D52 611371-279423	Diss: South of Park Road (DIS2)	South Norfolk	Hypothetical	C3	Residential	Dwellings	15	0	15	0	0	0	0	0	0	0	0	0	0	0	0	0	0	0	0	0	0	0 0
D53 611522-279565	Diss: Former Hamlins Factory Site (DIS6)	South_Norfolk	Hypothetical	C3	Residential	Dwellings	13	0	13	0	0	0	0	0	0	0	0	0	0	0	0	0	0	0	0	0		0 0
D54 611389-279536	Diss: Former Feather Factory Site (DIS7)	South_Norfolk	Hypothetical	C3	Residential	Dwellings	17	0	17	0	0	0	0	0	0	0	0	0	0	0	0	0	0	0	0	0		0 0
D55 2018/0121	Ditchingham: Tunney's Lane Field	South_Norfolk	Near Certain	C3	Residential	Dwellings	24	0	24	0	24	3	3	8	9	3	4	11	7	11	0	0	0	0	0	0	-	0 0
D56 2018/1317	Earsham: Lodge Field	South_Norfolk	Near Certain	C3	Residential	Dwellings	16	0	16	0	16	2	2	5	6	2	2	8	5	8	0	0	0	0	0	0		0 0
D57 2019/1013	Gillingham: Norwich Road	South_Norfolk	Near Certain	C3	Residential	Dwellings	22	0	22	0	22	3	2	7	8	2	3	10	6	10	0	0	0	0	0	0		0 0
D58 2015/2536	Great Moulton: High Green	South_Norfolk	Near Certain	C3	Residential	Dwellings	7	0	7	0	7	1	1	2	2	1	1	3	2	3	0	0	0	0	0	0		0 0
D59 2011/0026 & 2018/0092	Hales: former workshop, Yarmouth Road (polygon missing)	South_Norfolk	Near Certain	C3	Residential	Dwellings	12	0	12	0	12	1	2	4	4	2	2	6	3	6	0	0	0	0	0	0		0 0
D60 2018/1934	Hales: North of Yarmouth Road	South_Norfolk	Near Certain	C3	Residential	Dwellings	20	0	20	0	20	2	3	7	7	3	3	10	6	10	0	0	0	0	0	0	-	0 0
D61 624513-282815	Harleston: Spirkett's Lane/Limes Close	South_Norfolk	More than Likely	C3	Residential	Dwellings	95	0	95	0	95	11	14	31	34	13	14	45	27	45	0	0	0	0	0	0	1	1 0
D62 2017/0099	Harleston: Spirkett starie/Emies close Harleston: Former Howard Rotavator Works, Mendham Lane	South Norfolk	Near Certain	C3	Residential	Dwellings	35	0	35	0	35	4	5	12	12	- 13	5	17	10	17	0	0	0	0	0	0		0 0
D63 1998/1119	Harleston: Cranes Meadow	South Norfolk	Near Certain	C3	Residential	Dwellings	9	0	9	0	Q	1	1	3	3	1	1	4	3	4	0	0	0	0	0	0		0 0
D64 2019/0864	Hempnall: off Bungay Road, west of Roland Drive	South Norfolk	Near Certain	C3	Residential	Dwellings	23	0	23	0	23	3	3	8	8	3	3	11	7	11	0	0	0	0	0	0		0 0
D65 2016/0853	Loddon: land north of George Lane	South_Norfolk	More than Likely	C3	Residential	Dwellings	126	0	126	0	126	15	18	41	45	17	19	60	36	60	1	0	0	0	0	0		1 1
D66 2018/0598	Pulham Market: Sycamore Farm, Tattlepot Road	South_Norfolk	Near Certain	C3	Residential	Dwellings	10	0	10	0	10	13	10	3	43	17	19	5	30	5	0	0	0	0	0	0		0 0
D67 2017/1649	Rockland St Mary: off Bee Orchid Way	South_Norfolk	Near Certain	C3	Residential	Dwellings	21	0	21	0	21	3	3	7	7	3	3	10	6	10	0	0	0	0	0	0		0 0
D68 610812-279840	Roydon: Denmark Lane (DIS3)	South_Norfolk	Near Certain	C3	Residential	Dwellings	42	0	42	0	42	5	6	14	15	6	6	20	12	20	0	0	0	0	0	0		0 0
D69 615387-279251	Scole: Old Norwich Road	South Norfolk	Reasonably Foreseeable	C3	Residential	Dwellings	15	0	15	0	15	2	2	5	5	2	2	7	4	7	0	0	0	0	0	0	-	0 0
D70 2019/0956	Scole: West of Norwich Road	South Norfolk	Near Certain	C3	Residential	Dwellings	18	0	18	0	18	2	2	6	6	2	2	9	5	9	0	0	0	0	0	0		0 0
D71 2017/0225	Tacolneston: Land adj. The Fields	South Norfolk	Near Certain	C3	Residential	Dwellings	21	0	21	0	21	3	2	7	7	2	3	10	6	10	0	0	0	0	0	0		0 0
D72 2017/2302	Thurlton: Beccles Road, west of College Road	South Norfolk	Near Certain	C3	Residential	Dwellings	25	0	25	0	25	3	4	8	9	2	4	12	7	12	0	0	0	0	0	0		0 0
D73 629224-294211	Woodton: rear of Georges House, The Street	South_Norfolk	Near Certain	C3	Residential	Dwellings	22	0	22	0	22	2	2	7	8	2	2	10	6	10	0	0	0	0	0	0		0 0
D73 029224-294211 D74 Micro	SN Rural sites of 1 to 9 units with pp at 31 March 2019 (discounted)	South_Norfolk	Near Certain	C3	Residential	Dwellings	395	0	395	0	395	48	57	130	141	55	58	188	112	188	2	1	1	1	1	1	2	2 2
D75 Windfall	South Norfolk Rural Area Windfall Assumption	South_Norfolk	Reasonably Foreseeable	C3	Residential	Dwellings	262	0	262	0	262	32	38	86	93	36	39	125	74	125	1	1	1	1	1	1	2	2 2
D76 628184-300537	Brooke (BKE3) 4.8ha, B1, B2, B8, mostly developed	South Norfolk	Reasonably Foreseeable	B1,B2,B8	Mixed Business		5000	80	0	53	0	11	30	1	2	4	10	13	7	11	1	1	0	1	1	0		1 0
D77 615483-311208	Costessey, Longwater (COS3) 13.3ha, B1, B2, B8	South_Norfolk	Reasonably Foreseeable	B1,B2,B8	Mixed Business		133000	2128	0	1404	0	304	88	35	54	105	271	359	193	305	28	14	6	17	18	6		32 12
D78 612774-279548	Diss (DIS8), 2.89ha B1 employment uses	South Norfolk	Reasonably Foreseeable	B1,82,86	Business	SQM	28900	257	0	170	0	71	10	4	6	15	56	77	25	60	1	0	1	1/	0	0	1	1 1
D79 613041-280105	Diss (DIS9), 4.22ha, B2, B8 employment uses	South Norfolk	Reasonably Foreseeable	B2.B8	Mixed Business		42200	291	0	192	0	10	6	2	1	7	14	12	14	15	5	2	1	2	3	1	8	4 2
D80 613030-279885	Diss (DIS10), 4.22rla, 62, 66 employment uses Diss (DIS10), 3.7ha, B1, B2, B8	South_Norfolk	Reasonably Foreseeable	B1.B2.B8	Mixed Business		37000	592	0	391	0	85	24	10	15	29	75	100	54	85	8	4	2	5	5	2	-	9 3
D81 624778-283864	Harleston (HAR5), 1.23 ha, mixed use B1, small scale foodstore (A1	South_Norfolk	,	B1,B2,B0			12300	164	0	108	0	45	60	72	30	61	73	75	121	145	0	0	0	0	0	0	1	1 1
D82 624618-282753	Harleston (HAR6), 1.6ha, B1 and B2	South_Norfolk	Hypothetical Reasonably Foreseeable	B1,B2	Mixed Business Mixed Business		16000	158	0	104	0	13	5	2	1	D1	14	14	10	15	0	0	0	0	0	0	1	1 0
D83 624882-282572	Harleston (HAR7), 4ha, B1, B2, B8	South Norfolk	Reasonably Foreseeable	B1.B2.B8	Mixed Business		40000	640	0	422	0	92	26	10	16	32	81	108	58	92	8	4	2	5	5	2		10 4
D84 615457-300148	Hethel (HETHEL2) 20ha, advanced engineering and technology bas	South_Norfolk	Reasonably Foreseeable	B1.B2	Mixed Business		200000	1975	0	1304	0	161	59	20	18	66	171	179	125	191	5	4	3	4	4	2		8 5
D85 603328-302299	Hingham (HIN2), 2.24ha, B1, B2, B8	South_Norfolk	Reasonably Foreseeable	B1,B2,B8	Mixed Business		2240	36	0	36	0	8	2	1	10	2	7	9	5	8	1	0	0	0	0	0	1	1 0
D86 2017/2794	Keswick (KES2), 4ha, B1 business park	South Norfolk	More than Likely	B1	Business	SQM	9400	84	0	55	0	23	2	1	2	5	18	25	8	20	0	0	0	0	0	0	-	0 0
D87 2017/2794	Keswick (KES2), 4ha, B1 business park	South_Norfolk	More than Likely	B1	Business	SQM	9401	84	0	55	0	23	3	1	2	5	18	25	8	20	0	0	0	0	0	0		0 0
D88 2017/2794	Keswick (KES2), 4ha, B1 business park	South_Norfolk	More than Likely	B1	Business	SQM	9402	84	0	55	0	23	3	1	2	5	18	25	8	20	0	0	0	0	0	0	_	0 0
D89 637040-297898	Loddon (LOD2 - Little Money Road), 1.1ha, B1, B2, B8	South_Norfolk	More than Likely	B1.B2	Mixed Business	SQM	11000	109	0	72	0	0	3	1	1	4	9	10	7	11	0	0	0	0	0	0	-	0 0
D90 636692-297875	Loddon (LOD3 - Beccles Road), 1.84ha, B1, B2, B8	South Norfolk	More than Likely	B1.B2.B8	Mixed Business		18400	294	0	194	0	42	12	5	8	15	37	50	27	42	4	2	1	2	2	1		4 2
D90 030092-297673 D91 2018/2732	Long Stratton AAP (LNGS2 - Tharston Industrial Estate) 2.5ha	South_Norfolk	More than Likely	B1,B2,B8	Mixed Business		22000	352	0	232	0	50	15	6	9	17	45	59	32	51	5	2	1	3	3	1		5 2
D92 625795-302802	Poringland (POR3), 4.3ha, B1 business park	South_Norfolk	Reasonably Foreseeable	B1,B2,B8	Mixed Business		43000	688	0	454	0	98	28	11	18	34	88	116	62	99	9	5	2	5	6	2		10 4
D93 612459-301527	Wymondham AAP (WYM5) Browick Road	South_Norfolk	Reasonably Foreseeable	B1,B2,B8	Mixed Business		150000	2400	0	1584	0	343	99	39	61	118	305	405	217	344	32	16	7	19	20	7		36 14
D94 610543-300701	Wymondham AAP (WYM6) Chestnut Drive Business Park	South_Norfolk	Reasonably Foreseeable	B1,B2,B8	Mixed Business		50000	800	0	528	0	114	33	13	20	39	102	135	72	115	11	5	2	6	7	2		12 5
D95 2017/2924	Wymondham AAP (WYM7) Elm Farm Business Park (1.48ha)	South Norfolk	Reasonably Foreseeable	B1,B2,B0	Business	SQM	2309	21	0	21	0	Q Q	1	0	1	27	7	9	3	7	0	0	0	0	0	0		0 0
D95 2017/2924 D96 0	Wymondham AAP (WYM7) EIM Farm Business Park (1.48ha) Wymondham AAP (WYM7) EIM Farm Business Park (1.48ha)	South_Norfolk	Reasonably Foreseeable	B2	Industrial	SQM	298	3	0	3	0	1	0	0	0	0	1	1	<u>ع</u>	1	0	0	0	0	0	0	-	0 0
D97 0	Wymondham AAP (WYM7) Elm Farm Business Park (1.48ha)	South Norfolk	Reasonably Foreseeable	B8	Warehouse	SQM	298	1	0	1	0	0	0	0	0	0	0	0	0	0	0	0	0	0	0	0		0 0
D98 0	Wymondham AAP (WYM7) Elif Farm Business Park (1.46ha)	South Norfolk	Reasonably Foreseeable	D0	Leisure	SQM	379	2	0	2	0	0	0	0	0	0	0	0	0	0	0	0	0	0	0	0		0 0
D99 611389-279536	Diss (DIS7), 2.21ha, non food retail, leisure (D2), offices (A2 only)	South_Norfolk	Reasonably Foreseeable	D2,A2	Mixed Business	SQM	22100	152	0	101	0	26	22	50	15	21	55	41	44	105	0	0	0	0	1	0	0	1 0
D100 2012_1477E	Norwich Research Park North East site	South_Norfolk	Near Certain	B1b	R&D	SQM	24610	197	0	197	0	82	12	5	7	17	65	89	29	70	1	0	1	1	0	0	2	1 1
D100 2012_1477E D101 2012_1477W	Norwich Research Park North West site	South_Norfolk	Near Certain	B1b	R&D	SQM	43640	349	0	349	0	146	21	8	12	30	116	158	51	124	1	1	1	1	1	1	_	2 2
D102 2012_1880E	Norwich Research Park South East site	South_Norfolk	Near Certain	B1b	R&D	SQM	56805	454	0	454	0	190	27	11	15	39	151	205	67	162	2	1	1	2	1	1	4	2 2
D103 2012_1880W	Norwich Research Park South West site	South_Norfolk	Near Certain	B1b	R&D	SQM	47580	381	0	381	0	159	23	9	13	33	126	172	56	136	2	1	1	2	1	1	3	2 2
1	1	ı	1		1			1	1	1	1	1	1 1			1		1 1		1		1	1	1	1	1	1	1











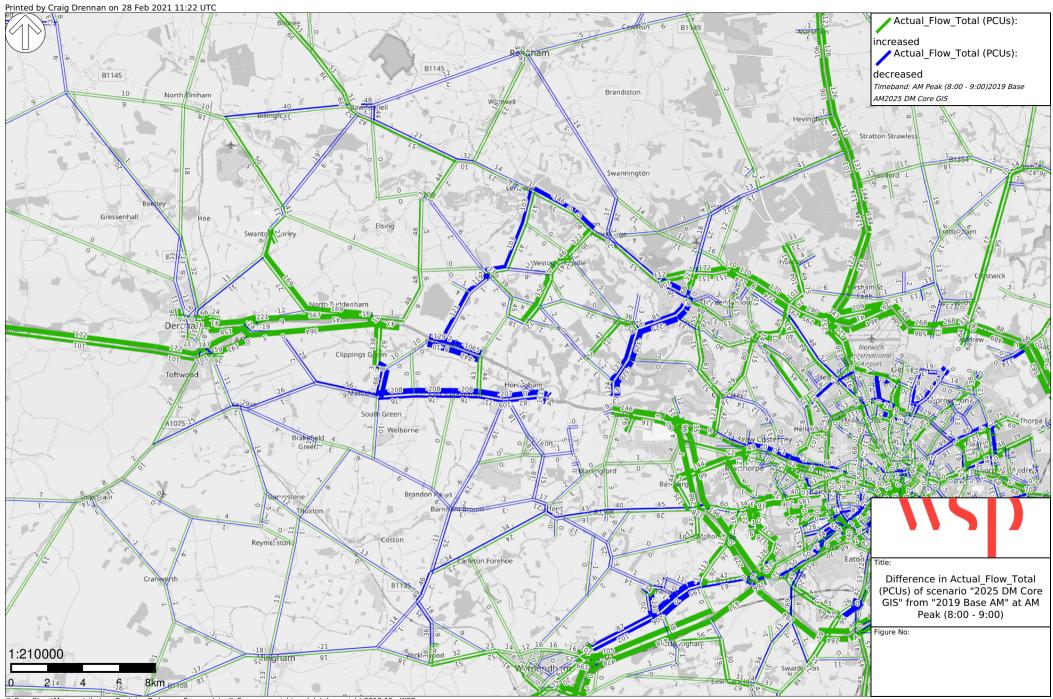
Appendix B

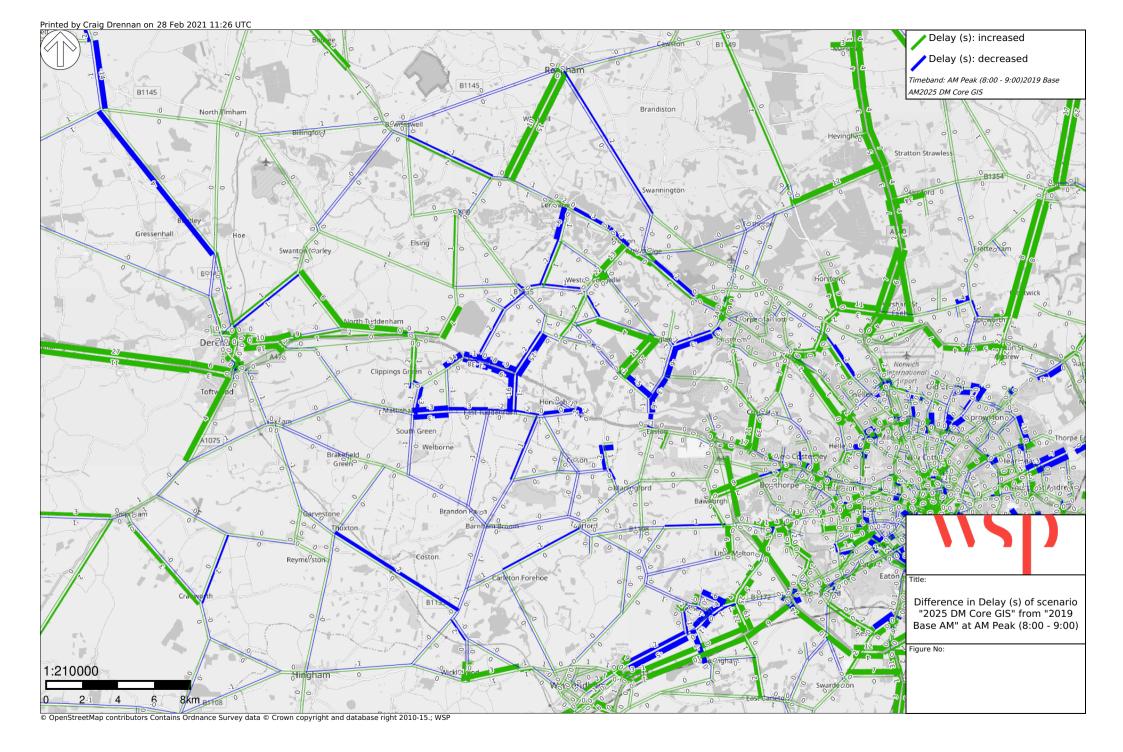
CORE GROWTH: 2025 DM VERSUS 2019 BASE YEAR (AM PEAK, INTER PEAK AND PM PEAK)

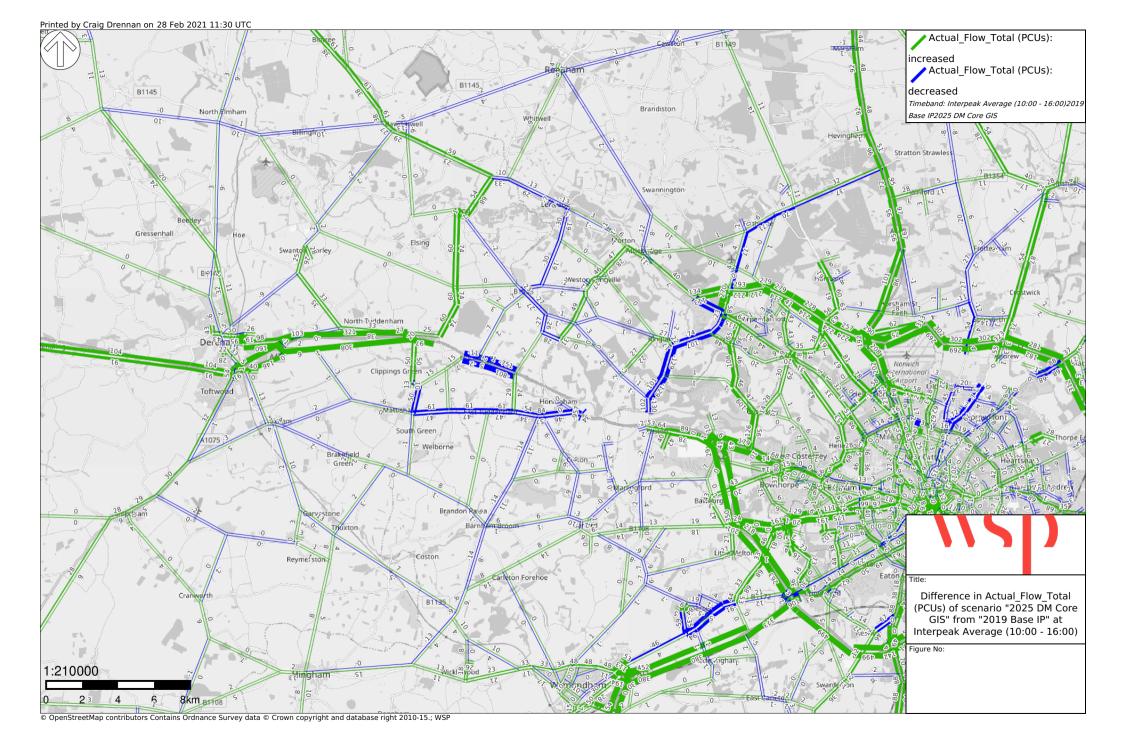


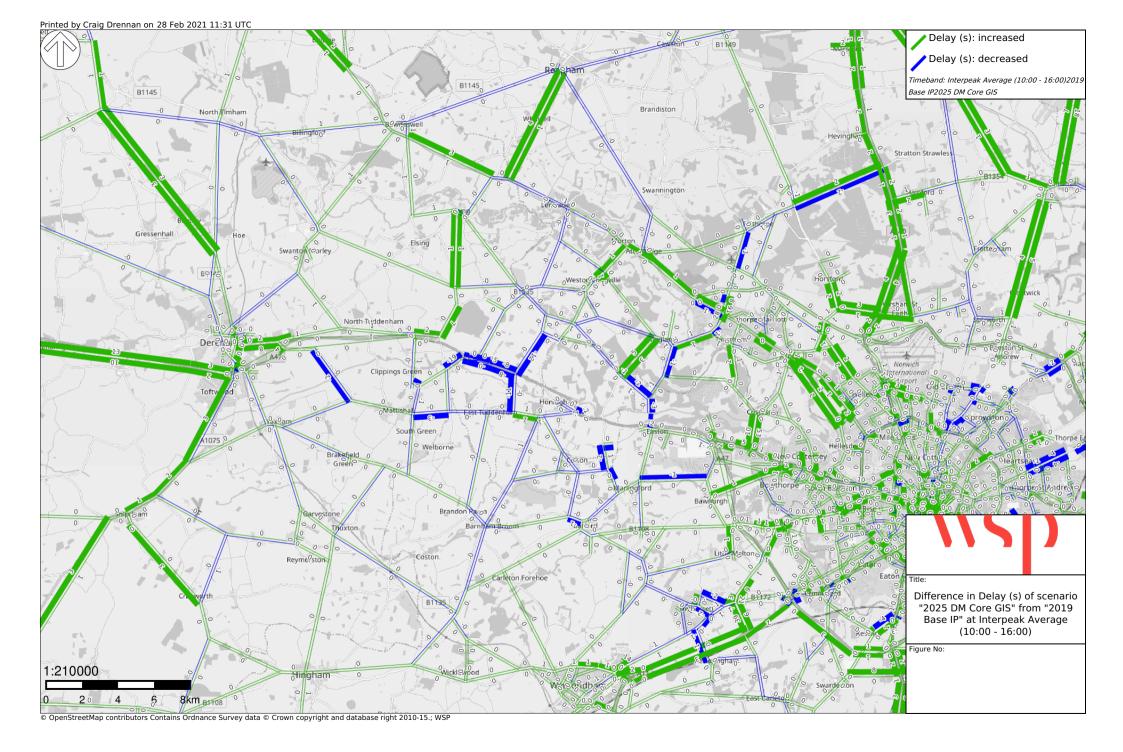


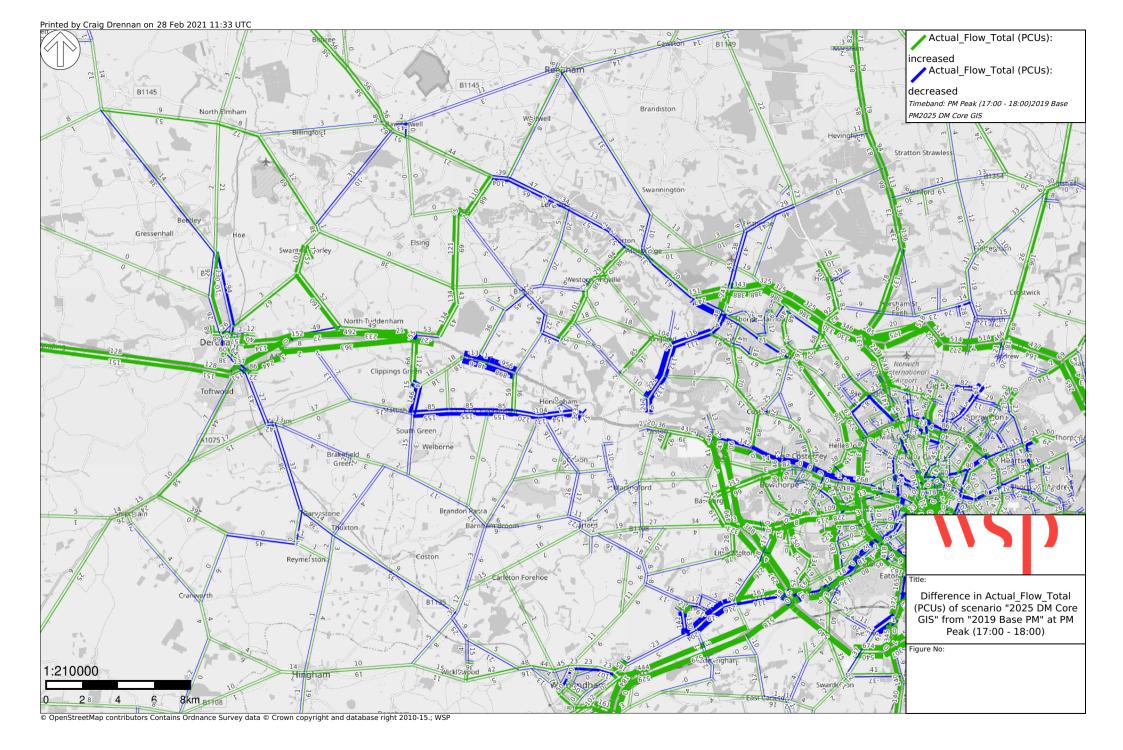
Norwich Western Link Project No.: 70067230 | Our Ref No.: 70067230-003 Norfolk County Council **WSP** March 2021

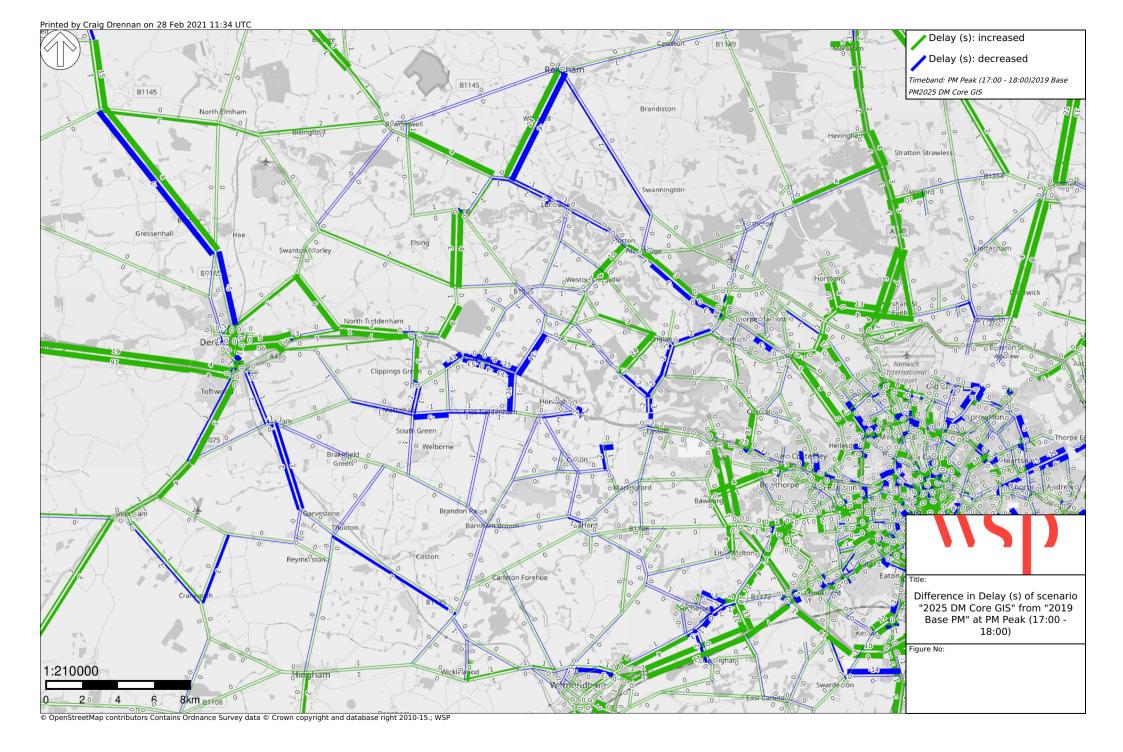












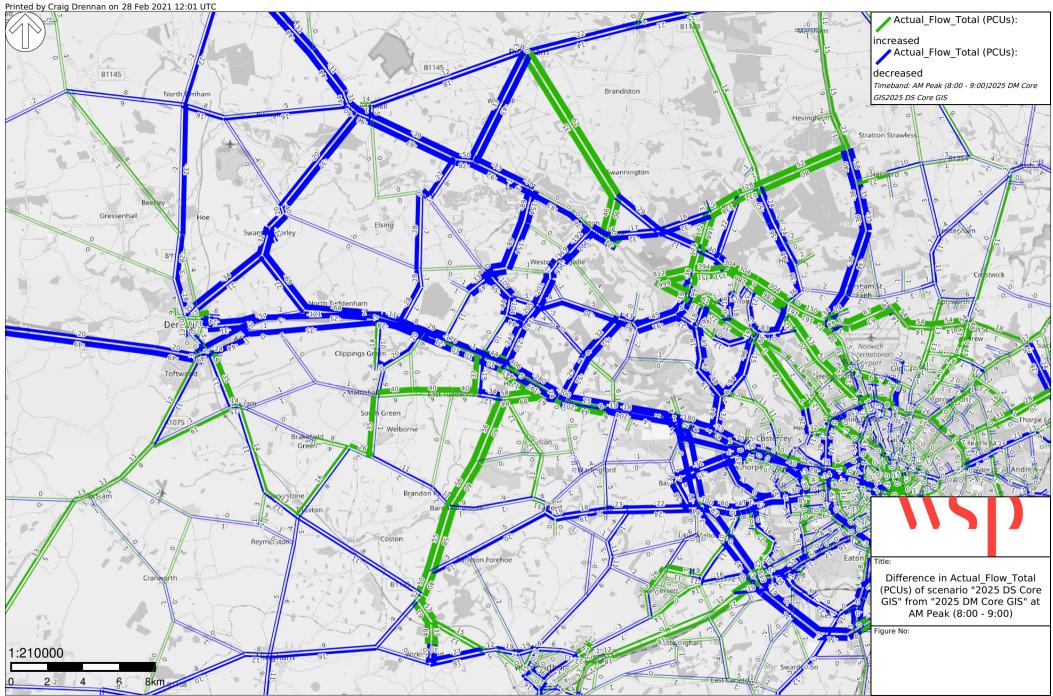
Appendix C

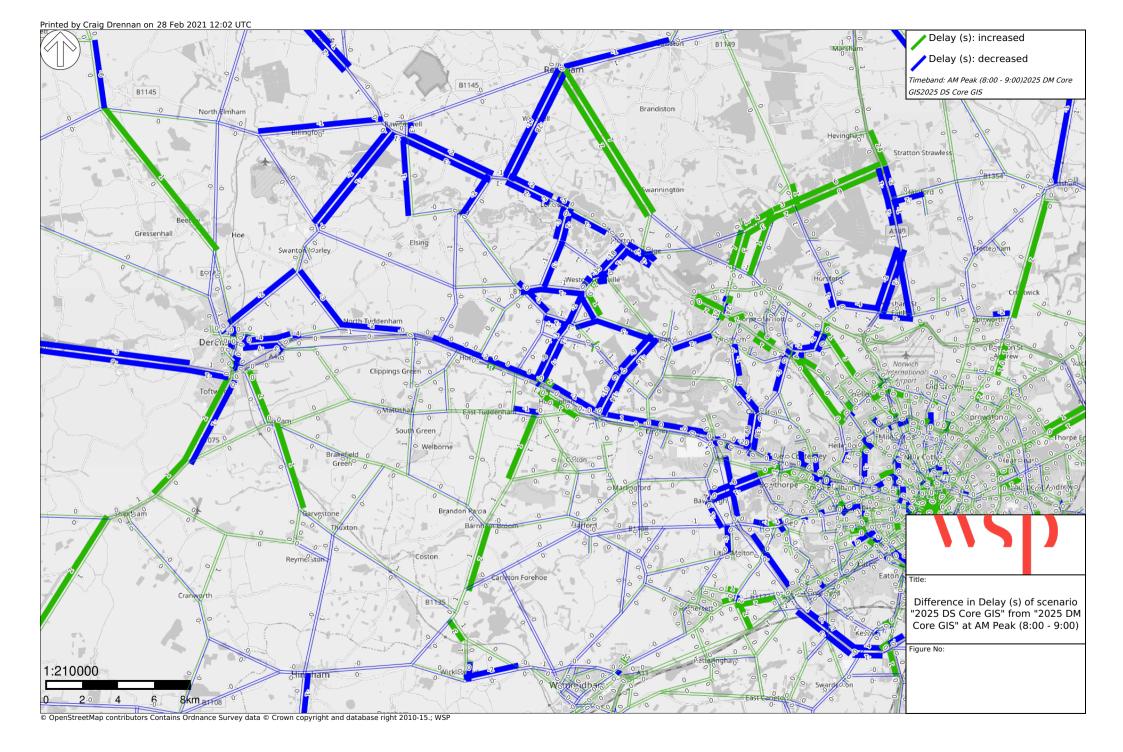
CORE GROWTH: 2025 DS VERSUS 2025 DM (AM PEAK, INTER PEAK AND PM PEAK)

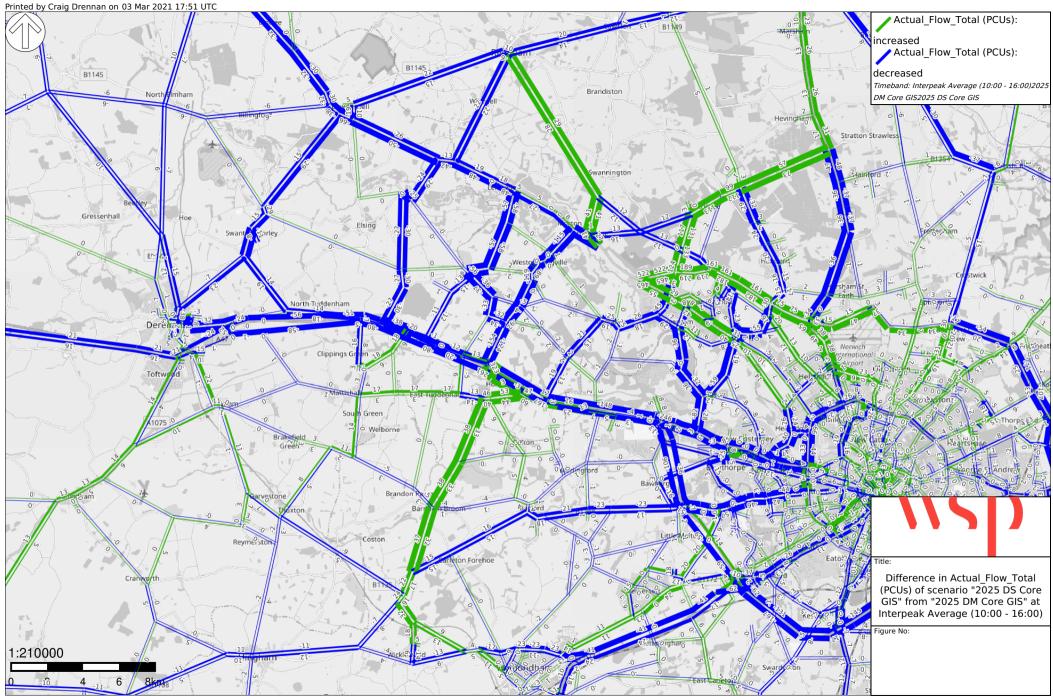


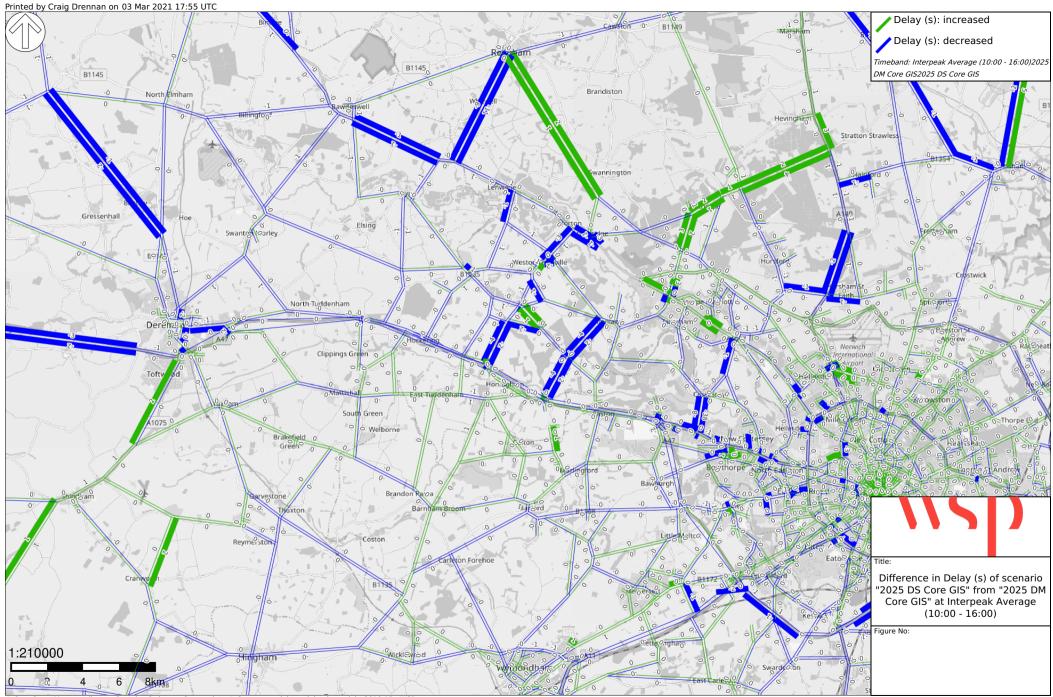


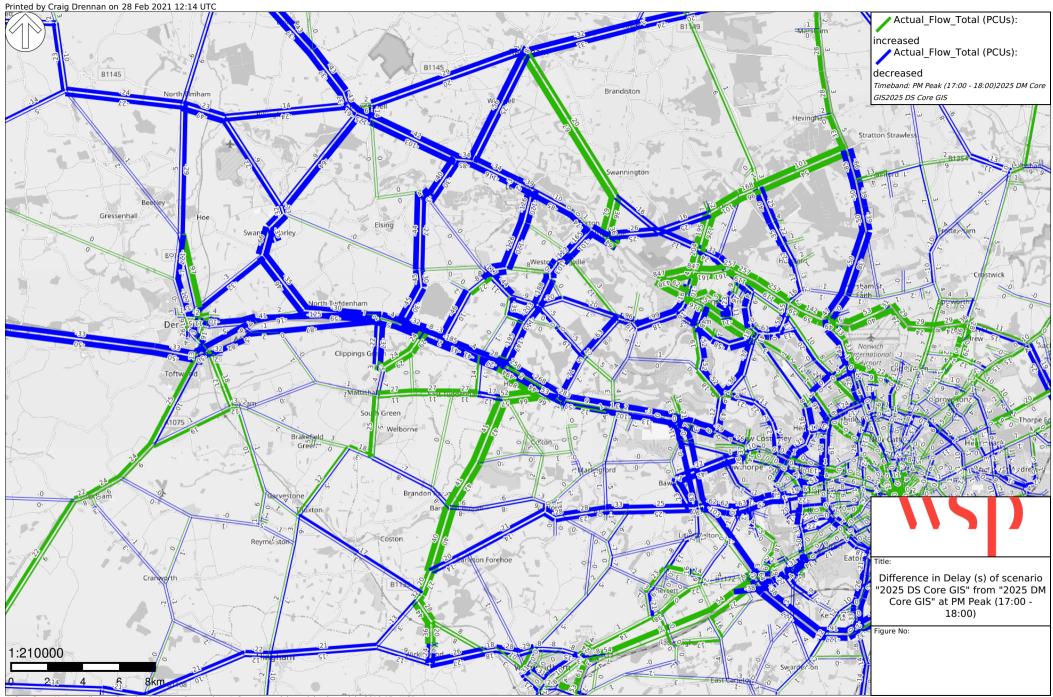
Norwich Western Link Project No.: 70067230 | Our Ref No.: 70067230-003 Norfolk County Council **WSP** March 2021



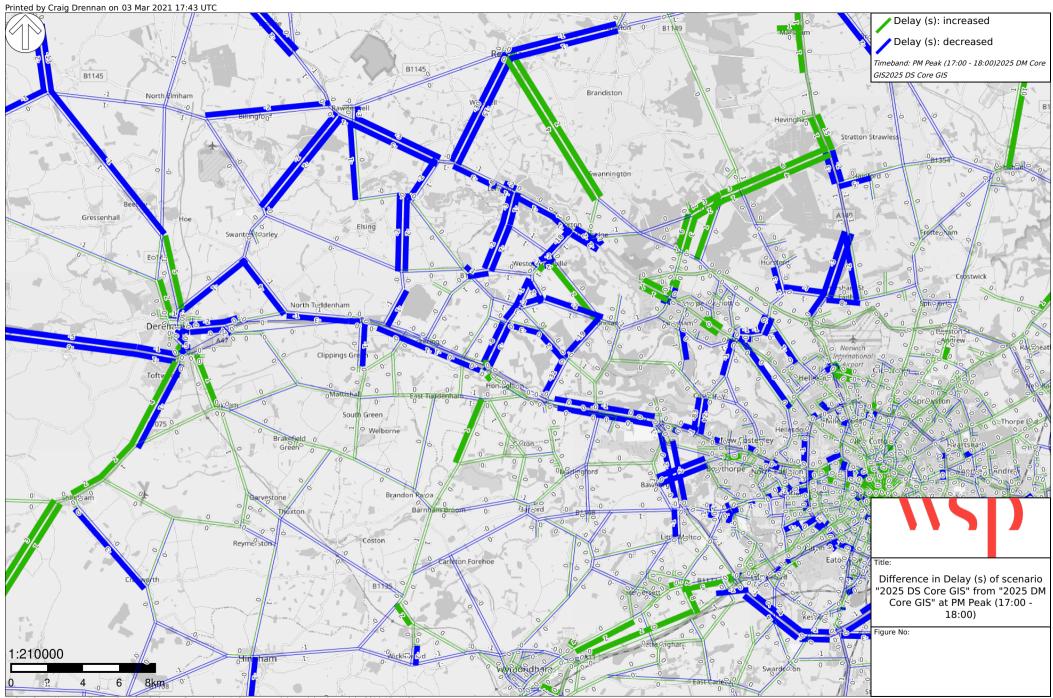








[©] OpenStreetMap contributors Contains Ordnance Survey data © Crown copyright and database right 2010-15.; WSP

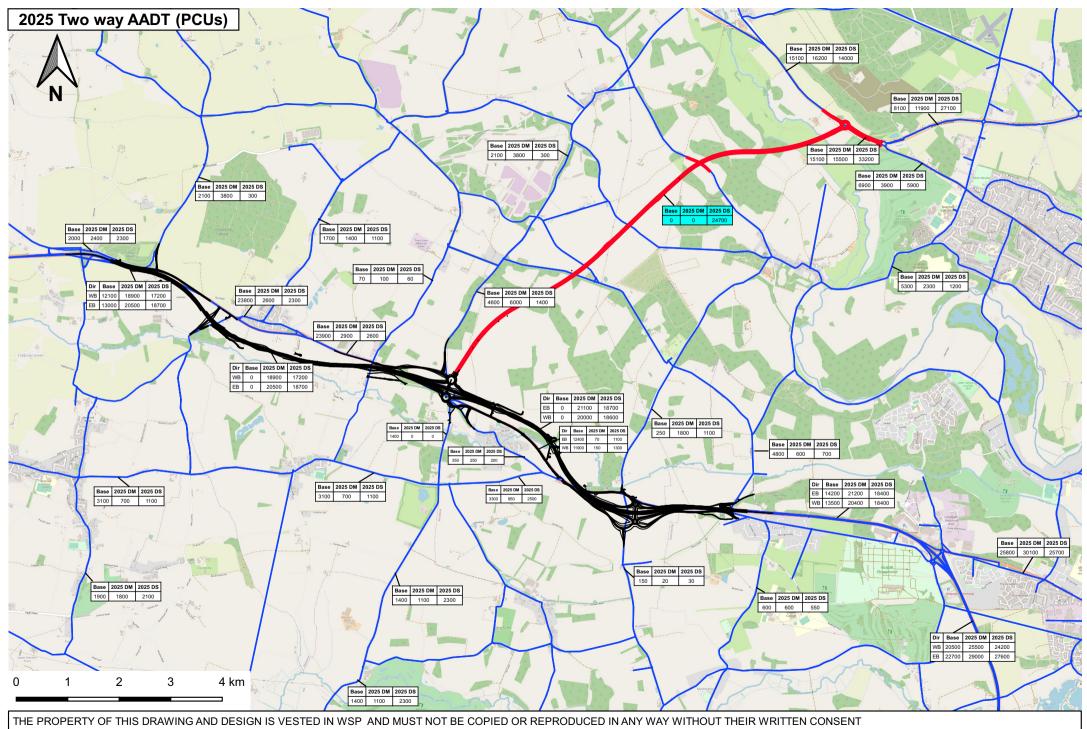


Appendix D

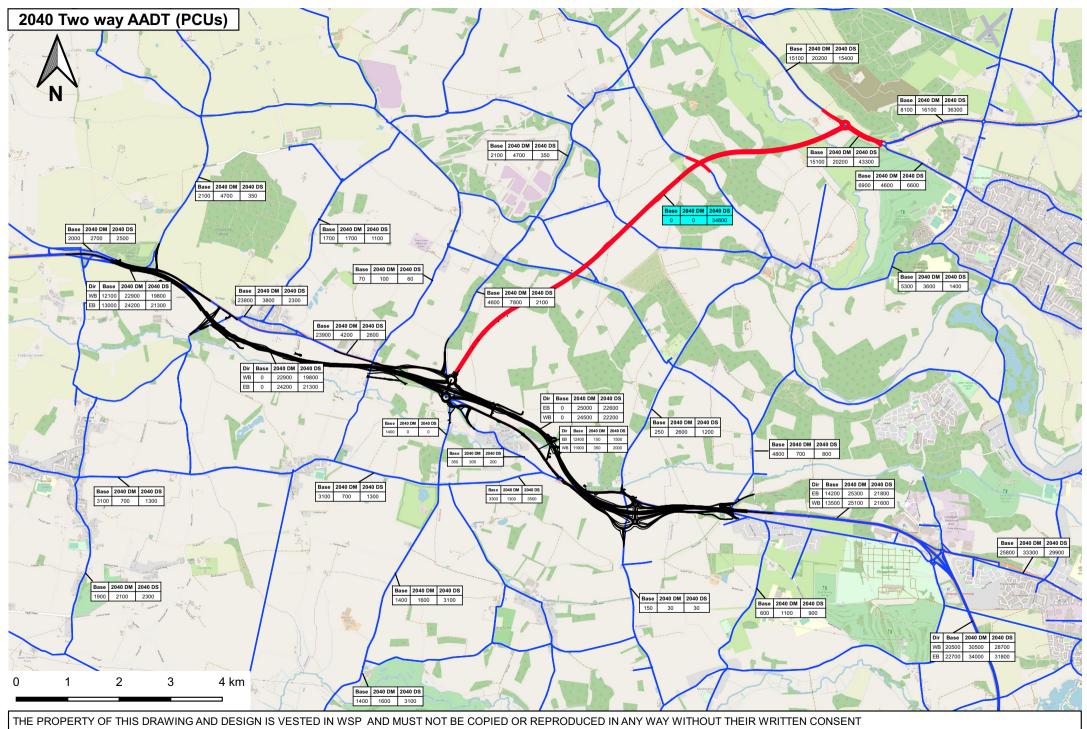
CORE GROWTH - 2025 AND 2040 AADT FLOW PLOTS







CONTAINS ORDNANCE SURVEY DATA © CROWN COPYRIGHT AND DATABASE RIGHT 2020, ENVIRONMENT AGENCY INFORMATION © ENVIRONMENT AGENCY AND DATABASE RIGHT 2020



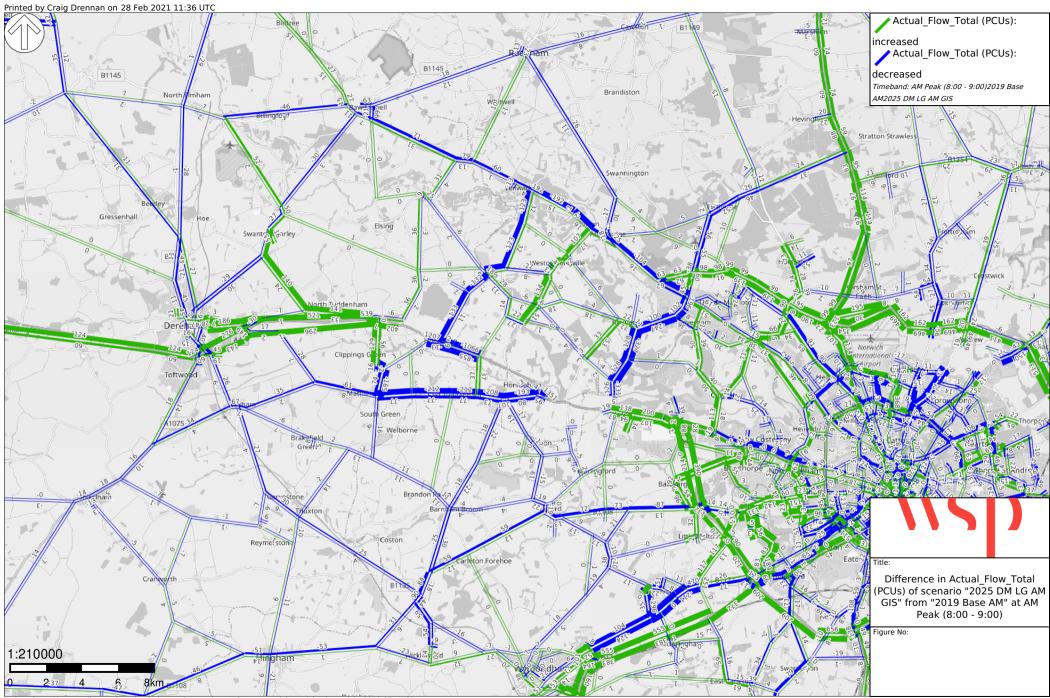
CONTAINS ORDNANCE SURVEY DATA © CROWN COPYRIGHT AND DATABASE RIGHT 2020, ENVIRONMENT AGENCY INFORMATION © ENVIRONMENT AGENCY AND DATABASE RIGHT 2020

Appendix E

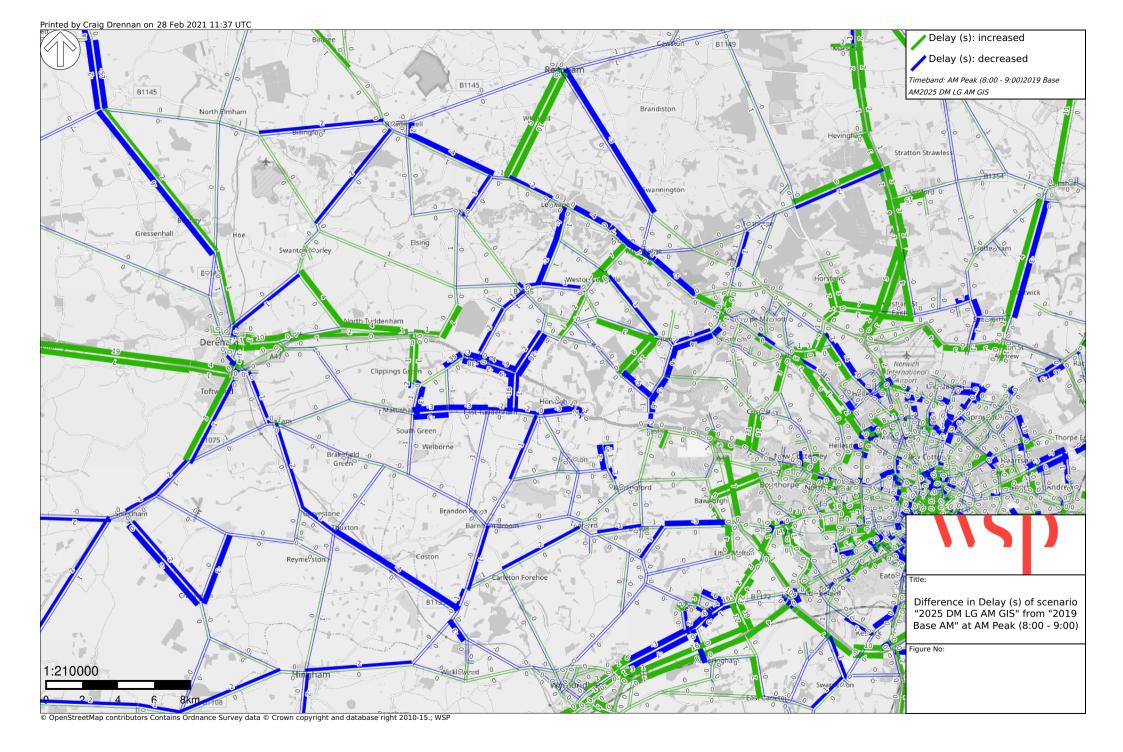
LOW GROWTH: 2025 DS VERSUS 2019 BASE YEAR (AM PEAK, INTER PEAK AND PM PEAK)

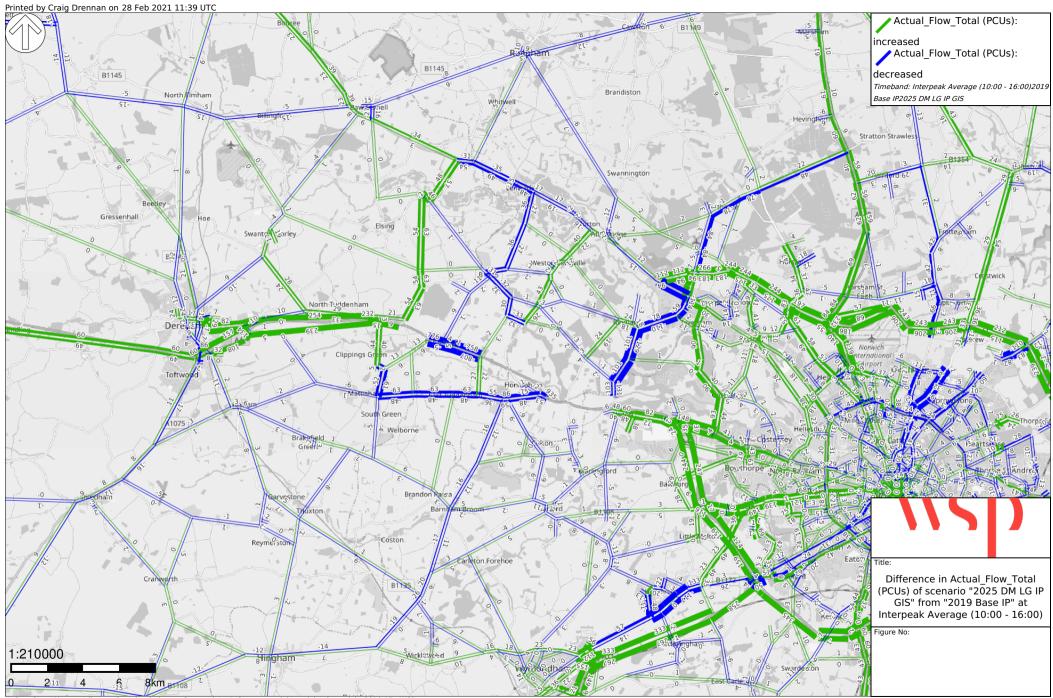




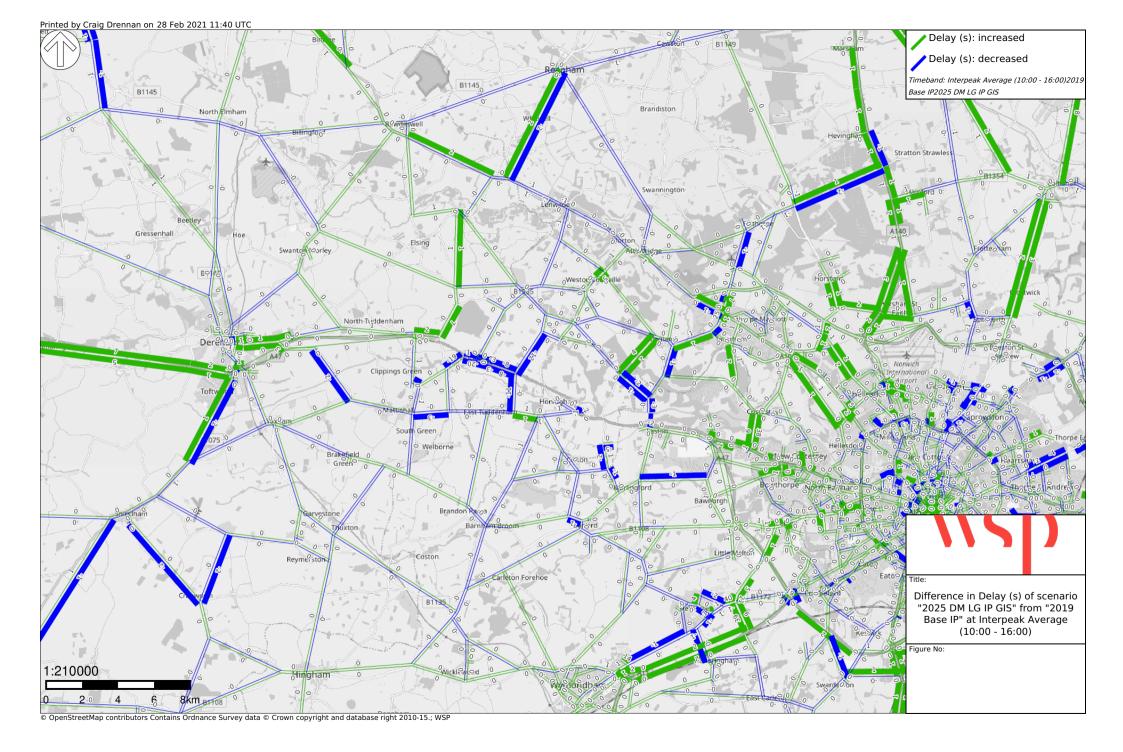


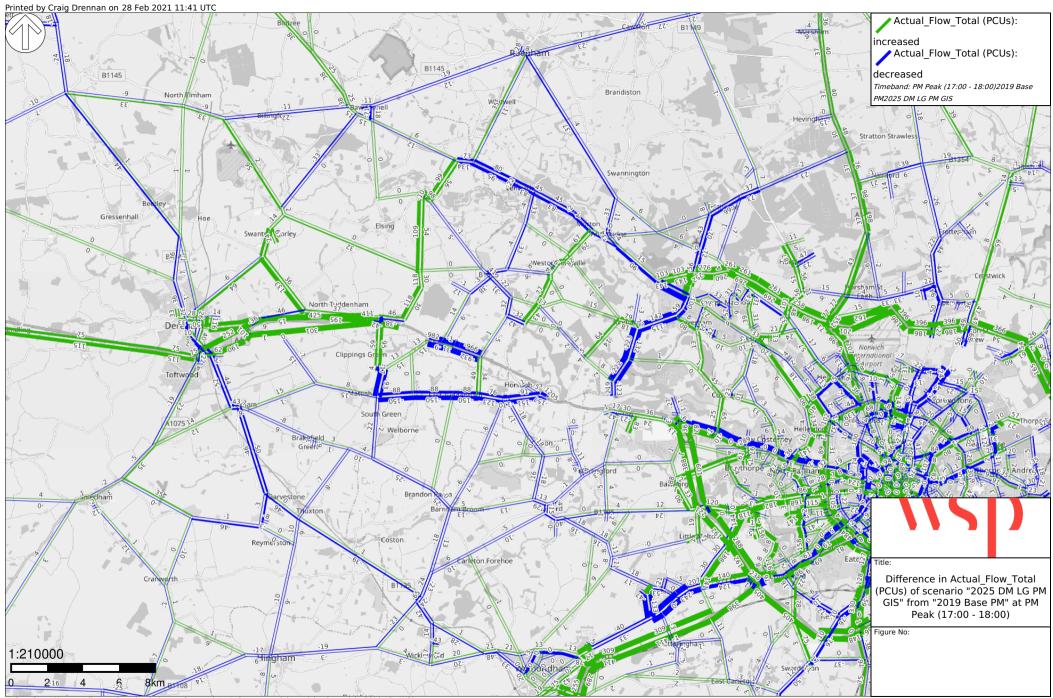
[©] OpenStreetMap contributors Contains Ordnance Survey data © Crown copyright and database right 2010-15.; WSP

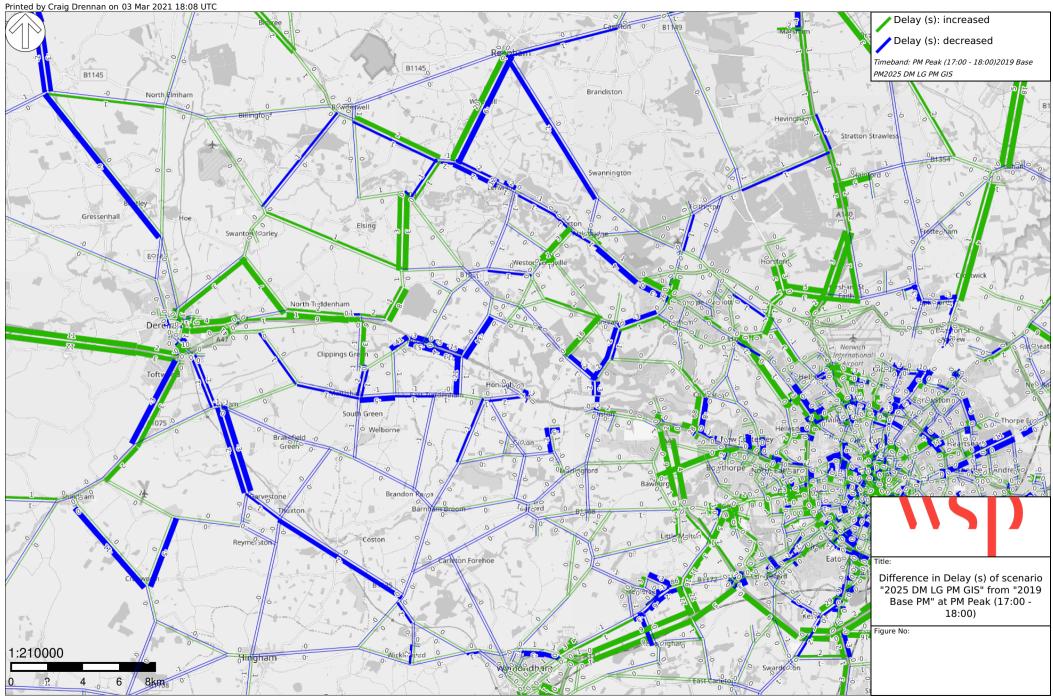




[©] OpenStreetMap contributors Contains Ordnance Survey data © Crown copyright and database right 2010-15.; WSP





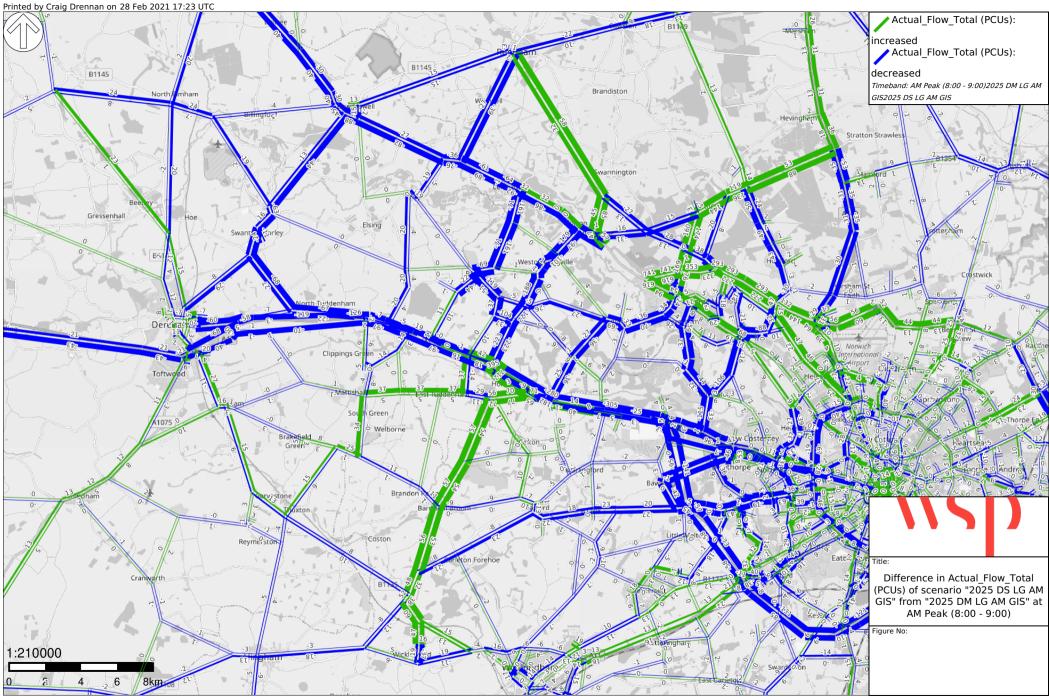


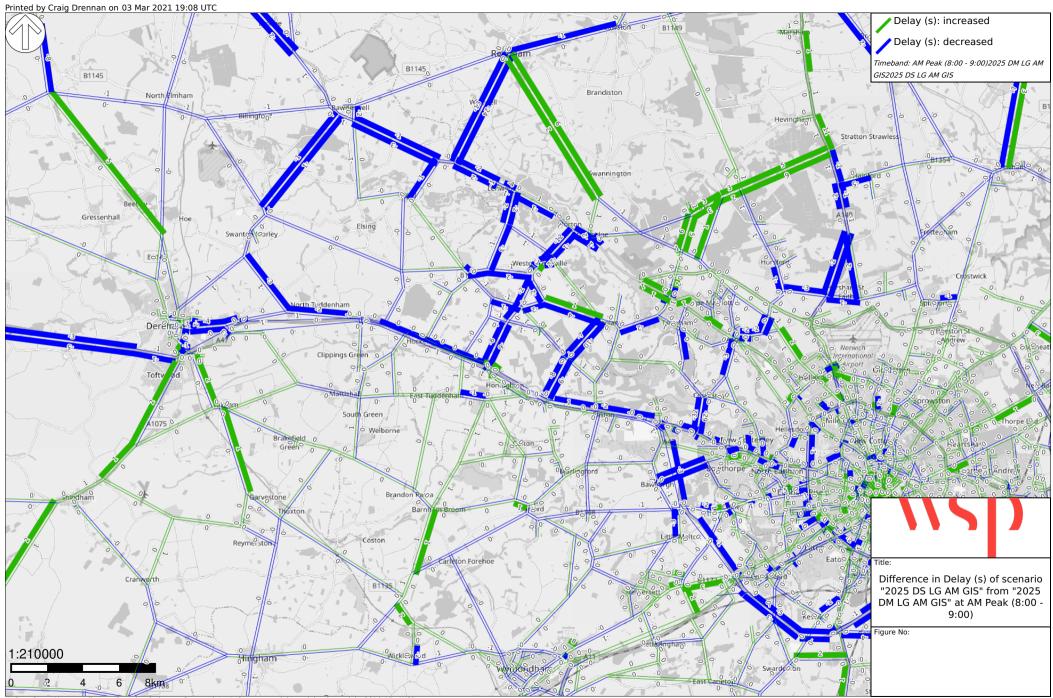
Appendix F

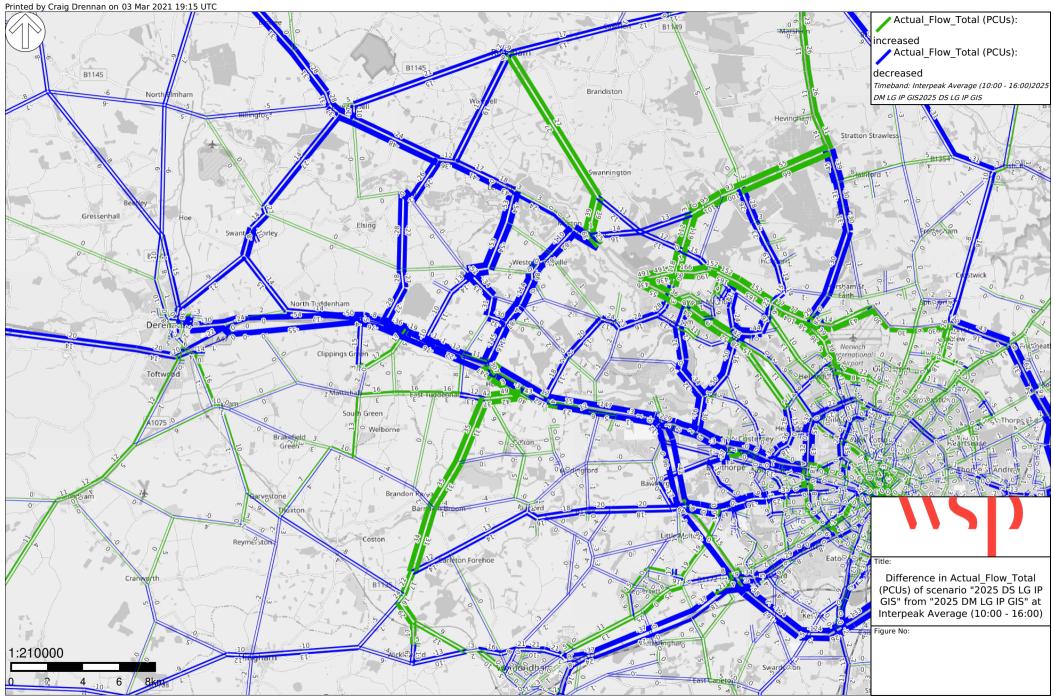
LOW GROWTH: 2025 DS VERSUS 2025 DM (AM PEAK, INTER PEAK AND PM PEAK)

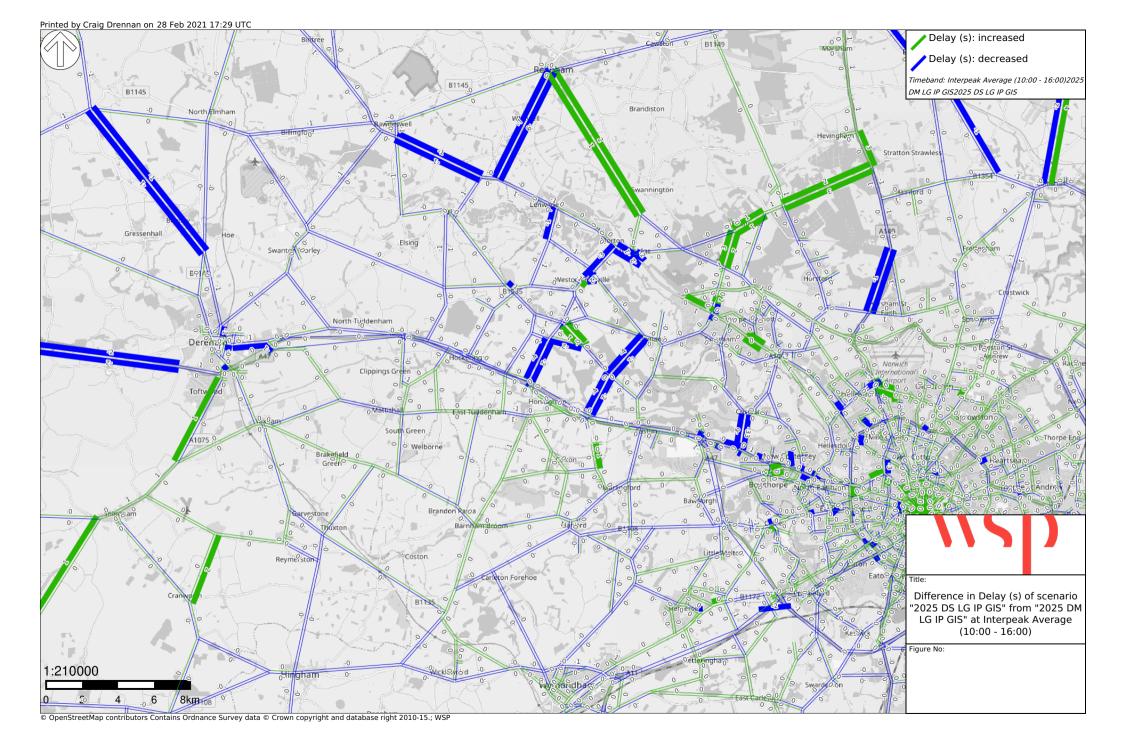


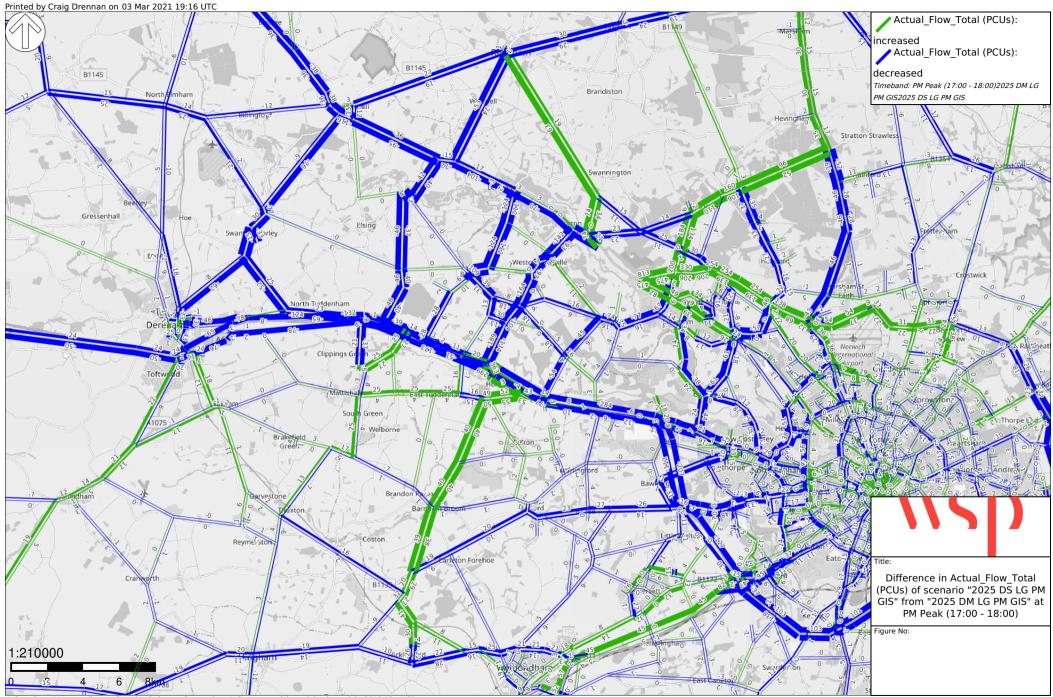


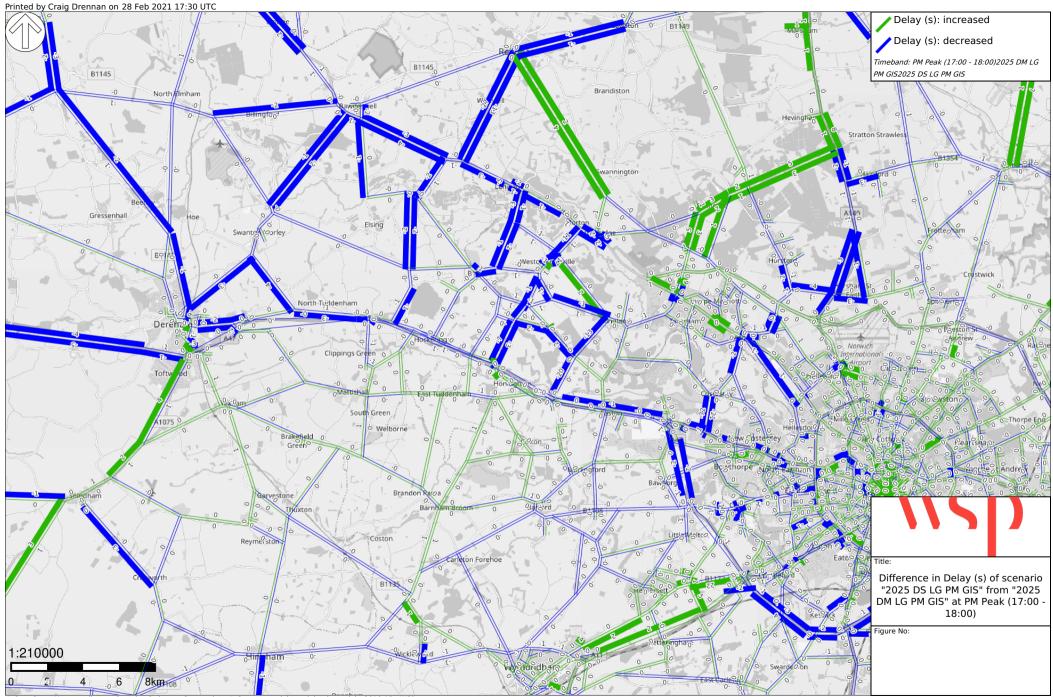










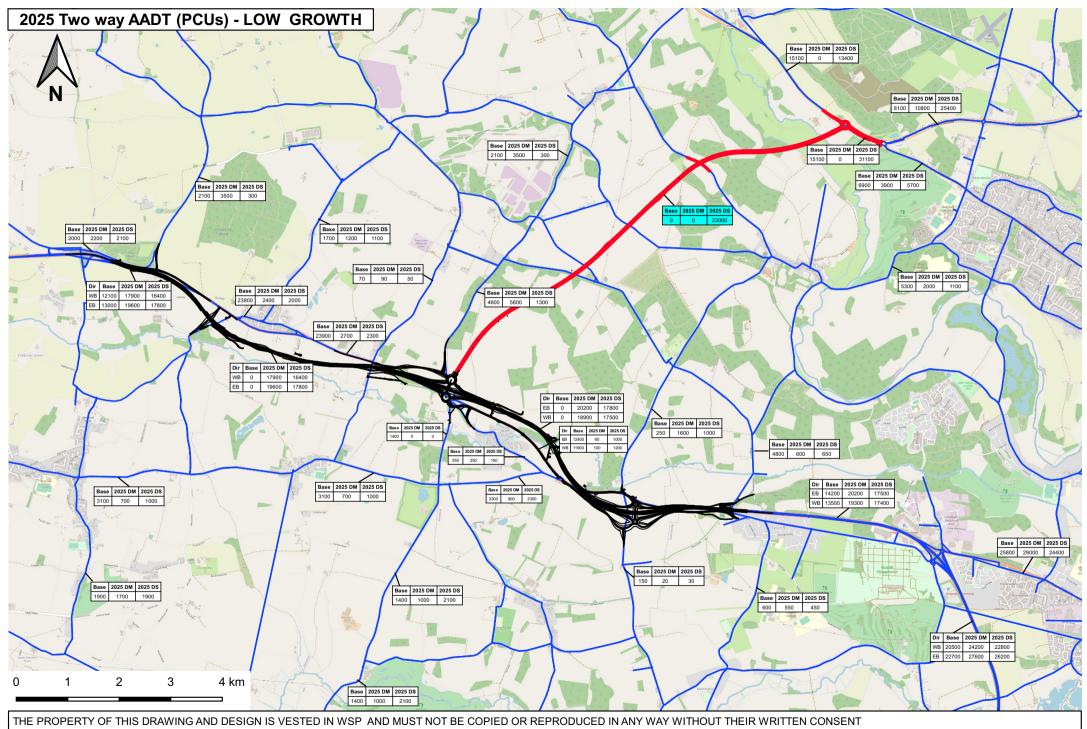


Appendix G

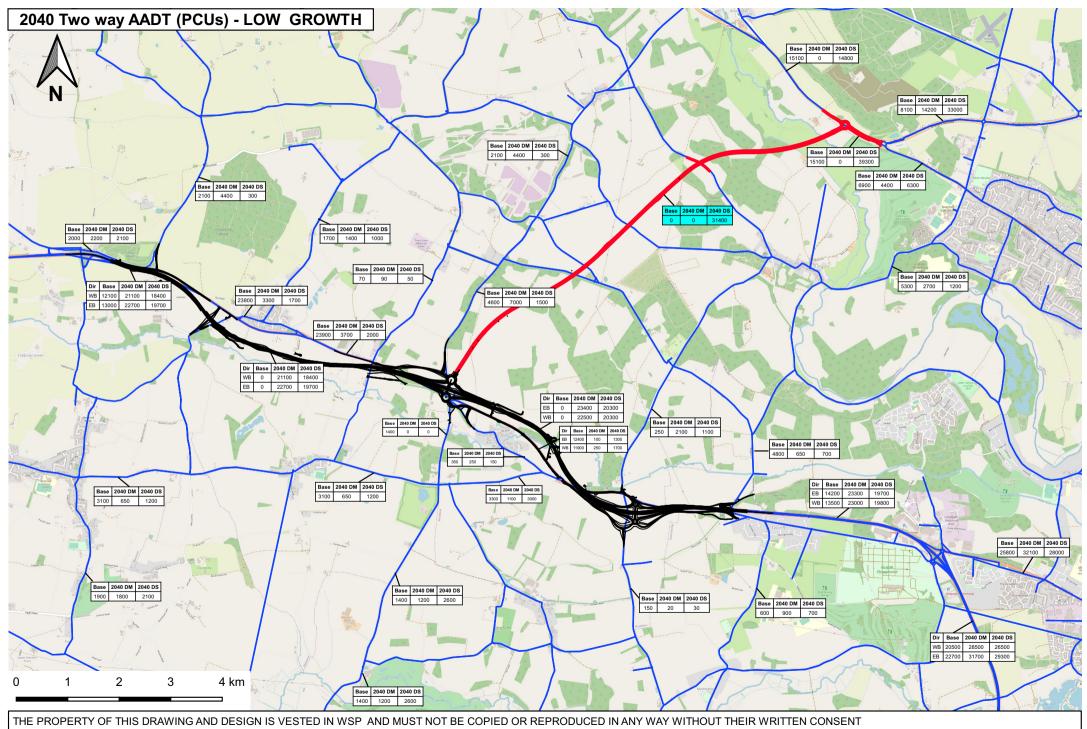
LOW GROWTH: 2025 AND 2040 AADT FLOW PLOTS







CONTAINS ORDNANCE SURVEY DATA © CROWN COPYRIGHT AND DATABASE RIGHT 2020, ENVIRONMENT AGENCY INFORMATION © ENVIRONMENT AGENCY AND DATABASE RIGHT 2020



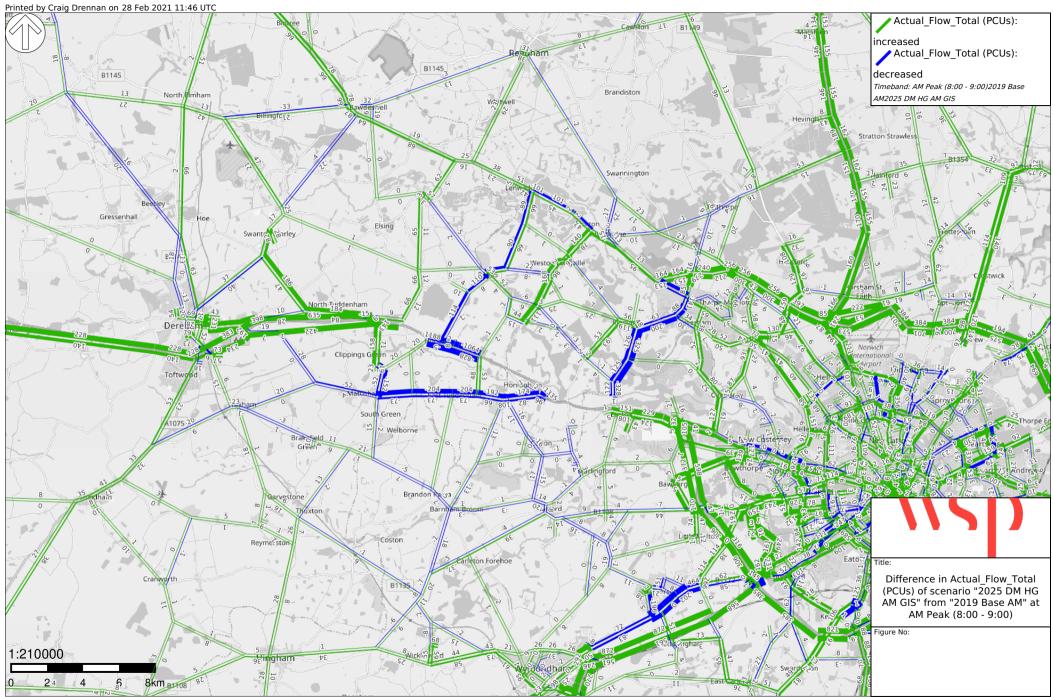
CONTAINS ORDNANCE SURVEY DATA © CROWN COPYRIGHT AND DATABASE RIGHT 2020, ENVIRONMENT AGENCY INFORMATION © ENVIRONMENT AGENCY AND DATABASE RIGHT 2020

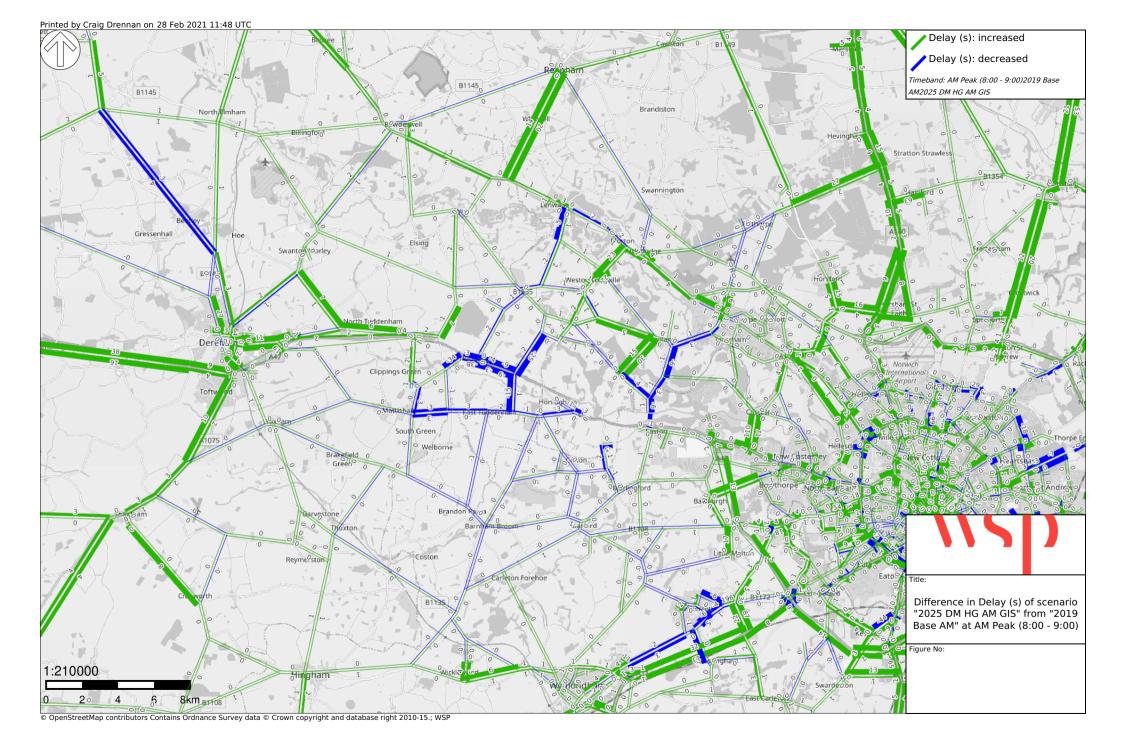
Appendix H

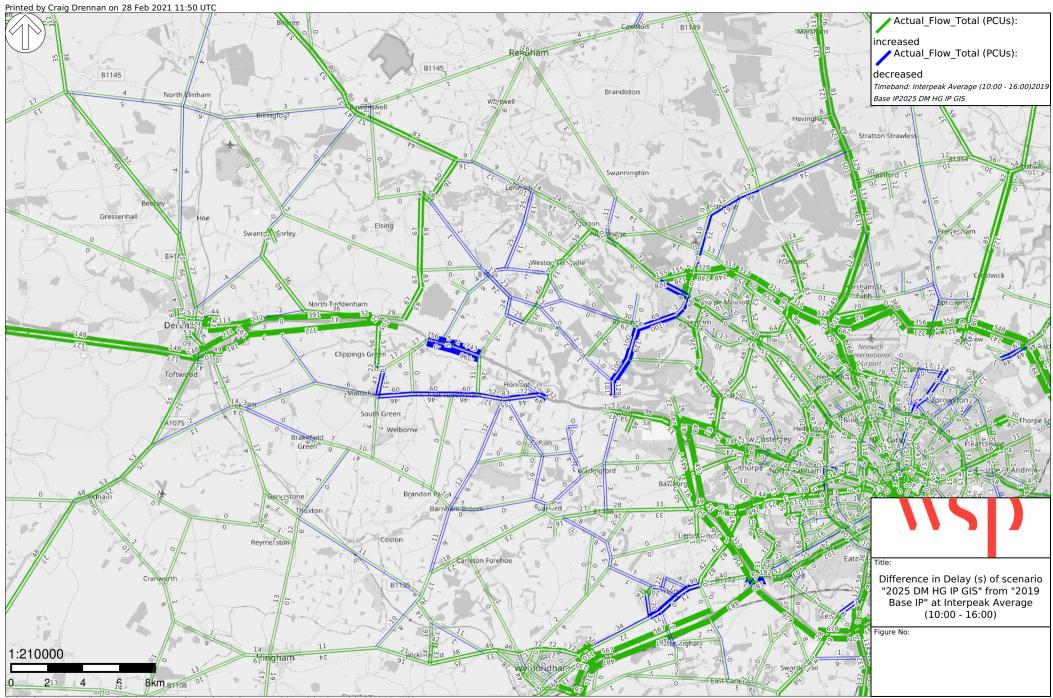
HIGH GROWTH: 2025 DS VERSUS 2019 BASE YEAR (AM PEAK, INTER PEAK AND PM PEAK)

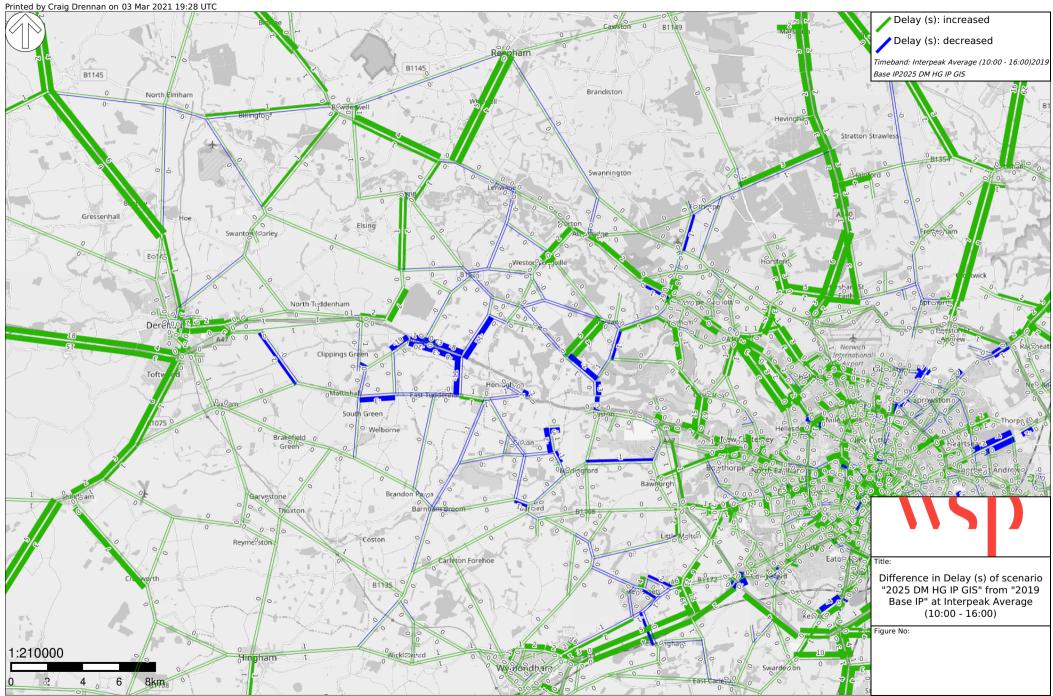


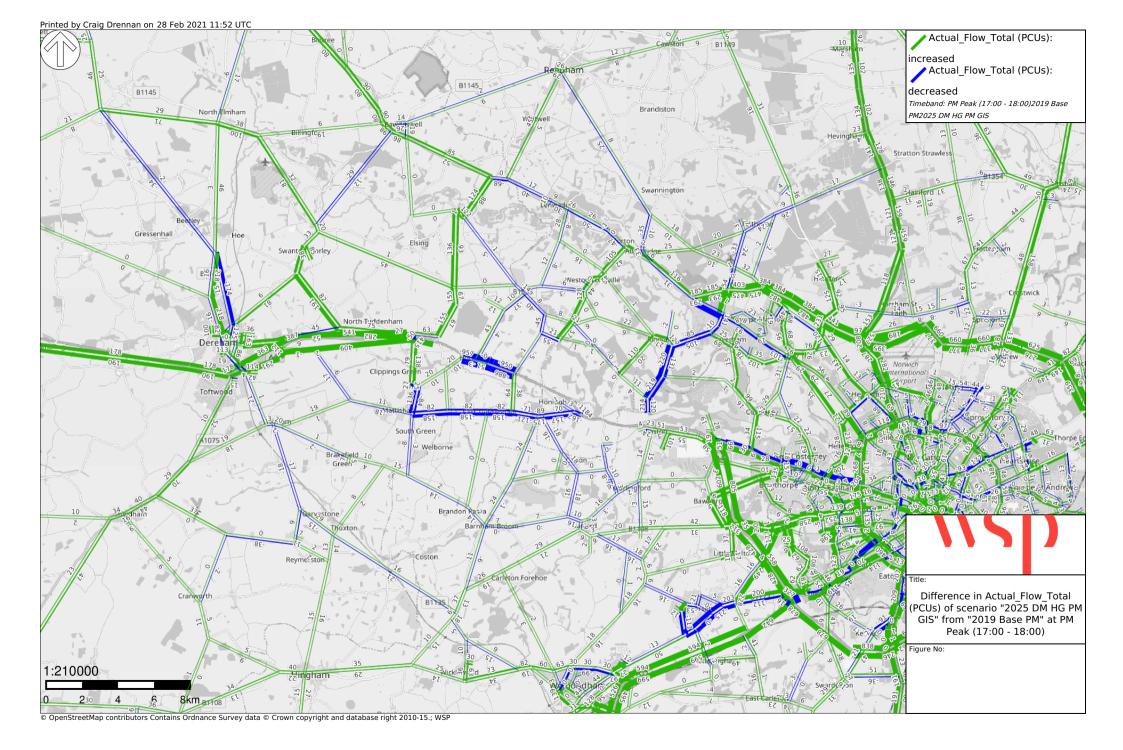


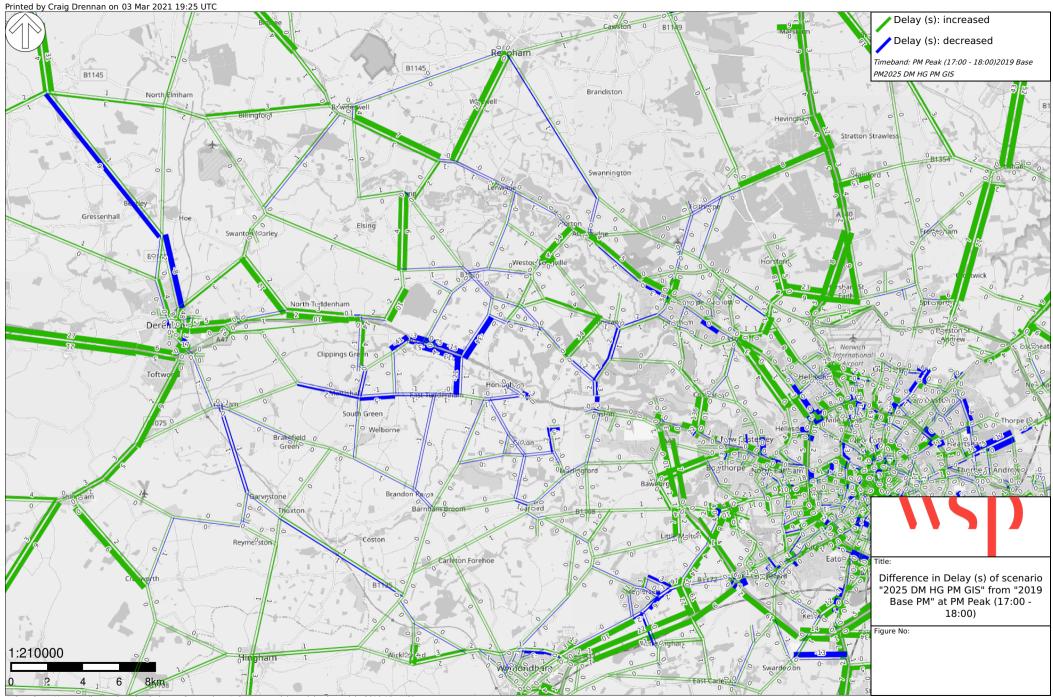










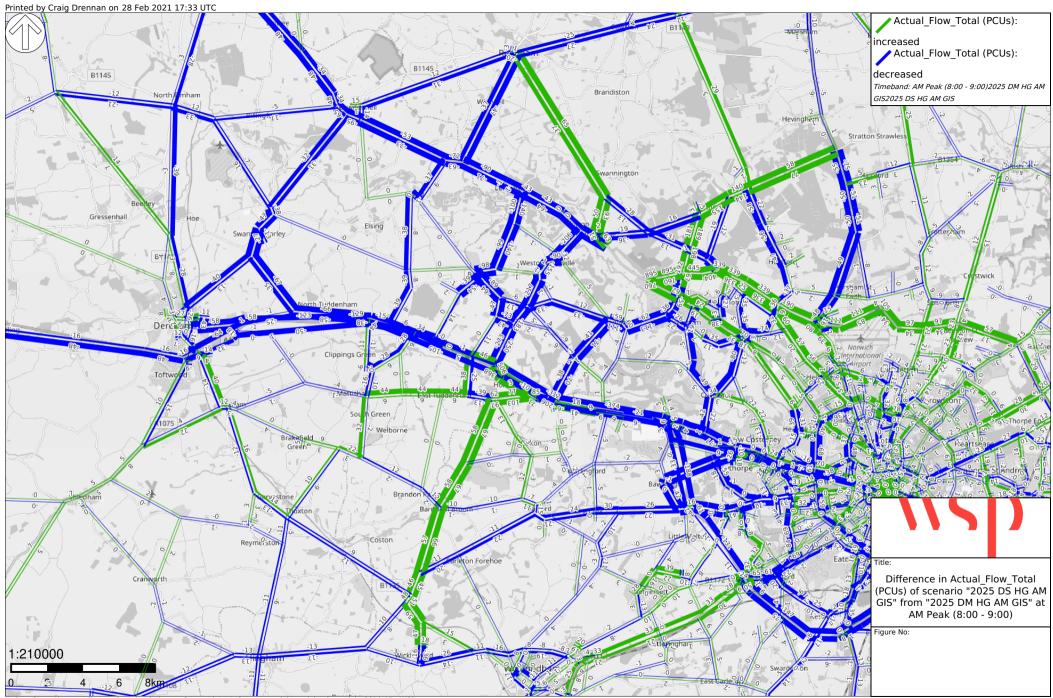


Appendix I

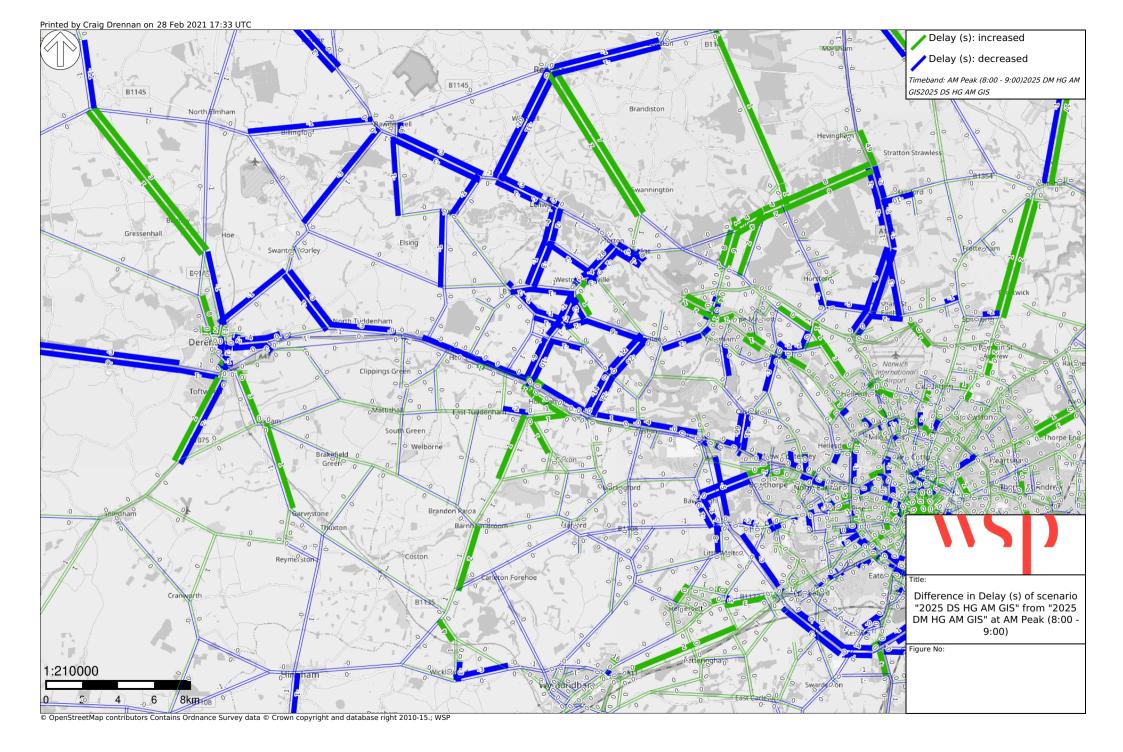
HIGH GROWTH: 2025 DS VERSUS 2025 DM (AM PEAK, INTER PEAK AND PM PEAK)

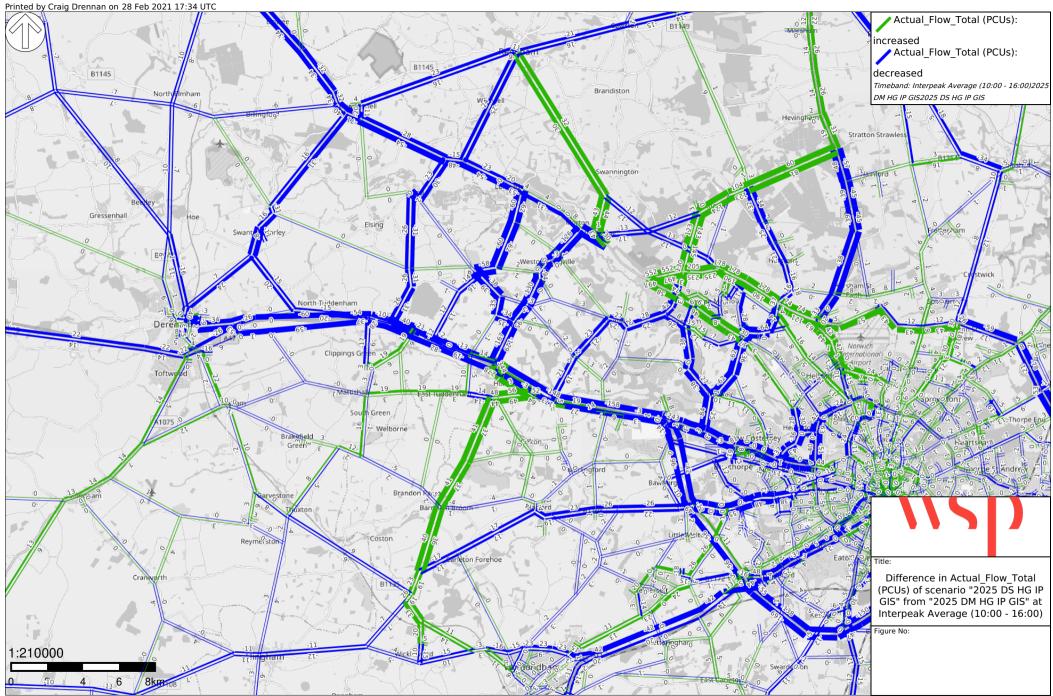




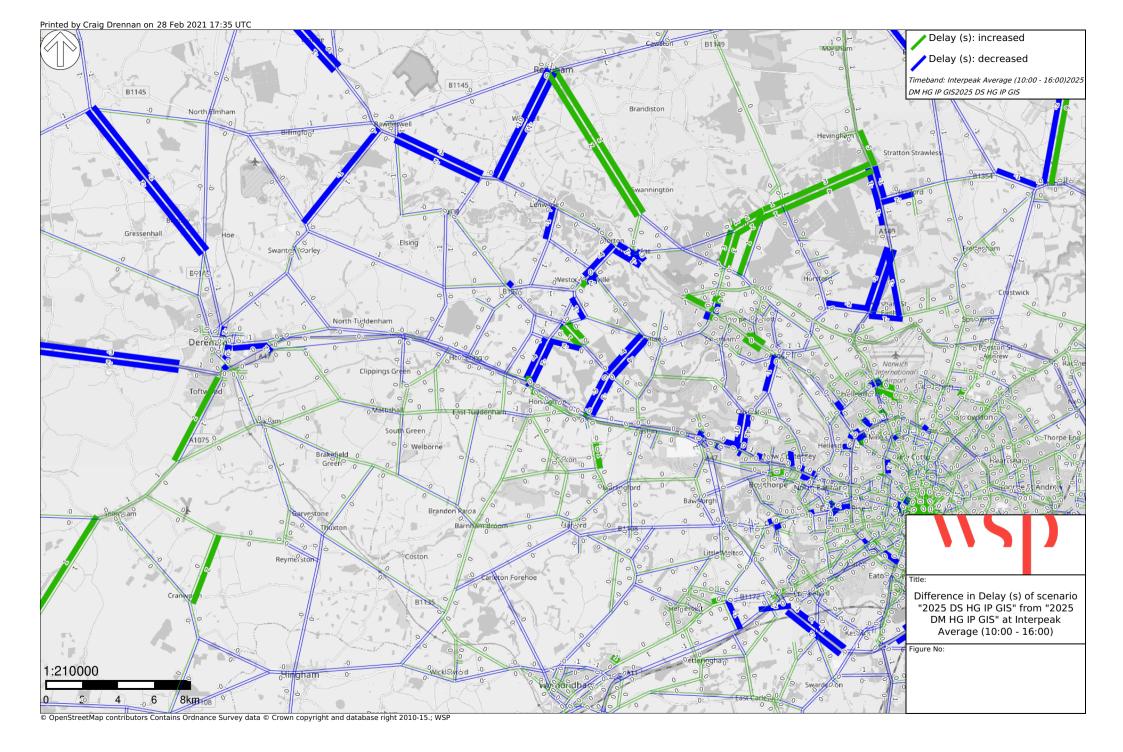


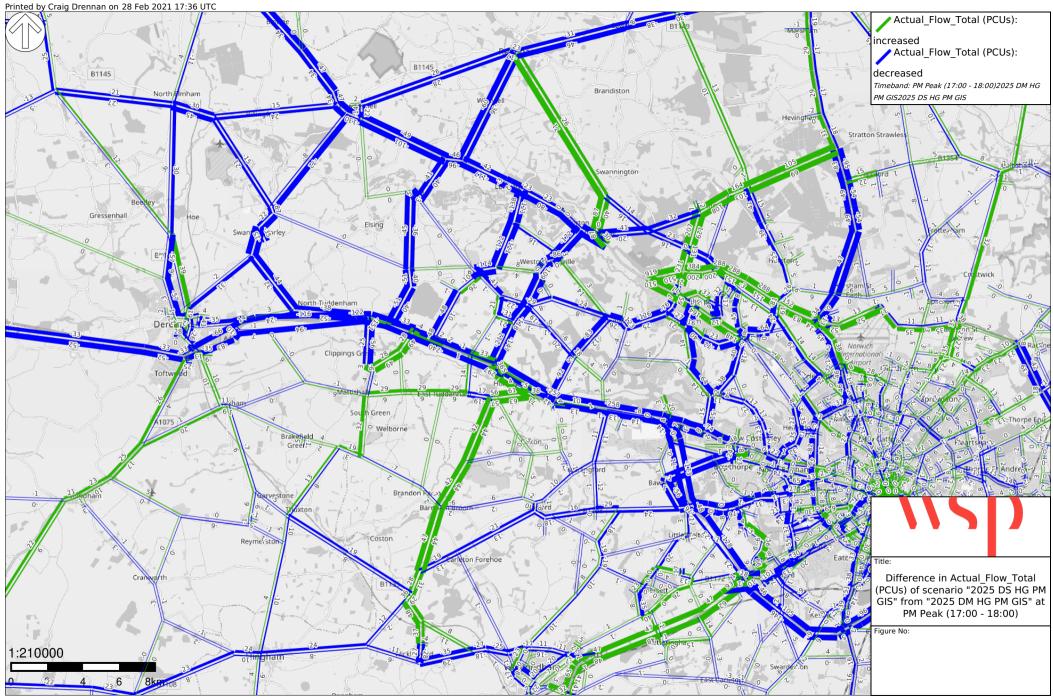
[©] OpenStreetMap contributors Contains Ordnance Survey data © Crown copyright and database right 2010-15.; WSP



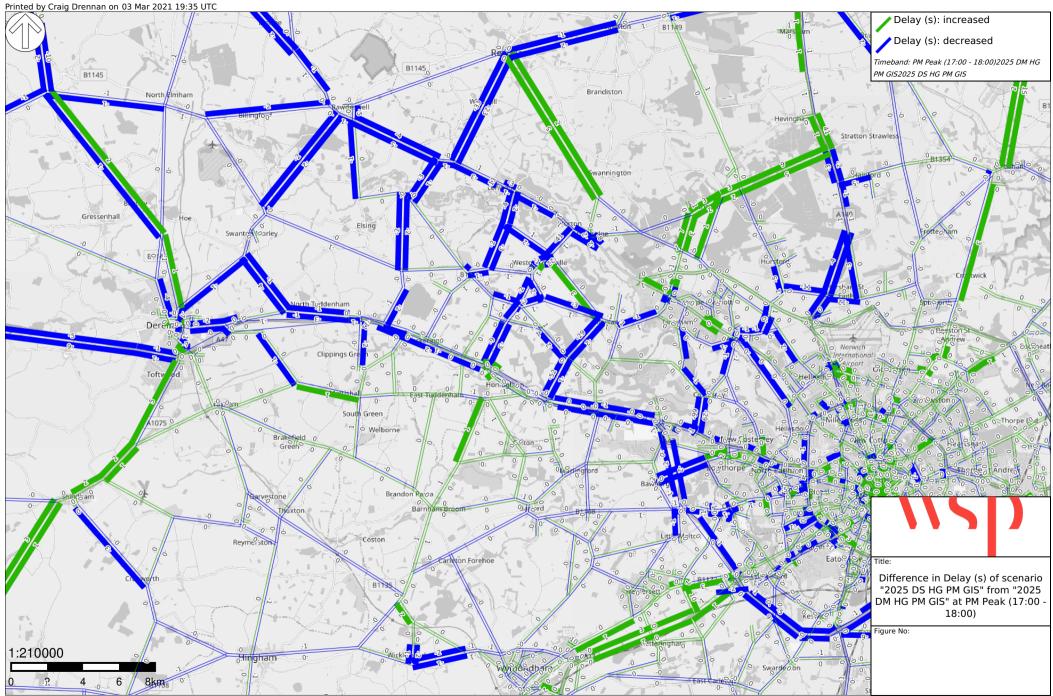


[©] OpenStreetMap contributors Contains Ordnance Survey data © Crown copyright and database right 2010-15.; WSP





[©] OpenStreetMap contributors Contains Ordnance Survey data © Crown copyright and database right 2010-15.; WSP

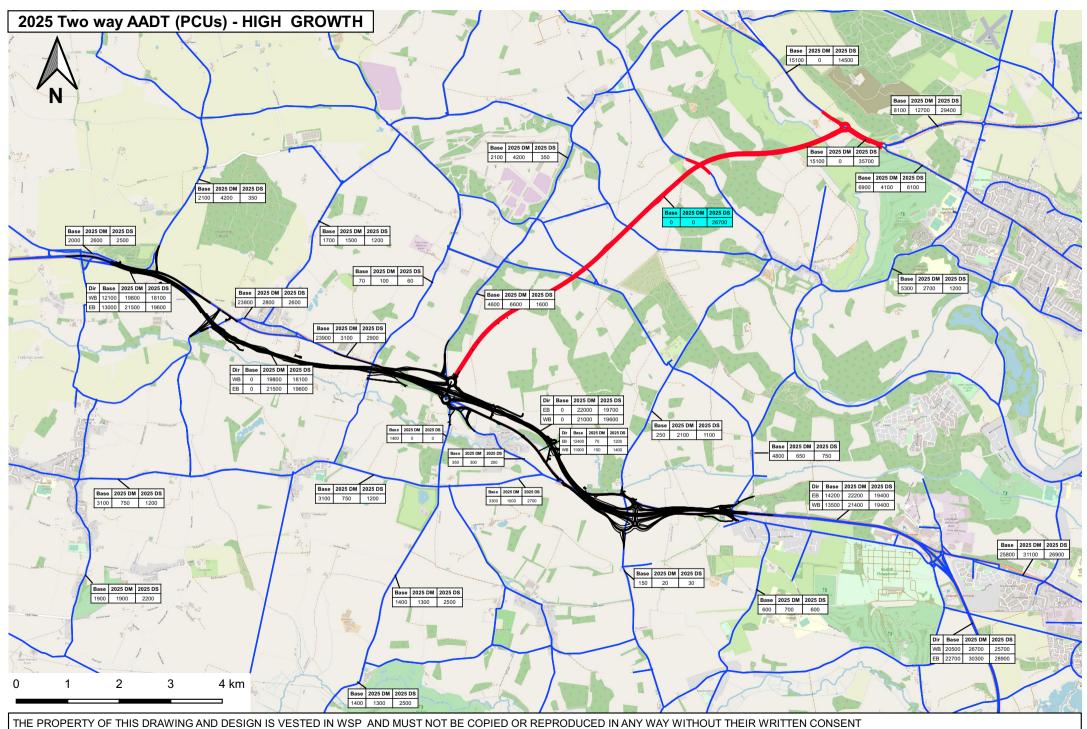


Appendix J

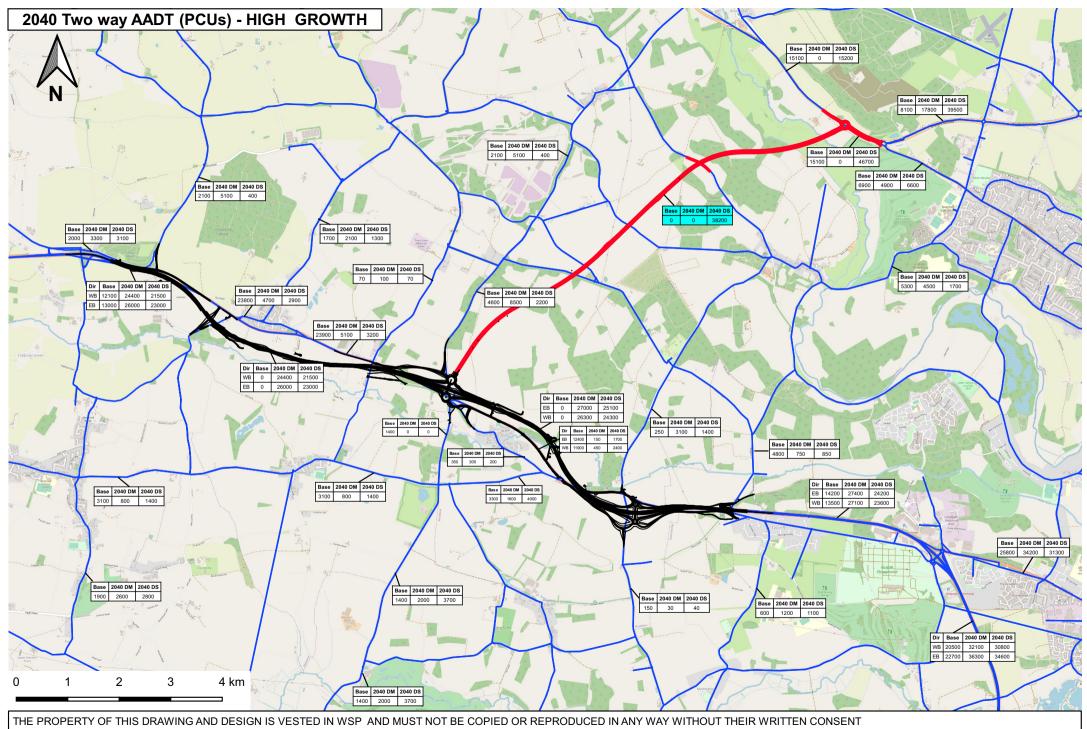
HIGH GROWTH: 2025 AND 2040 AADT FLOW PLOTS







CONTAINS ORDNANCE SURVEY DATA © CROWN COPYRIGHT AND DATABASE RIGHT 2020, ENVIRONMENT AGENCY INFORMATION © ENVIRONMENT AGENCY AND DATABASE RIGHT 2020



CONTAINS ORDNANCE SURVEY DATA © CROWN COPYRIGHT AND DATABASE RIGHT 2020, ENVIRONMENT AGENCY INFORMATION © ENVIRONMENT AGENCY AND DATABASE RIGHT 2020

Appendix K

TAG SENSITIVITY ASSESSMENT - GENERALISED COST





VOT	TA	AG July 2020 v	1.13.1			
	Time Period	Cars			Goods Vehicles	
Year		Commute	Business	Other	LGV	HGV
2019	AM	20.81	31.03	14.36	22.49	44.78
	IP	21.15	31.79	15.29	22.49	44.78
	PM	20.88	31.47	15.03	22.49	44.78
	OP	21.18	32.07	14.98	22.49	44.78
2025	AM	22.26	33.2	15.36	24.06	47.92
	IP	22.63	34.02	16.36	24.06	47.92
	PM	22.34	33.68	16.09	24.06	47.92
	OP	22.67	34.31	16.03	24.06	47.92
2040	AM	29.37	43.79	20.26	31.74	63.22
	IP	29.85	44.88	21.58	31.74	63.22
	PM	29.47	44.42	21.22	31.74	63.22
	OP	29.9	45.26	21.24	31.74	63.22

VOC

Year	Time Period	Cars			Goods Vehicles	
		Commute	Business	Other	LGV	HGV
2019	AM	5.92	12.07	5.92	13.78	35.21
	IP	5.92	12.07	5.92	13.78	35.21
	PM	5.92	12.07	5.92	13.78	35.21
	OP	5.92	12.07	5.92	13.78	35.21
2025	AM	5.40	11.48	5.4	13.48	36.22
	IP	5.40	11.48	5.4	13.48	36.22
	PM	5.40	11.48	5.4	13.48	36.22
	OP	5.40	11.48	5.4	13.48	36.22
2040	AM	4.8	9.98	4.8	13.59	38.49
	IP	4.8	9.98	4.8	13.59	38.49
	PM	4.8	9.98	4.8	13.59	38.49
	OP	4.8	9.98	4.8	13.59	38.49

TAG Sensitivity v1.14 July 2020

Year	Time Period	Cars			Goods Vehicles	
		Commute	Business	Other	LGV	HGV
2019	AM	20.81	31.03	14.36	22.49	44.79
	IP	21.15	31.80	15.29	22.49	44.79
	PM	20.88	31.48	15.03	22.49	44.79
	OP	21.19	32.07	14.98	22.49	44.79
2025	AM	21.45	31.98	14.80	23.18	46.17
	IP	21.80	32.77	15.76	23.18	46.17
	PM	21.52	32.44	15.50	23.18	46.17
	OP	21.84	33.06	15.44	23.18	46.17
2040	AM	26.56	39.61	18.32	28.70	57.17
	IP	26.99	40.58	19.52	28.70	57.17
	PM	26.65	40.18	19.19	28.70	57.17
	OP	27.04	40.94	19.12	28.70	57.17

TAG Sensitivity v1.14 July 2020

Year	Time Period	Cars			Goods Vehicles	
		Commute	Business	Other	LGV	HGV
2019	AM	6.21	12.32	6.21	13.64	35.05
	IP	6.21	12.32	6.21	13.64	35.05
	PM	6.21	12.32	6.21	13.64	35.05
	OP	6.21	12.32	6.21	13.64	35.05
2025	AM	5.67	11.71	5.67	13.37	35.01
	IP	5.67	11.71	5.67	13.37	35.01
	PM	5.67	11.71	5.67	13.37	35.01
	OP	5.67	11.71	5.67	13.37	35.01
2040	AM	4.50	9.74	4.50	12.46	32.81
	IP	4.50	9.74	4.50	12.46	32.81
	PM	4.50	9.74	4.50	12.46	32.81
	OP	4.50	9.74	4.50	12.46	32.81



Mountbatten House Basing View Basingstoke, Hampshire RG21 4HJ

wsp.com