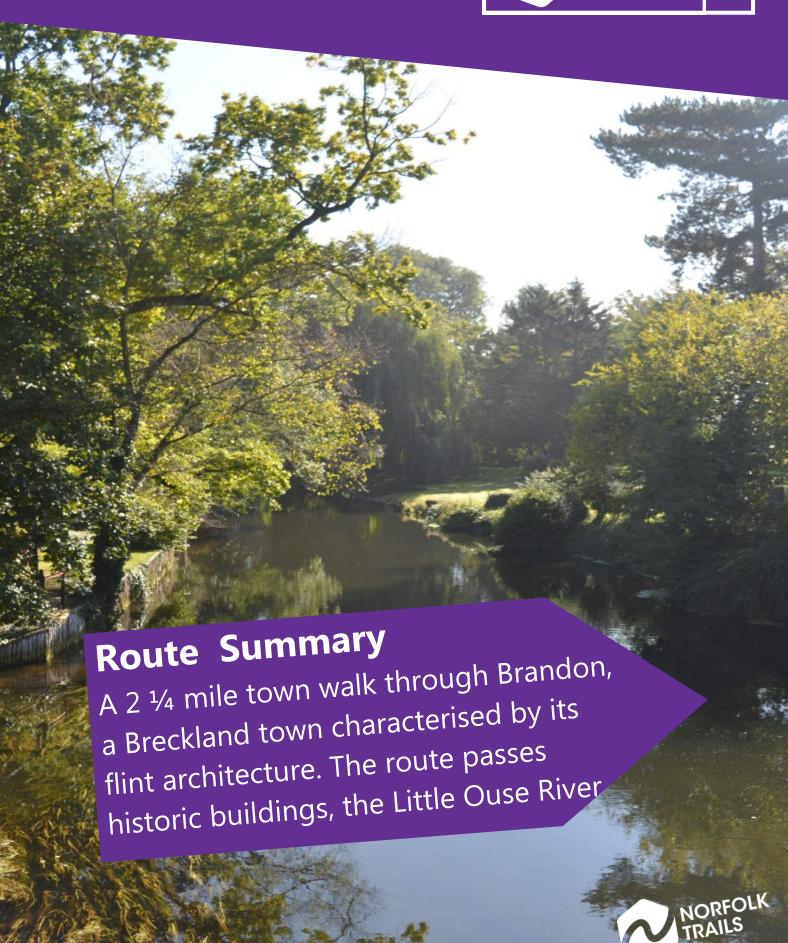
The Brecks Brandon Flint Walk





Points of Interest





Bridge over the Little Ouse River



Route Description

A town walk mostly along pavements and quiet back lanes. Gentle slopes from the River Ouse present sustained gradients less than 1:12. Surfaces are mostly good, consisting of level paving. There is a short unmade grass surface for 200m.

This walk has been audited to support people accessing the countryside and improve quality of life. The walk audit checked for potential accessibility difficulties along the route. Maps are provided on p6-9 showing point numbers which correspond to photos and descriptions of these areas so that you can decide if this walk is suitable for you.

The walks starts at Brandon station, then proceeds up Brandon High Street to the junction with London Road at the Flintknappers pub.

At the Church Institute, take the footway called Victoria Avenue past Brandon Leisure Centre before exiting the path onto Church Road. Continue along the pavement after crossing Church Road until you reach St Peter's Church where there is a bench with a view.

Return the way you came but where the road meets Victoria Avenue continue along London Road, Just after the British Legion take the cut though back across the avenue to join a footpath going north.

The short footpath takes you past The Orchard, a picnic spot with benches. The path then joins Coulson Lane at The Orchard. Continue along the pavement until you reach an alleyway which goes back to the High Street. Return to the Station along the High Street.



Start point: Brandon

Railway Station TL7843 8725



Distance: 2 1/4



Accessible facilities

Ask to use the toilets at the Brandon Centre on School Lane

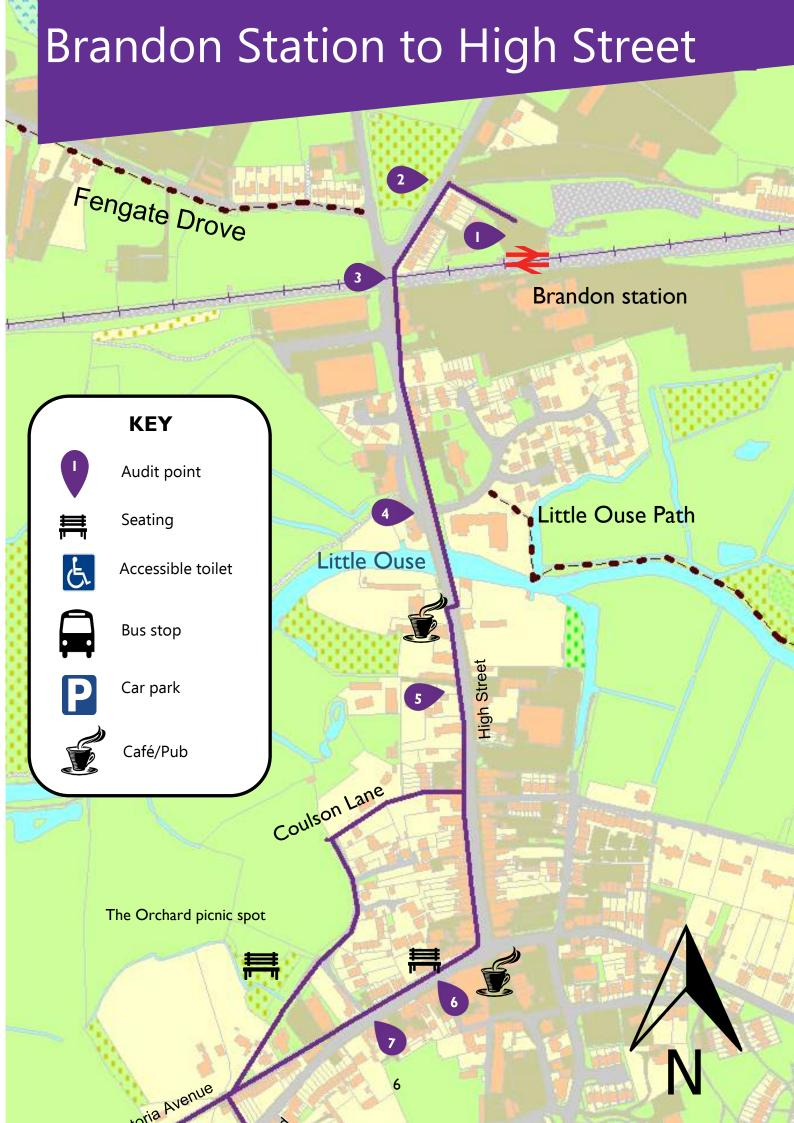


By car: Car parking on George Street



By bus: Coach service No 40. (from Thetford/ Kings Lynn) <u>travelineeastanglia.co.uk</u>







Accessibility Information

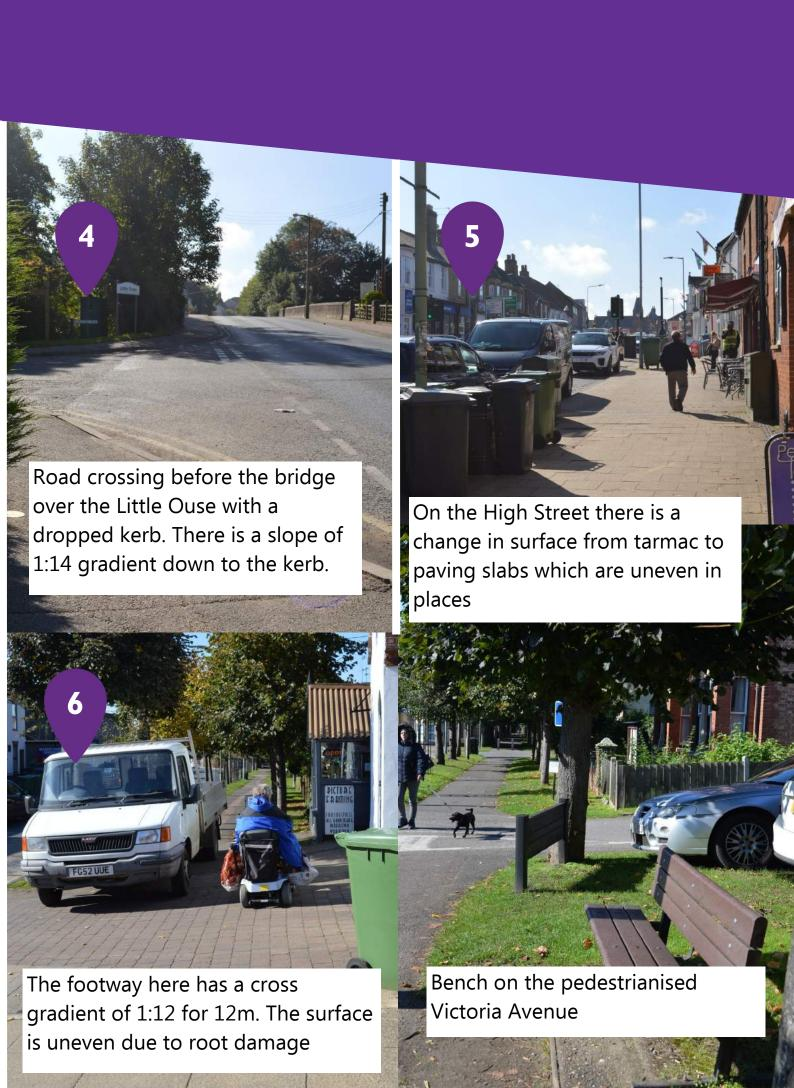






At the railway crossing, the footway is uneven where the tarmac has been patched up

The railway crossing is uneven with gaps of 70mm







a crossing over Church Lane with a dropped kerb on one side but not the other. This kerb is 40mm high



It is possible to loop around the church on the road for 200m, but as there is no footway it may be preferable to stay on the path that goes though the churchyard



information board about the walk





Uneven surface for 40m. Photo shows the Orchard picnic spot with a view over the Little Ouse valley





of 500mm with an uneven surface

for 40m



Lane there is a restriction of

800mm due to a chicane

Disclaimer

Please bear in mind that the information given for this route is based on findings on the day of the audit and may vary according to the time of year and the weather. This document gives information about the condition of trails in order to help people choose routes to explore but it is up to the individual to decide whether or not the route is suitable for their ability.

Why not explore other ways into the countryside from Brandon?

The Little Ouse Path goes all the way from Brandon to Thetford. In 2017, resurfacing work on the Little Ouse Path was started to improve accessibility between Santon Downham and Brandon. The Weeting Flint walk also starts at Brandon station and is the next booklet in this series.



