

Document Reference: 1.3

# The Norfolk County Council (Norwich Northern Distributor Road (A1067 to A47(T))) Order

# 1.3 Copies of Newspaper Notices

Planning Act 2008

Infrastructure Planning

The Infrastructure Planning (Applications: Prescribed Forms and Procedure) Regulations 2009

PINS Reference Number: TR010015

Document Reference: 1.3

Regulation Number: 5(2)(q)

Author: Norfolk County Council

Revision	Date	Description
A ////////////////////////////////////	Mith January 2014	Revision for Submission



# **Table of Contents**

# Part 1 - Section 47 – Statement of Community Consultation Publication Notices

Eastern Daily Press 21st June 2013 Paper copy

Eastern Daily Press 21st June 2013 Online copy

Eastern Daily Press 28<sup>th</sup> June 2013 Paper copy

Eastern Daily Press 28th June 2013 Online copy

Norwich Advertiser 21<sup>st</sup> June 2013 Paper copy

Norwich Advertiser 21st June 2013 Online copy

Norwich Advertiser 28<sup>th</sup> June 2013 Paper copy

Norwich Advertiser 28th June 2013 Online copy

### Part 2 - Section 48 - Section 48 Notices

Eastern Daily Press 12<sup>th</sup> July 2013 Paper copy

Eastern Daily Press 12<sup>th</sup> July 2013 Online copy

Eastern Daily Press 19<sup>th</sup> July 2013 Paper copy

Eastern Daily Press 19<sup>th</sup> July 2013 Online copy

Norwich Advertiser 12<sup>th</sup> July 2013 Paper copy

Norwich Advertiser 12<sup>th</sup> July 2013 Online copy

Norwich Advertiser 19<sup>th</sup> July 2013 Paper copy

Norwich Advertiser 19<sup>th</sup> July 2013 Online copy

The Times 12<sup>th</sup> July 2013 Paper copy

The Times 19<sup>th</sup> July 2013 Paper copy





London Gazette 12th July 2013

London Gazette 19<sup>th</sup> July 2013

# Part 3 - Preliminary Environmental Information Report Publication Notices

Eastern Daily Press 12<sup>th</sup> July 2013 Paper copy

Eastern Daily Press 12<sup>th</sup> July 2013 Online copy

Eastern Daily Press 19<sup>th</sup> July 2013 Paper copy

Eastern Daily Press 19<sup>th</sup> July 2013 Online copy

Norwich Advertiser 12<sup>th</sup> July 2013 Paper copy

Norwich Advertiser 12<sup>th</sup> July 2013 Online copy

Norwich Advertiser 19<sup>th</sup> July 2013 Paper copy

Norwich Advertiser 19<sup>th</sup> July 2013 Online copy

Document Reference: 1.3

# Part 1

**Section 47 Consultations – SOCC Publication Notices** 

24 June

5\* Named Hotel

7 Nights Half Board from

59

Holidays



20 July **4T Gold Hotel** 7 Nights Half Board

£579pp

That was to **搬ABTA** travelnorwich.com

**⊕**ABTA travelnorwich.com

**PUBLIC NOTICES AND TENDERS** 

Notice is hereby given that Norfolk County Council

of County Hall, Martineau Lane, Norwich NR1 2DH

proposes to apply to the Planning Inspectorate

under the Planning Act 2008 for a development

consent order to authorise the construction of

the Postwick Hub Junction (NDR).

be inspected.

the Norwich Northern Distributor Road, including

Norfolk County Council has a duty to consult the

local community under Section 47 of the Planning

Community Consultation (SOCC) for this purpose.

This notice outlines when and where the SOCC can

The proposed NDR comprises a 20km primarily dual

the A1067 Fakenham Road near Attlebridge to the

A47 at Postwick. It includes roundabout junctions

with the main radial routes running into and out of

Norwich on the north and east side of the city and

grade-separated junctions (i.e., involving a bridge

over the carriageway and slip roads) with the A140

Cromer Road and the A47 at Postwick. Facilities for

pedestrians, cyclists and horse riders are proposed.

including new bridleways adjacent to the NDR and

facilities within new bridges over the NDR. The NDR

will require the closure of a number of existing roads.

All these aspects will be explained in more detail in a

public consultation beginning on the 8 July 2013.

writing to Norwich Northern Distributor Road. Norfolk County Council, Martineau Lane,

e-mailing norwich.transport@norfolk.gov.uk

The SOCC may be viewed, free of charge from 24 June, at the locations detailed in this notice or on Norfolk County Council's website www.norfolk.gov.uk/tfn. Requests for a copy

of the SOCC should be made by:

Norwich, NR1 2DH

Mike Jackson

telephoning 0344 800 8020

carriageway road around north Norwich linking

Act 2008 and has produced a Statement of

Σ



Motor Insurance &

Finance

£50+ Discounts at The Insurance Centre, Open 9-5.30 Mon-Sat. (01603) 400755

Cars For Sale

Genuine • **Privately** Owned Motor Cars WANTED to Purchase LES

NORTON Long established 🛱 motor dealer 01603 759797 07768 086449 anytime

SUZUKI • KIA • DAIHATSU

A T at the end of an advert lenotes a trade ad.

Under £1,000

VW Polo 1.0 3/dr h/back, green, N.reg mot.Jan'14, taxed end July '13, recently serviced, ideal first car, good runner.£650.ono Tel. 01379 687795.

Collectors cars

1974 Mark 3 Cortina 1600, running order, in storage last 12 years, £1,195, 01953 851997 / 07765 253184

CLASSIC and Specialist cars wanted. A Genume Trade buyer, 07836 343500

Motorcycles & **Scooters** 

WANTED Old Motorcycles, Scooters and Mopeds Any Age or Condition

Tel 01493 302341 or 07914 186035

Quality Cars Wanted

Open 7 days/eyes

COLLECT A CAR

20-21000 + All Vehicles Wanted, WE WON'T BE BEATEN ON PRICE, Fully Licensed Company EACR 01603 722064 ON YOUR CAR, ANY MODEL **MILEAGE AND CONDITION** CONSIDERED, 2001-2013

£0-£1000 any vehicle, Full licence. Oak St Car Spares. Nch 625033 / 07887 747360 VHEN WE COME TO YOU WITH CASH!!

E0-£1000+ Cars, Classics and Vans Wanted, Best price paid, min £100. MOT or MOT failures, also accident damaged. 07780 821935 T

07876

288828

01603 722228 £0 - £300 all Failed / Scrap cars, full E.A licence, Prof / Prompt. 07746 309210. (T)

CARS WANTED

Cars Wanted

failures, non runners. Phone today, cash today. Peter 01603 280792 Mob 07828 311569. £0-£100+ all Cars/Scrap CoD cert. given, same day pickup. C Cuff, 01603 620694 £50 - £1000 any vehicles. TOP CASH PRICES PAID. Tel: 01603 426750 GDN

CARS/VANS, £120 Min

£0 - £500 on most cars. Cars, vans, 4x4's, MOT

OLD CAR/MOT FAILURES WANTED. Call The Authorised Treatment Facility we will destroy your vehicle to guaranteed environmental standards.

WAMITAB accreditation. 01508 482612/ 07860 626595

(01692) 500300 A better Towbar & Trailer service, hire, sales, competitive prices. Freewheel, North Walsham.

(01692) 500300 A better Towbar & Trailer service, hire, sales, competitive prices. Freewheel, North Walsham.



Trailers & Tow Bars



01603 722220

A ONE-STOP TRAILER SERVICE and REPAIR



**Q1362,687297** 

WANTED. 4 wheeled car transporter trailer, approx 2 ton tel 01986 782347





Library Details Mon THE STATE OF THE S Tue Wed Sat Sun ... Norwich Millennium Library - The Forum, 9am - 8pm 9am - 8pm 9am - 8pm 9am - 8pm '9am - 8pm 9am - 5pm Closed Millennium Plain, Norwich, NR2 1AW Norwich Plumstead Road Library - Plumstead Road, Closed 1pm - 7pm 10am - 1pm 1pm - 7pm 10am - 1pm 10am - 3:30pm Closed Norwich, NR1 4JS 2pm - 5pm 2pm - 5pm Norwich St Williams Way Library - Williams Loke, 10am - 1pm 2pm - 8pm Closed 10am - 1pm 10am - 1pm 10am - 1pm Closed St Williams Way, Norwich, NR7 OAJ 2pm - 5pm 2pm - 5pm 2pm - 5pm Blofield Library - The Reading Room, Blofield, 2pm - 5pm Closed 9am - 1pm Closed 9am - 1pm 9am - 1pm Closed NR13 4RQ 2pm - 5pm Brundall Library - 90 The Street, Brundall, 10am - 1pm 2pm - 7pm Closed 10am - 1pm 2pm - 5pm 10am - 1pm Closed NR13 5LH Costessey Library - Breckland Road, Costessey, 9am - 1pm 2pm - 7:30pm 9am - 1pm Closed 9am - 1pm 9am.- 1pm Closed Norwich, NR5 ORW 2pm - 5pm 2pm - 5pm 2pm - 5pm Earlham Library - Colman Road, Norwich, 1pm - 5pm 10am - 5pm 10am - 5pm 10am - 7pm 10am - 5pm 10am - 5pm Closed NR4 7HG Hellesdon Library - Woodview Road, Hellesdon, 10am - 1pm 10am -1pm Closed Norwich, NR6 55R 2pm - 5pm 2pm - 5pm 2pm - 8pm 2pm - 5pm Mile Cross Library - Aylsham Road, Norwich, Closed 2pm - 7:30pm 10am - 5:30pm 10am - 5:30pm 10am - 5:30pm 10am - 1pm Closed NR3 2RJ Sprowston Library - Recreation Ground Road, Closed 9am - 1pm 9am - 1pm 9am - 1pm 9am - 1pm 10am - 4pm Closed Sprowston, Norwich, NR7 8EW 2pm - 8pm 2pm - 5pm 2pm - 5pm 2pm - 5pm Taverham Library - Sandy Lane, Taverham, Norwich, 9am - 1pm 9am - 1pm 2pm - 5pm 2pm - 8pm 9am - 1pm 9am - 1pm Closed 2pm - 5pm 2pm - 5pm West Earlham Library - 17/18 Earlham West Centre, Closed 9am - 1pm Closed 9am - 1pm Closed 9am - 1pm Closed Norwich, NR5 8AD 2pm - 6pm 2pm - 6pm

Local Authority Offices	Mon	Tue	Wed	Thu	Fri	Sat	Sun
Norfolk County Council - County Hali, Martineau Lane, Norwich, NR1 2DH	8:45am - 5:30pm	8:45am - 5:30pm	8:45am - 5:30pm	8:45am - 5:30pm	8:45am - 5pm	Closed	Closed
<b>Broadland District Council</b> - Thorpe Lodge, 1 Yarmouth Road, Norwich, NR7 ODU	8:30am - 5pm	Closed	Closed				
<b>Broads Authority</b> - Yare House, 62-64 Thorpe Road, Norwich, NR1 1RY	9am - 5pm	Closed	Closed				
<b>Norwich City Council</b> - City Hall, St Peters Street, Norwich, NR2 1NH	8:45am - 5pm	8:45am - 5pm	1pm - 5pm	8:45am - 5pm	8:45am - 5pm	Closed	Closed
South Norfolk District Council - South Norfolk House, Swan Lane, Long Stratton, NR15 2XE	8:45am - 5pm	8:45am - 5pm	8:45am - 5pm	8:45am - 5pm	8:45am - 4:15pm	Closed	Closed

All venues above will be closed on Monday 26 August 2013

Director of Environment, Transport & Development 21 June 2013

Your trusted local business directory

www.localsearch24.co.uk

EASTERN DAILY PRESS FRIDAY, JUNE 21, 2013 59

**Holidays** 





travelnorwich.com

# **PUBLIC NOTICES AND TENDERS**



Motor Insurance & **Finance** 

£50+ Discounts at The Insurance Centre, Open 9-5.30 Mon-Sat. (01603) 400755

Cars For Sale

Genuine Privately Owned **Motor Cars** WANTED to Purchase LES

**NORTON** Long established motor dealer 07768 086449 anytime

A T at the end of an advert denotes a trade ad.

Under £1,000

VW Polo 1.0 3/dr h/back, green, N.reg mot.Jan'14, taxed end July '13, recently serviced, ideal first car, good runner.£650.ono Tel. 01379 687795.

Collectors cars

CLASSIC and Specialist cars wanted. A Genuine Trade buyer. 07836 343500

Motorcycles & **S**cooters

WANTED **Old Motorcycles.** Scooters and **Mopeds** 

Any Age or Condition Tel 01493 302341 or 07914 186035 **Quality Cars** Wanted

A BETTER CASH DEAL ON YOUR CAR, ANY MODEL MILEAGE AND CONDITION CONSIDERED, 2001-2013

WHY SELL ONLINE WHEN WE COME TO YOU WITH CASH!!

COLLECT A CAR

01603 722228

Cars Wanted

£0-£100+ all Cars/Scrap CoD cert. given, same day pickup. C Cuff, 01603 620694

£0-£1000 + All Vehicles Wanted, WE WON'T BE BEATEN ON PRICE, Fully Licensed Company EACR 01603 722064

£0-£1000 any vehicle, Full licence. Oak St Car Spares. Nch 625033 / 07887 747360

£0-£1000+ Cars, Classics and Vans Wanted, Best price paid, min £100. MOT or MOT failures, also accident ed. 07780 821935 T

£0 - £300 all Failed / Scrap cars, full E.A licence, Prof Prompt. 07746 309210. (T)

£0 - £500 on most cars. Cars, vans, 4x4's, MOT failures, non runners. Phone today, cash today. Peter 01603 280792 Mob 07828 311569.

£50 - £1000 any vehicles. TOP CASH PRICES PAID. Tel: 01603 426750 GDN

CARS/VANS, £120 Min paid for runners, and up to £2,000. Tel/Text 07803 903209 www.yourcarwanted.co.uk

OLD CAR/MOT FAILURES WANTED.

Call The Authorised Treatment Facility we will destroy your vehicle to guaranteed environmental standards.

A fully licensed dealer in South Norfolk, certificates of destruction will be issued.

WAMITAB accreditation.

01508 482612/ 07860 626595

(01692) 500300 A better owbar & Trailer service, hire, sales, competitive prices. Freewheel, North Walsham.

(01692) 500300 A better Towbar & Trailer service, hire, sales, competitive prices. Freewheel, North Walsham.



1/2 Hour an

We come to your door

From £700 - £25,000

Email: carswantedtoday@icloud.com

A ONE-STOP TRAILER SERVICE and REPAIR

Trailers & Tow Bars

BROADLAND TOWBAR

New to Norfolk -

Nugent Trailers

750kg - 3.5 tonne

01603 722220



+ IFOR WILLIAMS SPARES MID NORFOLK CANOPIES + TRAILERS LTD

01362 687297

WANTED. 4 wheeled car transporter trailer, approx 2 ton tel 01986 782347

Section 47(6)(a) Planning Act 2008

The Norwich Northern Distributor Road Development Consent Order Notice Publicising the Statement of Community Consultation

Notice is hereby given that Norfolk County Council of County Hall, Martineau Lane, Norwich NR1 2DH proposes to apply to the Planning Inspectorate under the Planning Act 2008 for a development consent order to authorise the construction of the Norwich Northern Distributor Road, including the Postwick Hub Junction (NDR)

Norfolk County Council has a duty to consult the local community under Section 47 of the Planning Act 2008 and has produced a Statement of Community Consultation (SOCC) for this purpose This notice outlines when and where the SOCC can be inspected.

The proposed NDR comprises a 20km primarily dual carriageway road around north Norwich linking the A1067 Fakenham Road near Attlebridge to the A47 at Postwick. It includes roundabout junctions with the main radial routes running into and out of Norwich on the north and east side of the city and grade-separated junctions (i.e. involving a bridge over the carriageway and slip roads) with the A140 Cromer Road and the A47 at Postwick. Facilities for pedestrians, cyclists and horse riders are proposed, including new bridleways adjacent to the NDR and facilities within new bridges over the NDR. The NDR will require the closure of a number of existing roads. All these aspects will be explained in more detail in a public consultation beginning on the 8 July 2013.

The SOCC may be viewed, free of charge from 24 June, at the locations detailed in this notice or on Norfolk County Council's website www.norfolk.gov.uk/tfn. Requests for a copy of the SOCC should be made by:

- writing to Norwich Northern Distributor Road. Norfolk County Council, Martineau Lane, Norwich, NR1 2DH
- · e-mailing norwich.transport@norfolk.gov.uk
- telephoning 0344 800 8020

Mike Jackson Director of Environment, Transport & Development

Transport for Norwich Norfolk County Council at your service

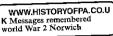
Library Details	Mon	Tue	Wed	Thu	Fri	Sat	Sun
Norwich Millennium Library - The Forum, Millennium Plain, Norwich, NR2 1AW	9am - 8pm	9am - 5pm	Closed				
Norwich Plumstead Road Library - Plumstead Road, Norwich, NR1 4JS	Closed	1pm - 7pm	10am - 1pm 2pm - 5pm	1pm - 7pm	10am - 1pm 2pm - 5pm	10am - 3:30pm	Closed
Norwich St Williams Way Library - Williams Loke, St Williams Way, Norwich, NR7 0AJ	10am - 1pm 2pm - 5pm	2pm - 8pm	Closed	10am - 1pm 2pm - 5pm	10am - 1pm 2pm - 5pm	10am - 1pm	Closed
<b>Blofield Library</b> - The Reading Room, Blofield, NR13 4RQ	2pm - 5pm	Closed	9am - 1pm 2pm - 5pm	Closed	9am - 1pm	9am - 1pm	Closed
<b>Brundall Library</b> - 90 The Street, Brundall, NR13 5LH	10am - 1pm	2pm - 7pm	Closed	10am - 1pm	2pm - 5pm	10am - 1pm	Closed
Costessey Library - Breckland Road, Costessey, Norwich, NR5 ORW	9am - 1pm 2pm - 5pm	2pm - 7:30pm	9am - 1pm 2pm - 5pm	Closed	9am - 1pm 2pm - 5pm	9am - 1pm	Closed
<b>Earlham Library</b> - Colman Road, Norwich, NR4 7HG	1pm - 5pm	10am - 5pm	10am - 5pm	10am - 7pm	10am - 5pm	10am - 5pm	Closed
<b>Hellesdon Library</b> - Woodview Road, He <b>ll</b> esdon, Norwich, NR6 5SR	10am - 1pm	10am - 1pm 2pm - 5pm	10am - 1pm 2pm - 5pm	10am - 1pm 2pm - 8pm	10am - 1pm 2pm - 5pm	10am -1pm	Closed
Mile Cross Library - Aylsham Road, Norwich, NR3 2RJ	Closed	2pm - 7:30pm	10am - 5:30pm	10am - 5:30pm	10am - 5:30pm	10am - 1pm	Closed
Sprowston Library - Recreation Ground Road, Sprowston, Norwich, NR7 8EW	Closed	9am - 1pm 2pm - 8pm	9am - 1pm 2pm - 5pm	9am - 1pm 2pm - 5pm	9am - 1pm 2pm - 5pm	10am - 4pm	Closed
<b>Taverham Library</b> - Sandy Lane, Taverham, Norwich, NR8 6JR	9am - 1pm 2pm - 5pm	9am - 1pm	2pm - 5pm	2pm - 8pm	9am - 1pm 2pm - 5pm	9am - 1pm	Closed
West Earlham Library - 17/18 Earlham West Centre, Norwich, NR5 8AD	Closed	9am - 1pm 2pm - 6pm	Closed	9am - 1pm 2pm - 6pm	Closed	9am - 1pm	Closed

Norwich, NR5 8AD 2pm - 6pm Local Authority Offices Mon Tue Wed Thu Fri Sat Sun Norfolk County Council - County Hall, 8:45am - 5:30pm 8:45am - 5:30pm 8:45am - 5:30pm 8:45am - 5:30pm 8:45am - 5pm Closed Closed Martineau Lane, Norwich, NR1 2DH Broadland District Council - Thorpe Lodge, 8:30am - 5pm Closed Closed 1 Yarmouth Road, Norwich, NR7 ODU Broads Authority - Yare House, 62-64 Thorpe Road, 9am - 5pm Closed Closed Norwich, NR1 1RY Norwich City Council - City Hall, St Peters Street, 8:45am - 5pm 8:45am - 5pm 1pm - 5pm 8:45am - 5pm 8:45am - 5pm Norwich, NR2 1NH South Norfolk District Council - South Norfolk 8:45am - 5pm 8:45am - 5pm 8:45am - 5pm 8:45am - 5pm 8:45am - 4:15pm Closed Closed House, Swan Lane, Long Stratton, NR15 2XE All venues above will be closed on Monday 26 August 2013



A T at the end of an advert enotes a Trade advert.

WWW.HISTORYOFPA co.uk Messengers remembered vorld War 2 Norwich .cd



### Stop Press

ARNOLDSKEYS Latest!
Old Catton £270,000 Four
bedroom stunning modern
detached home finished to a
high quality throughout, a
pleasant blend of
contemporary fittings with
neutral and bright decor.
There is a garage, car port
and ample parking, plus a
sunny garden to the rear.
EPC Rating D.
ARNOLDSKEYS – 01603
216808



ARNOLDSKEYS Latest! Horsford £325,000 Substantial detached home offers flexible offers flexible accommodation presented in a neutral decor throughout with contemporary bathrooms and white kitchen, extensive gardens, ample parking and garage. EPC Raing. ARNOL DSKEYS—01603 216808

SHERINGHAM NEW ON £199,950 With distant views of the sea this detached bungalow enjoys a relaxed bungalow enjoys a remand setting close to woodland at Pretty Corner, Two bedrooms Pretty Corner, Two bedrooms with and two reception rooms will gas central heating and sealed unit glazing. EPC Rating D. ARNOLDS KEYS, SHERINGHAM, 01263 822373

ARNOLDSKEYS Latest!
City Centre £200,000 Two
bedroom first floor flat, very
close to the river as well as
the comprehensive amenities
and facilities this
cosmopolitan city offers. This and facilities this cosmopolitan city offers. This leasehold thownhouse style home is presented in a neutral decor throughout with high ceilings giving a light and airy feel and enjoys direct access into the communal private gardens. A contemporary low maintenance home, with a garage. EPC Rating D. ARNOLDSKEYS - 01603 216808

> FIND ANYTHIN WITH SMALL ADS

Devalor, reprédons ent Gréef

WEYBOURNE NEW ON Guide Price £235,000 Extended to provide a modern Four bedroom bungalow with large open plan Kitchen Diner pian Kitchen Diner overlooking garden with stream, EPC Rating D ARNOLDS KEYS, SHERINGHAM, 01263

WYMONDHAM £390,000
Particularly well presented 5
bedroom family home
conveniently situated within
easy access to town centre,
providing flexible living
accommodation with 4 rec
rooms inc 16' family room
with bi fold doors leading out
to the rear garden. Energy
Rating D(52). FW4312
WARNERS TEAM
AGENTS 01953 604431

# PUBLIC NOTICES AND TENDERS

JOAN MARY BINGHAM (Deceased)

Pursuani to the Trustee Act 1925 any persons having a claim against or an interest in the Estate of the aforementioned deceased, late of 30 aforementioned deceased, late of 30 Merchant Way Norwich NR6 SH5, who died on 31/10/2012, are required to send particulars thereof in writing to the undersigned Solicitors on or before 06/09/2013, after which date the Estate will be distributed having the state will be distributed having regard only to claims and interests of which they have had notice.

HOWES PERCIVAL LLP

The Guildyard 51 Colegate Norwich NR3 1DD

LICENSING ACT 2003 NOTICE OF APPLICATION TO VARY A PREMISES LICENCE UNDER SECTION 34

Notice is hereby given that on the 25th June 2013 Enterprise Inns Pic applied to Broadland District Council for a variation of the Premises Licence in respect of premises Kings Head, 39 Yarmouth Road, Blofield, Norwich NR13 4LE. The proposed variation is; 1. To alter the premises in accordance with the plan deposited with the licensing authority. 2. To delete embedded and obsolete conditions, Any representations by an authority. 2. To defete embedded and disorded contidents. Any representations by an interested party or responsible authority regarding the above-mentioned application must be received in writing by: The Licensing Team, Broadland District Council, Thorpe Lodge, 1 Yarmouth Road, Thorpe St Andrew, Norwich NR7 ODU no later that 23rd July 2013 stating the grounds for representations. The register of Broadland District Council and the record of the application may be inspected during the Council's normal opening hours at the Council offices. It is an offence knowingly or recklessly to make false statement in connection with an application. The maximum fine for which a person is liable on summary conviction for the offence is £5,000.

Kyrada **Planning** Act 2000

owich Horthern Distributed trodusing the Statomer

Notice is hereby given that Norfolk County Council of County Hall, Martineau Lane, Norwich NR1 2DH proposes to apply to the Planning Inspectorate under the Planning Act 2008 for a development consent order to authorise the construction of the Norwich Northern Distributor Road, including the Postwick Hub Junction (NDR).

Norfolk County Council has a duty to consult the local community under Section 47 of the Planning Act 2008 and has produced a Statement of Community Consultation (SOCC) for this purpose. This notice outlines when and where the SOCC can be inspected.

The proposed NDR comprises a 20km primarily dual carriageway road around north Norwich linking the A1067 Fakenham Road near Attlebridge to the A47 at Postwick. It includes roundabout junctions with the main radial routes running into and out of Norwich on the north and east side of the city and grade-separated junctions (i.e. involving a bridge over the carriageway and slip roads) with the A140 Cromer Road and the A47 at Postwick. Facilities for pedestrians, cyclists and horse riders are proposed, including new bridleways adjacent to the NDR and facilities within new bridges over the NDR. The NDR will require the closure of a number of existing roads. All these aspects will be explained in more detail in a public consultation beginning on the 8 July 2013.

The SOCC may be viewed, free of charge from 24 June, at the locations detailed in this notice or on Norfolk County Council's website www.norfolk.gov.uk/tfn. Requests for a copy of the SOCC should be made by:

- writing to Norwich Northern Distributor Road, Norfolk County Council, Martineau Lane, Norwich, NR1 2DH
- e-mailing norwich.transport@norfolk.gov.uk
- telephoning 0344 800 8020

Mike Jackson

Director of Environment, Transport & Development 28 June 2013

Transport for Norwich County Council at your service

777000000000000000000000000000000000000		Tue	Wedy C	e Maria	Fil	Sat	<b>Suit</b>
brary Details	Mon		9am - 8pm	9am - 8pm	9am - 8pm	9am - 5pm	Closed
orwich Millennium Library - The Forum, Illennium Plain, Norwich, NR2 1AW.	9am - 8pm	9am - 8pm			- 10am - 1pm	10am - 3:30pm	Closed
Iorwich Plumstead Road Library - Plumstead Road, l Jorwich, NR1 4JS	Closed	1pm - 7pm	10am - 1pm 2pm - 5pm	1pm - 7pm	2pm - 5pm		Closed
Jorwich St Williams Way Library - Williams Loke,	10am - 1pm 2pm - 5pm	2pm - 8pm	Closed	10am - 1pm 2pm - 5pm	10am - 1pm 2pm - 5pm	10am - 1pm	
st Williams Way, Norwich, NR7 0AJ Blofield Library - The Reading Room, Blofield,	2pm - 5pm	Closed	9am - 1pm 2pm - 5pm	Closed	9am - 1pm	9am - 1pm	Closed
NR13 4RQ Brundall Library - 90 The Street, Brundall,	10am - 1pm	2pm - 7pm	Closed	10am - 1pm	2pm - 5pm	10am - 1pm	Closed
NR13 5LH	9am - 1pm	2pm - 7:30pm	9am - 1pm	Closed	9am - 1pm 2pm - 5pm	9am - 1pm	Closed
Costessey Library - Breckland Road, Costessey, Norwich, NR5 ORW	2pm - 5pm	10am - 5pm	2pm - 5pm 10am - 5pm	 10am - 7pm	10am - 5pm	10am - 5pm	Closed
<b>Earlham Library</b> - Colman Road, Norwich, NR4 7HG	1pm - 5pm				10am - 1pm	10am -1pm	Closed
Hellesdon Library - Woodview Road, Hellesdon,	10am - 10m	10am - 1pm 2pm - 5pm	10am - 1pm 2pm - 5pm	10am - 1pm 2pm - 8pm	2pm - 5pm		Classed
Mile Cross Library - Aylsham Road, Norwich,	Closed	2pm - 7:30pm	10am - 5:30pm	10am - 5:30pm	10am - 5:30pm	10am - 1pm	Closed
NR3 2RJ  Sprowston Library - Recreation Ground Road,	Closed	9am - 1pm	9am - 1pm 2pm - 5pm	9am - 1pm 2pm - 5pm	9am - 1pm 2pm - 5pm	10am - 4pm	Closed
Sprowston, Norwich, NR7 8EW	9am - 1pm	2pm - 8pm 9am - 1pm	2pm - 5pm	2pm - 8pm	9am - 1pm	9am - 1pm	Closed
<b>Taverham Library</b> - Sandy Lane, Taverham, Norwich, NR8 6JR	2pm - 5pm		Closed	9am - 1pm	2pm - 5pm Closed	9am - 1pm	Closed
<b>West Earlham Library</b> - 17/18 Earlham West Centre, Norwich, NR5 8AD	Closed	9am - 1pm 2pm - 6pm	0,0364	2pm - 6pm			

The same of the sa		20070427005076	No. 21 PRINCIPAL STATE	Section 2		A Sales	
Local Authority Offices	Markey	THE THE	C 45-m F-Z00m	9.45am - 5.30nm	. 8.45am - 5pm	Closed	Closed
Norfolk County Council - County Hall,	8:45am - 5:30pm	8:45am - 5:30pm	8:45am - 5:50pm    -	- 6:45a(); - 5:50(); (	, c, sain spin		
Martineau Lane, Norwich, NR1 2DH	<b> </b>		8:30am - 5pm	8:30am - 5pm	8:30am - 5pm	Closed	Closed
Broadland District Council - Thorpe Lodge,	8:30am - 5pm	8:30am - 5pm	8:50am - 5pm	O.Soant Spin			
1 Yarmouth Road, Norwich, NR7 0DU	ļ		9am - 5pm	9am - 5pm	9am - 5pm	Closed	Closed
Broads Authority - Yare House, 62-64 Thorpe Road,	9am - 5pm	9am - 5pm	gant - Spitt	Sam Spin	32	·	
Norwich, NR1 1RY			4pm Frm	8:45am - 5pm	8:45am - 5pm	Closed	Closed
Norwich City Council - City Hall, St Peters Street,	8:45am - 5pm	8:45am - 5pm	1pm - 5pm	6.43aiii - 3piii	0.100		
Norwich, NR2 1NH			0.45cm Enm	8:45am - 5pm	8:45am - 4:15pm	Closed	Closed
South Norfolk District Council - South Norfolk House, Swan Lane, Long Stratton, NR15 2XE	8:45am - 5pm	8:45am - 5pm	8:45am - 5pm	0;43am - 5pm	U. Tourit		<u> </u>

All venues above will be closed on Monday 26 August 2013



# The east of England's boating magazine

- Forty years on Sandhopper is still as popular as ever
- Broads tolls row MPs probe as member quits
- Don't miss the special section inside Classic Afloat

Get the latest issue at www.buyamag.co.uk/angliaafloat facebook.com/angliaafloat buyacoag.co.uk

www.angliaafloat.co.uk

Your trusted local business directory

EASTERN DAILY PRESS FRIDAY, JUNE 28, 2013 61



A T at the end of an advert enotes a Trade advert.

A T at the end of an advert denotes a Trade advert.

WWW.HISTORYOFPA co.uk Messengers remembered world War 2 Norwich .cd

WWW.HISTORYOFPA.CO.U K Messages remembered K Messages remember world War 2 Norwich

### **Stop Press**

ARNOLDSKEYS Latest! Old Catton £270,000 Four bedroom stunning modern detached home finished to a high quality throughout, a pleasant blend of contemporary fittings with neutral and bright decor. There is a garage, car port and ample parking, plus a sunny garden to the rear. EPC Rating D. ARNOLDSKEYS – 01603 216808

SHERINGHAM NEW ON £199,950 With distant views of the sea this detached bungalow enjoys a relaxed setting close to woodland at Pretty Corner. Two bedrooms and two reception rooms with full gas central heating and sealed unit glazing. EPC Rating D. ARNOLDS KEYS, SHERINGHAM, 01263 822373 136,200 readers will see this.

ARNOLDSKEYS Latest!
City Centre £200,000 Two
bedroom first floor flat, very
close to the river as well as
the comprehensive amenities
and facilities this ARNOLDSKEYS Latest! Horsford £325,000 Substantial detached home offers flexible accommodation presented in a neutral decor throughout with contemporary bathrooms and white kitchen cosmopolitan city offers. This leasehold 'townhouse' style leasehold 'townhouse' style home is presented in a neutral decor throughout with high cellings giving a light and airy feel and enjoys direct access into the communal private gardens. A contemporary low maintenance home, with a garage. EPC Rating D. ARNOLDSKEYS – 01603 216808 extensive gardens, ample parking and garage. EPC Rating . ARNOLDSKEYS 01603 216808

> **FIND ANYTHING** WITH **SMALL ADS**

WEYBOURNE NEW ON Extended to provide a bungalow with large open plan Kitchen Diner overlooking garden with stream. EPC Rating D ARNOLDS KEYS, SHERINGHAM, 01263 822373

WYMONDHAM £390 000 Particularly well presented 5 bedroom family home bedroom family home conveniently situated within easy access to town centre, providing flexible living accommodation with 4 rec rooms inc 16' family room with bi fold doors leading out to the rear garden. Energy Rating D(62). FWW4312 WARNERS TEAM AGENTS 01953 604431

# **PUBLIC NOTICES AND TENDERS**

### JOAN MARY BINGHAM

JOAN MARY BINGHAM
(Deceased)

Pursuant to the Trustee Act 1925 any persons having a dalim against or an interest in the Estate of the aforementioned deceased, late of 30 Merchant Way Norwich NR6 5HS, who died on 31/10/2012, are required to send particulars thereof in writing to the undersigned Solicitors on or before 06/09/2013, after which date the Estate will be distributed having regard only to claims and interests of which they have had notice. which they have had notice. HOWES PERCIVAL LLP

The Guildyard 51 Colegate Norwich NR3 1DD

LICENSING ACT 2003 NOTICE OF APPLICATION TO VARY A PREMISES LICENCE UNDER SECTION 34

Notice is hereby given that on the 25th June 2013 Enterprise Inns Plc applied to Broadland District Council for a variation of the Premises Licence in respect of premises Kings Head, 39 Yarmouth Road, Blofield, Norwich NR13 4LE. The proposed variation is; 1. To alter the premises in accordance with the plan deposited with the licensing authority. 2. To delete embedded and obsolete conditions. Any representations by an interested party or responsible authority regarding the above-mentioned application must be received in writing by: The Licensing Team, Broadland District Council, Thorpe Lodge, 1 Yarmouth Road, Thorpe St Andrew, Norwich NR7 0DU no later than 23rd July 2013 stating the grounds for representations. The register of Broadland District Council and the record of the application may be inspected during the Council's normal opening hours at the Council offices. It is an offence knowingly or recklessly to make a false statement in connection with an application. The maximum fine for which a person is liable on summary conviction for the offence is £5,000.

## Section 47(6)(a) Planning Act 2008

# The Norwich Northern Distributor Road Development Consent Order **Notice Publicising the Statement of Community Consultation**

Notice is hereby given that Norfolk County Council of County Hall, Martineau Lane, Norwich NR1 2DH proposes to apply to the Planning Inspectorate under the Planning Act 2008 for a development consent order to authorise the construction of the Norwich Northern Distributor Road, including the Postwick Hub Junction (NDR).

Norfolk County Council has a duty to consult the local community under Section 47 of the Planning Act 2008 and has produced a Statement of Community Consultation (SOCC) for this purpose. This notice outlines when and where the SOCC can be inspected.

The proposed NDR comprises a 20km primarily dual carriageway road around north Norwich linking the A1067 Fakenham Road near Attlebridge to the A47 at Postwick. It includes roundabout junctions with the main radial routes running into and out of Norwich on the north and east side of the city and grade-separated junctions (i.e. involving a bridge over the carriageway and slip roads) with the A140 Cromer Road and the A47 at Postwick, Facilities for pedestrians, cyclists and horse riders are proposed, including new bridleways adjacent to the NDR and facilities within new bridges over the NDR. The NDR will require the closure of a number of existing roads. All these aspects will be explained in more detail in a public consultation beginning on the 8 July 2013.

The SOCC may be viewed, free of charge from 24 June, at the locations detailed in this notice or on Norfolk County Council's website www.norfolk.gov.uk/tfn. Requests for a copy of the SOCC should be made by:

- writing to Norwich Northern Distributor Road, Norfolk County Council, Martineau Lane, Norwich, NR1 2DH
- · e-mailing norwich.transport@norfolk.gov.uk
- telephoning 0344 800 8020

Mike Jackson Director of Environment, Transport & Development 28 June 2013



# Norfolk County Council at your service

Library Details	Mon	Tue	Wed	Thu	Fri	Sat	Sun
Norwich Millennium Library - The Forum, Millennium Plain, Norwich, NR2 1AW	9am - 8pm	9am - 5pm	Closed				
Norwich Plumstead Road Library - Plumstead Road, Norwich, NR1 4JS	Closed	1pm - 7pm	10am - 1pm 2pm - 5pm	1pm - 7pm	10am - 1pm 2pm - 5pm	10am - 3:30pm	Closed
Norwich St Williams Way Library - Williams Loke, St Williams Way, Norwich, NR7 OAJ	10am - 1pm 2pm - 5pm	2pm - 8pm	Closed	10am - 1pm 2pm - 5pm	10am - 1pm 2pm - 5pm	10am - 1pm	Closed
Blofield Library - The Reading Room, Blofield, NR13 4RQ	2pm - 5pm	Closed	9am - 1pm 2pm - 5pm	Closed	9am - 1pm	9am - 1pm	Closed
<b>Brundall Library</b> - 90 The Street, Brunda <b>ll</b> , NR13 5LH	10am - 1pm	2pm - 7pm	Closed	10am - 1pm	2pm - 5pm	10am - 1pm	Closed
Costessey Library - Breckland Road, Costessey, Norwich, NR5 ORW	9am - 1pm 2pm - 5pm	2pm - 7:30pm	9am - 1pm 2pm - 5pm	Closed	9am - 1pm 2pm - 5pm	9am - 1pm	Closed
<b>Earlham Library</b> - Colman Road, Norwich, NR4 7HG	1pm - 5pm	10am - 5pm	10am - 5pm	10am - 7pm	10am - 5pm	10am - 5pm	Closed
<b>Hellesdon Library</b> - Woodview Road, He <b>ll</b> esdon, Norwich, NR6 5SR	10am - 1pm	10am - 1pm 2pm - 5pm	10am - 1pm 2pm - 5pm	10am - 1pm 2pm - 8pm	10am - 1pm 2pm - 5pm	10am -1pm	Closed
Mile Cross Library - Aylsham Road, Norwich, NR3 2RJ	Closed	2pm - 7:30pm	10am - 5:30pm	10am - 5:30pm	10am - 5:30pm	10am - 1pm	Closed
Sprowston Library - Recreation Ground Road, Sprowston, Norwich, NR7 8EW	Closed	9am - 1pm 2pm - 8pm	9am - 1pm 2pm - 5pm	9am - 1pm 2pm - 5pm	9am - 1pm 2pm - 5pm	10am - 4pm	Closed
<b>Taverham Library</b> - Sandy Lane, Taverham, Norwich, NR8 6JR	9am - 1pm 2pm - 5pm	9am - 1pm	2pm - 5pm	2pm - 8pm	9am - 1pm 2pm - 5pm	9am - 1pm	Closed
<b>West Earlham Library</b> - 17/18 Earlham West Centre, Norwich, NR5 8AD	Closed	9am - 1pm 2pm - 6pm	Closed	9am - 1pm 2pm - 6pm	Closed	9am - 1pm	Closed

Local Authority Offices	Mon	Tue	Wed	Thu	Fri	Sat	Sun
Norfolk County Council - County Hall, Martineau Lane, Norwich, NR1 2DH	8:45am - 5:30pm	8:45am - 5:30pm	8:45am - 5:30pm	8:45am - 5:30pm	8:45am - 5pm	Closed	Closed
<b>Broadland District Council</b> - Thorpe Lodge, 1 Yarmouth Road, Norwich, NR7 0DU	8:30am - 5pm	Closed	Closed				
<b>Broads Authority</b> - Yare House, 62-64 Thorpe Road, Norwich, NR1 1RY	9am - 5pm	Closed	Closed				
Norwich City Council - City Hall, St Peters Street, Norwich, NR2 1NH	8:45am - 5pm	8:45am - 5pm	1pm - 5pm	8:45am - 5pm	8:45am - 5pm	Closed	Closed
South Norfolk District Council - South Norfolk House, Swan Lane, Long Stratton, NR15 2XE	8:45am - 5pm	8:45am - 5pm	8:45am - 5pm	8:45am - 5pm	8:45am - 4:15pm	Closed	Closed

All venues above will be dosed on Monday 26 August 2013

# **Angliã Afloat** Don't miss the July issue OUT NOM

# The east of England's boating magazine

- Forty years on Sandhopper is still as popular as ever
- Boat test Broom 395
- Broads tolls row MPs probe as member quits
- Don't miss the special section inside Classic Afloat

Get the latest issue at www.buyamag.co.uk/angliaafloat facebook.com/angliaafloat



buyamag.co.uk

Your trusted local business directory

www.localsearch24.co.uk

team leader at the Prince of Wales, at the Norwich city centre pub before its £170,000 **Picture by Denise** ■ Neil Skoyles, the exterior. nakeover. Above, 

ake the family out for a meal.
"We want the Prince Of Wales to be amous within our community as the

es to constantly keep our guests oming back for something new." les running at any one time and work with local and national brewer-Neil Skoyles, a team leader at the est place for ales; we have three cask

pub where he has worked for the past year and a half, said: "It's going to freshen us up and take us into more of a dining bar. I'm looking forward to it – it will be nice to see what it looks like."

The pub is also recruiting for part-time positions on the bar and in the kitchen.

Mr Judge said: "I'm on the look out

tic individuals that enjoy working in a team and performing under pressure."

The Prince of Wales revamp fits in with the Norwich Evening News's Love Your Local campaign which for bright, passionate and enthusias-

local pub. encourages people to support their

CM K

eveningnews24.co.uk/loveyourlocal For more stories, log on to www.

# 

Sunday 6th October 2013

ands remaining at this fantastic one day event, over don't miss out please call now to reserve your stand



Sorry the photography category is now full. To book your space please call

n 01603 772192 | hannah.witheridge@archant.co.uk on 01603 772190 | judy.welsh@archant.co.uk www.weddinglink.co.uk/norfolk

all the latest news on I EDP Weddings weddings.co.uk #EDP24Weddings

> Bury and sall ROLLING STONES. 2 tickets for Hyde Park, Saturday 6th July £165 each Telephone Lowestoft 07762 389018

> > Agency C.E.N.S 100% British Escorts

Adult

garage clearances undertaken for a free quote Call 07766 045892 WE WILL BUY Toys, bric-brac, furniture, jewellery, ntiques etc, house and

Call mobile 07980 297985

Persona Section

335000 01493

anythin

XT NOR TO 79090

Reader Travel is your local newspaper holiday service. We have been operating for over 10 years and work with a number of carefully selected tour operators to provide the best quality, and value for money holidays, ranging from UK breaks to worldwide destinations.

or to speak to one of our tra pp, Prospect House, Rouen Road, Norwich
 3.00pm for a wide range of holiday brochures

# PUBLIC NOTICES

SMALL ADS

# Notice Publicising the Statement of Community Consultation The Norwich Northern Distributor Road Development Consent Order Section 47(6)(a) Planning Act 2008

Transport for Norwich

Norfolk County Council

at your service

the Norwich Northern Distributor Road, including consent order to authorise the construction of under the Planning Act 2008 for a development proposes to apply to the Planning Inspectorate of County Hall, Martineau Lane, Norwich NR1 2DH Notice is hereby given that Norfolk County Council

Community Consultation (SOCC) for this purpose. This notice outlines when and where the SOCC can local community under Section 47 of the Planning Act 2008 and has produced a Statement of Norfolk County Council has a duty to consult the the Postwick Hub Junction (NDR).

All these aspects will be explained in more detail in a will require the closure of a number of existing roads pedestrians, cyclists and horse riders are proposed over the carriageway and slip roads) with the A140 A47 at Postwick. It includes roundabout junctions carriageway road around north Norwich linking including new bridleways adjacent to the NDR and Cromer Road and the A47 at Postwick. Facilities for grade-separated junctions (i.e. involving a bridge Norwich on the north and east side of the city and with the main radial routes running into and out of the A1067 Fakenham Road near Attlebridge to the The proposed NDR comprises a 20km primarily dual acilities within new bridges over the NDR. The NDR

www.norfolk.gov.uk/tfn. Requests for a copy or on Norfolk County Council's website -24 June, at the locations detailed in this notice public consultation beginning on the 8 July 2013. The SOCC may be viewed, free of charge from

of the SOCC should be made by: writing to Norwich Northern Distributor Road, Norfolk County Council, Martineau Lane,

Broadland District Council - Thorpe Lodge

Yarmouth Road, Norwich, NR7 0DU

Broads Authority - Yare House, 62-64 Thorpe Road,

9am - 5pm

- 5pm

9am - 5pm

9am - 5pm

- 5pm

Closed

Closed

Vorwich, NR1 1RY

Norfolk County Council - County Hall, Martineau Lane, Norwich, NR1 2DH

8:45am - 5:30pm

8:45am - 5:30pm

8:45am - 5:30pm

8:45am - 5:30pm

8:45am - 5pm

Closed Sat

Closed

nus

3

Tue

Wed

8:30am - 5pm

Closed

Closed

Local Authority Offices

- e-mailing norwich.transport@norfolk.gov.uk
- telephoning 0344 800 8020

Director of Environment, Transport & Development 21 June 2013

### West Earlham Library - 17/18 Earlham West Centre, Norwich, NR5 8AD Sprowston, Norwich, Norwich St Williams Way Library - Williams Loke, St Williams Way, Norwich, NR7 0AJ Norwich Millennium Library - The Forum Millennium Plain, Norwich, NR2 1AW NR8 6JR Brundall Library - 90 The Street, Brundall, Taverham Library - Sandy Lane, Taverham, Norwich, Mile Cross Library - Aylsham Road, Norwich, Earlham Library - Colman Road, Norwich, NR13 5LH Blofield Library - The Reading Room, Blofield, Norwich, NR1 4JS NR3 2RJ Norwich, NR6 5SR Hellesdon Library - Woodview Road, Hellesdon, NR13 4RQ Norwich Plumstead Road Library - Plumstead Road Breckland Road, Costessey - Recreation Ground Road, NR7 8EW 9am - 1pm 2pm - 5pm 9am -2pm -10am 2pm -10am 10am - 1pm 2pm - 5pm 9am - 8pm 1pm - 5pm Closed Closed Closed Closed Mon - 1pm - 1pm - 5pm 5pm 2pm - 7:30pm 10am - 1pm 2pm - 5pm 2pm - 7:30pm 9am 2pm 9am 2pm 9am -10am - 5pm 2pm - 7pm 9am - 8pm 2pm - 8pm 1pm - 7pm Closed Tue dpm mdf 1pm 1pm 8pm 10am - 5:30pm 9am - 1pm 2pm - 5pm 2pm -9am - 1pm 2pm - 5pm 9am - 1pm 2pm - 5pm 10am -2pm - 5pm 10am - 5pm 9am - 8pm 2pm - 5pm Oam - 1pm Closed Closed Closed -5pm - 1pm 10am - 5:30pm 2pm - 8pm 10am - 1pm 2pm - 8pm 9am - 1pm 2pm - 6pm 9am - 1pm 2pm - 5pm 10am - 1pm 2pm - 5pm 10am - 7pm 10am - 1pm 1pm - 7pm 9am - 8pm Closed Closed 10am - 5:30pm 10am - 1pm 2pm - 5pm 9am - 1pm 2pm - 5pm 9am - 1pm 2pm - 5pm 9am - 1pm 2pm - 5pm 10am - 1pm 2pm - 5pm 10am - 1pm 2pm - 5pm 10am - 5pm 9am - 1pm 9am - 8pm 2pm - 5pm 10am - 3:30pm 10am - 4pm 10am - 1pm 10am - 1pm 9am - 1pm 10am - 1pm 10am - 5pm 9am - 1pm 9am - 5pm 9am - 1pm 10am -1pm 9am - 1pm Sat Closed Sun

All venues above will be closed on Monday 26 August 2013

South Norfolk District Council

Swan Lane, Long Stratton, NR15 2XE

Norwich City Council - City Hall, St Peters Street Norwich, NR2 1NH

8:45am

- 5pm

5pm

pm - 5pm

8:45am - 4:15pm

Closed

Closed

Norwich Advertiser Tel: 01603 693853 www.Advertiser24.co.uk



MISC

Agricultural

**Buy and sell** 

online

www.

.co.uk

your machinery

agriculturaltrader

4FT 6 Double Divan Bed with Luxury Memory Foam Mattress, Temperature Sensitive Coil Sprung, Sheer Comfort, Totally Unused, Still Packaged Cost £600 will Accept £165 Ring 0788 926562 Delivery Possible

ROLLING STONES. 2 tickets for Hyde Park, Saturday 6th July £165 each Telephone Lowestoft 07762 389018

WE WILL BUY Toys, brica-brac, furniture, jewellery, antiques etc, house and garage clearances undertaken, for a free quote Call 07766 045892













**BEV** DOES

36P



Reader Travel

June 21, 2013 33

For that special someone who has everything, whether it's a **birthday**, **special occasion**, **incentive** or just to say **thank you**. Why not treat them to that special holiday, the choice is endless. Speak to one of our experienced travel advisors.



Reader Travel is your local newspaper holiday service. We have been operating for over 10 years and work with a number of carefully selected tour operators to provide the best quality, and value for money holidays, ranging from UK breaks to worldwide destinations.

Visit our Reader Travel Shop, Prospect House, Rouen Road, Norwich Open Monday - Friday 9.00am - 3.00pm for a wide range of holiday brochures or visit www.edp24.co.uk/travel • www.en24.co.uk/travel or to speak to one of our travel advisors on 01603 772172

### **PUBLIC NOTICES**

## Section 47(6)(a) Planning Act 2008

# The Norwich Northern Distributor Road Development Consent Order Notice Publicising the Statement of Community Consultation

Notice is hereby given that Norfolk County Council of County Hall, Martineau Lane, Norwich NR1 2DH proposes to apply to the Planning Inspectorate under the Planning Act 2008 for a development consent order to authorise the construction of the Norwich Northern Distributor Road, including the Postwick Hub Junction (NDR).

Norfolk County Council has a duty to consult the local community under Section 47 of the Planning Act 2008 and has produced a Statement of Community Consultation (SOCC) for this purpose. This notice outlines when and where the SOCC can be inspected.

The proposed NDR comprises a 20km primarily dual carriageway road around north Norwich linking the A1067 Fakenham Road near Attlebridge to the A47 at Postwick. It includes roundabout junctions with the main radial routes running into and out of Norwich on the north and east side of the city and grade-separated junctions (i.e. involving a bridge over the carriageway and slip roads) with the A140 Cromer Road and the A47 at Postwick. Facilities for pedestrians, cyclists and horse riders are proposed, including new bridleways adjacent to the NDR and facilities within new bridges over the NDR. The NDR will require the closure of a number of existing roads. All these aspects will be explained in more detail in a public consultation beginning on the 8 July 2013.

The SOCC may be viewed, free of charge from 24 June, at the locations detailed in this notice or on Norfolk County Council's website - www.norfolk.gov.uk/tfn. Requests for a copy of the SOCC should be made by:

- writing to Norwich Northern Distributor Road, Norfolk County Council, Martineau Lane, Norwich, NR1 2DH
- e-mailing norwich.transport@norfolk.gov.uk
- telephoning 0344 800 8020

Mike Jackson Director of Environment, Transport & Development 21 June 2013



Reader Travel

OUCHERS NOW ON

# Norfolk County Council at your service

Library Details	Mon	Tue	Wed	Thu	Fri	Sat	Sun
Norwich Millennium Library - The Forum, Millennium Plain, Norwich, NR2 1AW	9am - 8pm	9am - 5pm	C <b>l</b> osed				
Norwich Plumstead Road Library - Plumstead Road, Norwich, NR1 4JS	Closed	1pm - 7pm	10am - 1pm 2pm - 5pm	1pm - 7pm	10am - 1pm 2pm - 5pm	10am - 3:30pm	C <b>l</b> osed
Norwich St Williams Way Library - Williams Loke, St Williams Way, Norwich, NR7 OAJ	10am - 1pm 2pm - 5pm	2pm - 8pm	Closed	10am - 1pm 2pm - 5pm	10am - 1pm 2pm - 5pm	10am - 1pm	Closed
Blofield Library - The Reading Room, Blofield, NR13 4RQ	2pm - 5pm	Closed	9am - 1pm 2pm - 5pm	Closed	9am - 1pm	9am - 1pm	C <b>l</b> osed
<b>Brundall Library</b> - 90 The Street, Brundall, NR13 5LH	10am - 1pm	2pm - 7pm	Closed	10am - 1pm	2pm - 5pm	10am - 1pm	Closed
Costessey Library - Breckland Road, Costessey, Norwich, NR5 ORW	9am - 1pm 2pm - 5pm	2pm - 7:30pm	9am - 1pm 2pm - 5pm	Closed	9am - 1pm 2pm - 5pm	9am - 1pm	Closed
<b>Earlham Library</b> - Colman Road, Norwich, NR4 7HG	1pm - 5pm	10am - 5pm	10am - 5pm	10am - 7pm	10am - 5pm	10am - 5pm	Closed
<b>Hellesdon Library</b> - Woodview Road, Hellesdon, Norwich, NR6 5SR	10am - 1pm	10am - 1pm 2pm - 5pm	10am - 1pm 2pm - 5pm	10am - 1pm 2pm - 8pm	10am - 1pm 2pm - 5pm	10am -1pm	Closed
Mile Cross Library - Aylsham Road, Norwich, NR3 2RJ	Closed	2pm - 7:30pm	10am - 5:30pm	10am - 5:30pm	10am - 5:30pm	10am - 1pm	Closed
Sprowston Library - Recreation Ground Road, Sprowston, Norwich, NR7 8EW	Closed	9am - 1pm 2pm - 8pm	9am - 1pm 2pm - 5pm	9am - 1pm 2pm - 5pm	9am - 1pm 2pm - 5pm	10am - 4pm	Closed
<b>Taverham Library</b> - Sandy Lane, Taverham, Norwich, NR8 6JR	9am - 1pm 2pm - 5pm	9am - 1pm	2pm - 5pm	2pm - 8pm	9am - 1pm 2pm - 5pm	9am - 1pm	Closed
West Earlham Library - 17/18 Earlham West Centre, Norwich, NR5 8AD	Closed	9am - 1pm 2pm - 6pm	Closed	9am - 1pm 2pm - 6pm	Closed	9am - 1pm	Closed

Local Authority Offices	Mon	Tue	Wed	Thu	Fri	Sat	Sun
Norfolk County Council - County Hall, Martineau Lane, Norwich, NR1 2DH	8:45am - 5:30pm	8:45am - 5:30pm	8:45am - 5:30pm	8:45am - 5:30pm	8:45am - 5pm	Closed	C <b>l</b> osed
Broadland District Council - Thorpe Lodge, 1 Yarmouth Road, Norwich, NR7 0DU	8:30am - 5pm	Closed	C <b>l</b> osed				
<b>Broads Authority</b> - Yare House, 62-64 Thorpe Road, Norwich, NR1 1RY	9am - 5pm	Closed	C <b>l</b> osed				
<b>Norwich City Council</b> - City Hall, St Peters Street, Norwich, NR2 1NH	8:45am - 5pm	8:45am - 5pm	1pm - 5pm	8:45am - 5pm	8:45am - 5pm	Closed	C <b>l</b> osed
<b>South Norfolk District Council</b> - South Norfolk House, Swan Lane, Long Stratton, NR15 2XE	8:45am - 5pm	8:45am - 5pm	8:45am - 5pm	8:45am - 5pm	8:45am - 4:15pm	Closed	C <b>l</b> osed

All venues above will be closed on Monday 26 August 2013



PROPERTY

Removals & Storage

A Man and Van with Luton Body from £30. Reliable and Helpful, Fully Insured. Call Jason on 01493 700407 or 07747 054671

MAN-N-VAN REMOVALS 7 days. Clearances Tel: 01953 488919

MAN & VAN. Small Removals/Part Loads. Clearances Undertaken. Call Paul on 07766 321296 or 01603 211769

MR Cheap Moves. Single items. £20. Tel. 07551 996462



MISC

4FT 6 Double Divan Bed with Luxury Memory Foam Mattress, Temperature Sensitive Coil Sprung, Sheer Comfort, Totally Unused, Still Packaged Cost £600 will Accept £165 Ring 07887 926562 Delivery Possible

ROLLING STONES. 2 tickets for Hyde Park, Saturday 6th July £125 each Telephone Lowestoft 07762 389018

WE WILL BUY Toys, brica-brac, furniture, jewellery, antiques etc, house and garage clearances undertaken, for a free quote Call 07766



FULLY furnished and serviced offices. Full or part time. Available immediately in over 150 UK locations. For great deals call 0870 351 9418 now www.regus.co.uk Virtual Offices


PROPERTY

Accommodation To

1 large dble bedroom, flf, close City Centre, £60pw, refs req. MG 07712 560948

BECCLES AREA 2/3 bed.

Mobile home to let, no pets, price on enquiry. Tel. 07795 055250 or Bill 07940 882928.



EX council properties bought for cash, vacant or with tenants. Please contact 01603 510103 (JH)

HOUSES & Flats bought for cash, any condition, immediate decision. Please contact 01603 510103 (JH)



CHAT TXT NOR TO 79090

**BEV DOES** 

**MOBILE 69808** 

121 CHAT







01493 335000

36

CHEAP SEX

CHAT

Norwich Advertiser Tel: 01603 693853 www.Advertiser24.co.uk



Call 01603 660101 E-mail classifiedteam@archant.co.uk Online sell.smallads24.co.uk/norfolk

# **PUBLIC NOTICES AND TENDERS**

# Section 47(6)(a) Planning Act 2008 The Norwich Northern Distributor Road Development Consent Order Notice Publicising the Statement of Community Consultation



Norfolk County Council at your service

Notice is hereby given that Norfolk County Council of County Hall, Martineau Lane, Norwich NR1 2DH proposes to apply to the Planning Inspectorate under the Planning Act 2008 for a development consent order to authorise the construction of the Norwich Northern Distributor Road, including the Postwick Hub Junction (NDR).

Norfolk County Council has a duty to consult the local community under Section 47 of the Planning Act 2008 and has produced a Statement of Community Consultation (SOCC) for this purpose. This notice outlines when and where the SOCC can be inspected.

The proposed NDR comprises a 20km primarily dual carriageway road around north Norwich linking the A1067 Fakenham Road near Attlebridge to the A47 at Postwick. It includes roundabout junctions with the main radial routes running into and out of Norwich on the north and east side of the city and grade-separated junctions (i.e. involving a bridge over the carriageway and slip roads) with the A140 Cromer Road and the A47 at Postwick. Facilities for pedestrians, cyclists and horse riders are proposed, including new bridleways adjacent to the NDR and facilities within new bridges over the NDR. The NDR will require the closure of a number of existing roads. All these aspects will be explained in more detail in a public consultation beginning on the 8 July 2013.

The SOCC may be viewed, free of charge from 24 June, at the locations detailed in this notice or on Norfolk County Council's website www.norfolk.gov.uk/tfn. Requests for a copy of the SOCC should be made by:

- writing to Norwich Northern Distributor Road, Norfolk County Council, Martineau Lane, Norwich, NR1 2DH
- e-mailing norwich.transport@norfolk.gov.uk
- telephoning 0344 800 8020

Mike Jackson Director of Environment, Transport & Development 28 June 2013

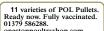
Sun Sat Fri Thu Wed Tue Mon Library Details Closed 9am - 5pm 9am - 8pm Norwich Millennium Library - The Forum, Millennium Plain, Norwich, NR2 1AW Closed 10am - 1pm 10am - 3:30pm 10am - 1pm 1pm - 7pm 1pm - 7pm Norwich Plumstead Road Library - Plumstead Road, Closed 2pm - 5pm 2pm - 5pm Norwich, NR1 4JS Closed 10am - 1pm 10am - 1pm 10am - 1pm Closed 2pm - 8pm 10am - 1pm Norwich St Williams Way Library - Williams Loke, 2pm - 5pm 2pm - 5pm 2pm - 5pm St Williams Way, Norwich, NR7 0AJ Closed 9am - 1pm 9am - 1pm Closed 9am - 1pm 2pm - 5pm Closed Blofield Library - The Reading Room, Blofield, 2pm - 5pm NR13 4RQ Closed 2pm - 5pm 10am - 1pm Closed 2pm - 7pm Brundall Library - 90 The Street, Brundall, 10am - 1pm NR13 5LH Closed 9am - 1pm Closed 9am - 1pm 2pm - 7:30pm 9am - 1pm Costessey Library - Breckland Road, Costessey, 2pm - 5pm 2pm - 5pm 2pm - 5pm Norwich, NR5 ORW Closed 10am - 5pm 10am - 5pm 10am - 5pm 10am - 7pm 10am - 5pm Earlham Library - Colman Road, Norwich 1pm - 5pm NR4 7HG Closed 10am -1pm 10am - 1pm Hellesdon Library - Woodview Road, Hellesdon, 2pm - 5pm 2pm - 5pm 2pm - 8pm 2pm - 5pm Norwich, NR6 5SR Closed 10am - 1pm 10am - 5:30pm 10am - 5:30pm 10am - 5:30pm 2pm - 7:30pm Closed Mile Cross Library - Aylsham Road, Norwich, NR3 2RJ Closed 10am - 4pm 9am - 1pm 9am - 1pm 9am - 1pm 9am - 1pm Closed Sprowston Library - Recreation Ground Road, 2pm - 5pm 2pm - 5pm 2pm - 5pm 2pm - 8pm Sprowston, Norwich, NR7 8EW Closed 9am - 1pm 9am - 1pm 2pm - 8pm 2pm - 5pm 9am - 1pm 9am - 1pm Taverham Library - Sandy Lane, Taverham, Norwich, 2pm - 5pm 2pm - 5pm NR8 6JR Closed 9am - 1pm Closed 9am - 1pm Closed 9am - 1pm Closed West Earlham Library - 17/18 Earlham West Centre, 2pm - 6pm 2pm - 6pm Norwich, NR5 8AD

	Mon	Tue	Wed	Thu	Fri	Sat	Sun
Local Authority Offices	A CONTRACTOR OF THE PARTY OF TH	The second secon		0.4Fam F 70nm	8:45am - 5pm	Closed	Closed
Norfolk County Council - County Hall,	8:45am - 5:30pm	8:45am - 5:30pm	8:45am - 5:30pm	8:45am - 5:30pm	6:43aiii - 3piii	Glosea	
Martineau Lane, Norwich, NR1 2DH		0.70om Fnm	8:30am - 5pm	8:30am - 5pm	8:30am - 5pm	Closed	Closed
Broadland District Council - Thorpe Lodge, 1 Yarmouth Road, Norwich, NR7 ODU	8:30am - 5pm	8:30am - 5pm	0.30aiii 3piii	0,000,11			Classed
	9am - 5pm	9am - 5pm	9am - 5pm	9am - 5pm	9am - 5pm	Closed	Closed
Broads Authority - Yare House, 62-64 Thorpe Road,	9am - Spin	Sain Spin				E BUILDING	Ni jiya ta
Norwich, NR1 1RY	T WINE IN THE		Anna Fram	8:45am - 5pm	8:45am - 5pm	Closed	Closed
Norwich City Council - City Hall, St Peters Street,	8:45am - 5pm	8:45am - 5pm	1pm - 5pm	0.43am - 3pm	0.100111 Op111	noter little	12 Johnson
Norwich, NR2 1NH				0.4Fam Fnm	8:45am - 4:15pm	Closed	Closed
South Norfolk District Council - South Norfolk House, Swan Lane, Long Stratton, NR15 2XE	8:45am - 5pm	8:45am - 5pm	8:45am - 5pm	8:45am - 5pm	0:43411 - 4:13011	0,0304	

All venues above will be closed on Monday 26 August 2013

Your trusted local business directory

www.localsearch24.co.uk





**PROPERTY** 

### Removals & Storage

A Man and Van with Luton Body from £30. Reliable and Helpful, Fully Insured. Call Jason on 01493 700407 or 07747 054671

MAN-N-VAN REMOVALS 7 days. Clearances Tel: 01953 488919

MAN & VAN Small MAN & VAIN, Small Removals/Part Loads. Clearances Undertaken. Call Paul on 07766 321296 or 01603 211769

MR Cheap Moves. Single items. £20. Tel. 07551 996462



MISC

4FT 6 Double Divan Bed with Luxury Memory Foam Mattress, Temperature Sensitive Coil Sprung, Sheer Comfort, Totally Unused, Still Packaged Cost £600 will Accept £165 Ring 07887 926562 Delivery Possible

ROLLING STONES. 2 tickets for Hyde Park, Saturday 6th July £125 each Telephone Lowestoft 07762 389018

WE WILL BUY Toys, bric-a-brac, furniture, jewellery, antiques etc, house and garage clearances undertaken, for a free quote Call 07766 045892



BECCLES AREA 2/3 bed. Mobile home to let, no pets, price on enquiry. Tel. 07795 055250 or Bill 07940 882928.

Commercial

**Property** 

1 large dble bedroom, f/f, close City Centre, £60pw, refs req. MG 07712 560948

Accommodation To Let

FULLY furnished and serviced offices, Full or part time. Available immediately in over 150 UK locations. For great deals call 0870 351 9418 now www.regus.co.uk Virtual Offices



# **Property Wanted**

EX council properties bought for cash, vacant or with tenants. Please contact 01603 510103 (JH)

HOUSES & Flats bought for cash, any condition, immediate decision. Please contact 01603 510103 (JH)











# **FIND** anything SMALL ADS

Norwich Advertiser Tel: 01603 693853 www.Advertiser24.co.uk

Call 01603 660101 E-mail classifiedteam@archant.co.uk Online sell.smallads24.co.uk/norfolk

# **PUBLIC NOTICES AND TENDERS**

# Section 47(6)(a) Planning Act 2008

# The Norwich Northern Distributor Road Development Consent Order Notice Publicising the Statement of Community Consultation

Notice is hereby given that Norfolk County Council of County Hall, Martineau Lane, Norwich NR1 2DH proposes to apply to the Planning Inspectorate under the Planning Act 2008 for a development consent order to authorise the construction of the Norwich Northern Distributor Road, including the Postwick Hub Junction (NDR).

Norfolk County Council has a duty to consult the local community under Section 47 of the Planning Act 2008 and has produced a Statement of Community Consultation (SOCC) for this purpose. This notice outlines when and where the SOCC can

The proposed NDR comprises a 20km primarily dual carriageway road around north Norwich linking the A1067 Fakenham Road near Attlebridge to the A47 at Postwick. It includes roundabout junctions with the main radial routes running into and out of Norwich on the north and east side of the city and grade-separated junctions (i.e. involving a bridge over the carriageway and slip roads) with the A140 Cromer Road and the A47 at Postwick. Facilities for pedestrians, cyclists and horse riders are proposed, including new bridleways adjacent to the NDR and facilities within new bridges over the NDR. The NDR will require the closure of a number of existing roads. All these aspects will be explained in more detail in a public consultation beginning on the 8 July 2013.

The SOCC may be viewed, free of charge from 24 June, at the locations detailed in this notice or on Norfolk County Council's website www.norfolk.gov.uk/tfn. Requests for a copy of the SOCC should be made by:

- writing to Norwich Northern Distributor Road Norfolk County Council, Martineau Lane, Norwich, NR1 2DH
- e-mailing norwich.transport@norfolk.gov.uk
- telephoning 0344 800 8020

Mike Jackson Director of Environment, Transport & Development



# Norfolk County Council at your service

Library Details	Mon	Tue	Wed	Thu	Fri	Sat	Sun
Norwich Millennium Library - The Forum, Millennium Plain, Norwich, NR2 1AW	9am - 8pm	9am - 5pm	Closed				
Norwich Plumstead Road Library - Plumstead Road, Norwich, NR1 4JS	Closed	1pm - 7pm	10am - 1pm 2pm - 5pm	1pm - 7pm	10am - 1pm 2pm - 5pm	10am - 3:30pm	Closed
Norwich St Williams Way Library - Williams Loke, St Williams Way, Norwich, NR7 OAJ	10am - 1pm 2pm - 5pm	2pm - 8pm	Closed	10am - 1pm 2pm - 5pm	10am - 1pm 2pm - 5pm	10am - 1pm	Closed
<b>Blofield Library</b> - The Reading Room, Blofield, NR13 4RQ	2pm - 5pm	Closed	9am - 1pm 2pm - 5pm	Closed	9am - 1pm	9am - 1pm	Closed
<b>Brundall Library</b> - 90 The Street, Brundall, NR13 5LH	10am - 1pm	2pm - 7pm	Closed	10am - 1pm	2pm - 5pm	10am - 1pm	Closed
Costessey Library - Breckland Road, Costessey, Norwich, NR5 ORW	9am - 1pm 2pm - 5pm	2pm - 7:30pm	9am - 1pm 2pm - 5pm	Closed	9am - 1pm 2pm - 5pm	9am - 1pm	Closed
<b>Earlham Library</b> - Colman Road, Norwich, NR4 7HG	1pm - 5pm	10am - 5pm	10am - 5pm	10am - 7pm	10am - 5pm	10am - 5pm	Closed
<b>Hellesdon Library</b> - Woodview Road, Hellesdon, Norwich, NR6 5SR	10am - 1pm	10am - 1pm 2pm - 5pm	10am - 1pm 2pm - 5pm	10am - 1pm 2pm - 8pm	10am - 1pm 2pm - 5pm	10am -1pm	Closed
Mile Cross Library - Aylsham Road, Norwich, NR3 2RJ	Closed	2pm - 7:30pm	10am - 5:30pm	10am - 5:30pm	10am - 5:30pm	10am - 1pm	Closed
Sprowston Library - Recreation Ground Road, Sprowston, Norwich, NR7 8EW	Closed	9am - 1pm 2pm - 8pm	9am - 1pm 2pm - 5pm	9am - 1pm 2pm - 5pm	9am - 1pm 2pm - 5pm	10am - 4pm	Closed
<b>Taverham Library</b> - Sandy Lane, Taverham, Norwich, NR8 6JR	9am - 1pm 2pm - 5pm	9am - 1pm	2pm - 5pm	2pm - 8pm	9am - 1pm 2pm - 5pm	9am - 1pm	Closed
West Earlham Library - 17/18 Earlham West Centre, Norwich, NR5 8AD	Closed	9am - 1pm 2pm - 6pm	Closed	9am - 1pm 2pm - 6pm	Closed	9am - 1pm	Closed

Local Authority Offices	Mon	Tue	Wed	Thu	Fri	Sat	Sun
Norfolk County Council - County Hall, Martineau Lane, Norwich, NR1 2DH	8:45am - 5:30pm	8:45am - 5:30pm	8:45am - 5:30pm	8:45am - 5:30pm	8:45am - 5pm	Closed	Closed
<b>Broadland District Council</b> - Thorpe Lodge, 1 Yarmouth Road, Norwich, NR7 0DU	8:30am - 5pm	Closed	Closed				
<b>Broads Authority</b> - Yare House, 62-64 Thorpe Road, Norwich, NR1 1RY	9am - 5pm	Closed	Closed				
Norwich City Council - City Hall, St Peters Street, Norwich, NR2 1NH	8:45am - 5pm	8:45am - 5pm	1pm - 5pm	8:45am - 5pm	8:45am - 5pm	Closed	Closed
South Norfolk District Council - South Norfolk House, Swan Lane, Long Stratton, NR15 2XE	8:45am - 5pm	8:45am - 5pm	8:45am - 5pm	8:45am - 5pm	8:45am - 4:15pm	Closed	Closed

All venues above will be closed on Monday 26 August 2013

Your trusted local business directory

www.localsearch24.co.uk

Document Reference: 1.3

# Part 2

**Section 48 Consultations – Section 48 Notices** 

# **PUBLIC NOTICES AND TENDERS**

Section 48 Planning Act 2008

Regulation 4 of The Infrastructure Planning (Applications: Prescribed Forms and Procedure)

Norfolk County Council at your service

Notice Publicising a Proposed Application for a Development Consent Order ("DCO") for the Norwich Northern Distributor Road ("NDR")

Notice is hereby given that Norfolk County Council of County Hall, Martineau Lane, Norwich NR1 2DH ("the Applicant") proposes to apply to the Secretary of State under Section 37 of the Planning Act 2008 for the above-mentioned DCO ("the Proposed Application").

The proposed DCO will authorise:

- The construction of a primarily dual carriageway road, approximately 20.4km in length, from the A1067 Fakenham Road near Attlebridge to the A47 Trunk Road at Postwick.
- Construction of new roundabout junctions with the A1067 Fakenham Road, C262 Fir Covert Road, C261 Reepham Road, C282 Drayton Lane, B1150 North Walsham Road, A1151 Wroxham Road, C283 Salhouse Road, C874 Plumstead Road and the Broadland Gate Development Link Road together with a new roundabout junction on the NDR north of Norwich Airport.
- Construction of a grade separated junction with the A140 Cromer Road - i.e. involving a new bridge on the A140 Cromer Road linking roundabouts either side of the NDR and slip roads onto/off the NDR.
- Major reconfiguration of the existing junction with the A47 at Postwick, including stopping up of existing slips roads, provision of new slip roads and a new bridge over the A47.
- Construction of new bridges over the NDR, at the Marriotts Way Permissive Path, Bell Farm Track (Horsford Restricted Byway No 5), A140 Cromer Road, C246 Buxton Road, Newman Road (private means of access) and C442 Middle Road.
- Construction of bridges carrying the NDR over the Norwich to Sheringham railway line, C874 Plumstead Road and the A47 at Postwick.
- · Construction of new culverts across the NDR including a combined culvert/bat tunnel beneath the NDR near Rackheath.
- Construction of new highways linking the NDR with the existing highway network, including new roundabout junctions with the B1149 Holt Road, C874 Plumstead Road and on the Broadland Gate Development Link Road.
- Provision of new drainage works in connection with the above highway works.
- · Stopping up of private means of access and the creation of new private means of access to premises and farm land in the vicinity of
- Stopping up/diversion of existing footpaths, bridleways and restricted byways and the provision of new bridleways, cycle tracks and shared use footway/cycleways.
- The compulsory acquisition of land and rights.
- Improvements to the existing highway at the B1150 North Walsham Road/C249 Crostwick Lane/ C249 Rackheath Lane junction, the A1151 Wroxham Road/C258 Green Lane West junction and the C874 Plumstead Road through Thorpe End.
- The alteration, diversion and stopping up of lengths of existing highway and the making or amendment of Traffic Regulation Orders
- · Such ancillary, incidental, and consequential provisions, permits or consents as are appropriate.

As well as seeking views on the detailed proposals for the NDR (e.g. alignment, junctions, design details and mitigation measures), the Applicant also seeks views on the principle of, and need for, the NDR, including potential alternatives, and the impacts of the NDR. The NDR is a development that requires Environmental Impact Assessment (EIA), the results of which will be reported in an Environmental Statement (ES) that will form part of the Proposed Application.

The documents, plans and maps showing the nature and location of the NDR, including preliminary environmental information, can be inspected free of charge between 15 July 2013 and 20 September 2013 at the locations below. These documents can also be viewed free of charge on Norfolk County Council's website: - www.norfolk.gov.uk/tfn. Electronic copies of the documents can be provided free of charge but for paper copies a charge of £10 for each drawing or £50 for each document will be made.

Responses in respect of the Proposed Application should be made by writing to Norwich Northern Distributor Road, Norfolk County Council, Martineau Lane, Norwich, NR1 2DH or e-mailing norwich.transport@norfolk.gov.uk. The deadline for receipt of responses is 20 September 2013. The Applicant may be required to make copies of responses available to the Secretary of State and the responses may be made public. The Applicant requests that responses state the grounds of the representation or comment, indicate who is making it and provide an address to which any correspondence relating to the representation or comment may be sent.

Mike Jackson - Director of Environment Transport and Development, County Hall, Norwich NR1·2DH

Library Details	Mon	Tue	Wed	Thu	Fri	Sat	Sun
Norwich Millennium Library - The Forum, Millennium Plain, Norwich, NR2 1AW	9am - 8pm	9am - 5pm	Closed				
Norwich Plumstead Road Library - Plumstead Road, Norwich, NR1 4JS	Closed	1pm - 7pm	10am - 1pm 2pm - 5pm	1pm - 7pm	10am - 1pm 2pm - 5pm	10am - 3:30pm	Closed
Norwich St Williams Way Library - Williams Loke, it Williams Way, Norwich, NR7 OAJ	10am - 1pm 2pm - 5pm	2pm - 8pm	Closed	10am - 1pm 2pm - 5pm	10am - 1pm 2pm - 5pm	10am - 1pm	Closed
Blofield Library - The Reading Room, Blofield, NR13 4RQ	2pm - 5pm	Closed	9am - 1pm 2pm - 5pm	Closed	9am - 1pm	9am - 1pm	Closed
Brundall Library - 90 The Street, Brundall, NR13 5LH	10am - 1pm	2pm - 7pm	Closed	10am - 1pm	2pm - 5pm	10am - 1pm	Closed
Costessey Library - Breckland Road, Costessey, Norwich, NR5 ORW	9am - 1pm 2pm - 5pm	2pm - 7:30pm	9am - 1pm 2pm - 5pm	Closed	9am - 1pm 2pm - 5pm	9am - 1pm	Closed
Earlham Library - Colman Road, Norwich, NR4 7HG	1pm - 5pm	10am - 5pm	10am - 5pm	10am - 7pm	10am - 5pm	10am - 5pm	Closed
Hellesdon Library - Woodview Road, Hellesdon, Norwich, NR6 5SR	10am - 1pm	10am - 1pm 2pm - 5pm	10am - 1pm 2pm - 5pm	10am - 1pm 2pm - 8pm	10am - 1pm 2pm - 5pm	10am -1pm	Closed
<b>Mile Cross Library</b> - Aylsham Road, Norwich, JR3 2RJ	Closed	2pm - 7:30pm	10am - 5:30pm	10am - 5:30pm	10am - 5:30pm	10am - 1pm	Closed
prowston Library - Recreation Ground Road, prowston, Norwich, NR7 8EW	Closed	9am - 1pm 2pm - 8pm	9am - 1pm 2pm - 5pm	9am - 1pm 2pm - 5pm	9am - 1pm 2pm - 5pm	10am - 4pm	Closed
averham Library - Sandy Lane, Taverham, Norwich, IR8 6JR	9am - 1pm 2pm - 5pm	9am - 1pm	2pm - 5pm	2pm - 8pm	9am - 1pm 2pm - 5pm	9am - 1pm	Closed
Vest Earlham Library - 17/18 Earlham West Centre, Jorwich, NR5 8AD	Closed	9am - 1pm 2pm - 6pm	Closed	9am - 1pm 2pm - 6pm	Closed	9am - 1pm	Closed

Local Authority Offices	Mon	Tue	Wed	Thu	Fri	Sat	Sun
Norfolk County Council - County Hall, Martineau Lane, Norwich, NR1 2DH	8:45am - 5:30pm	8:45am - 5:30pm	8:45am - 5:30pm	8:45am - 5:30pm	8:45am - 5pm	Closed	Closed
Broadland District Council - Thorpe Lodge, 1 Yarmouth Road, Norwich, NR7 0DU	8:30am - 5pm	Closed	Closed				
Broads Authority - Yare House, 62-64 Thorpe Road, Norwich, NR1 1RY	9am - 5pm	Closed	Closed				
Norwich City Council - City Hall, St Peters Street, Norwich, NR2 1NH	8:45am - 5pm	8:45am - 5pm	1pm - 5pm	8:45am - 5pm	8:45am - 5pm	Closed	Closed
South Norfolk District Council - South Norfolk House, Swan Lane, Long Stratton, NR15 2XE	8:45am - 5pm	8:45am - 5pm	8:45am - 5pm	8:45am - 5pm	8:45am - 4:15pm	Closed	Closed

All venues above will be closed on Monday 26 August 2013



**BEST-SELLING MAGAZINE** 



In the August issue

Carol Bundock: I'm 60 - but I don't feel old

Staycation: holidaying in sunny Hunny
Wartime Yanks: life over here in their own words
Win a luxury break at a country hotel

Subscribe today, call 08448 480846



OW you can catch up with all your favourite features at..



FRIDAY, JULY 12, 2013 | **EASTERN DAILY PRESS** 

# **PUBLIC NOTICES AND TENDERS**

**Section 48 Planning Act 2008** 

Regulation 4 of The Infrastructure Planning (Applications: Prescribed Forms and Procedure)



Notice Publicising a Proposed Application for a Development Consent Order ("DCO") for the Norwich Northern Distributor Road ("NDR")

Notice is hereby given that Norfolk County Council of County Hall, Martineau Lane, Norwich NR1 2DH ("the Applicant") proposes to apply to the Secretary of State under Section 37 of the Planning Act 2008 for the above-mentioned DCO ("the Proposed Application").

The proposed DCO will authorise:

- The construction of a primarily dual carriageway road, approximately 20.4km in length, from the A1067 Fakenham Road near Attlebridge to the A47 Trunk Road at Postwick.
- · Construction of new roundabout junctions with the A1067 Fakenham Road, C262 Fir Covert Road, C261 Reepham Road, C282 Drayton Lane, B1150 North Walsham Road, A1151 Wroxham Road, C283 Salhouse Road, C874 Plumstead Road and the Broadland Gate Development Link Road together with a new roundabout junction on the NDR north of Norwich Airport.
- · Construction of a grade separated junction with the A140 Cromer Road - i.e. involving a new bridge on the A140 Cromer Road linking roundabouts either side of the NDR and slip roads onto/off the NDR.
- Major reconfiguration of the existing junction with the A47 at Postwick, including stopping up of existing slips roads, provision of new slip roads and a new bridge over the A47.
- · Construction of new bridges over the NDR at the Marriotts Way Permissive Path, Bell Farm Track (Horsford Restricted Byway No 5), A140 Cromer Road, C246 Buxton Road, Newman Road (private means of access) and C442 Middle Road.
- · Construction of bridges carrying the NDR over the Norwich to Sheringham railway line, C874 Plumstead Road and the A47 at Postwick.
- Construction of new culverts across the NDR including a combined culvert/bat tunnel beneath the NDR near Rackheath.
- · Construction of new highways linking the NDR with the existing highway network, including new roundabout junctions with the B1149 Holt Road, C874 Plumstead Road and on the Broadland Gate Development Link Road.
- · Provision of new drainage works in connection with the above highway works.
- Stopping up of private means of access and the creation of new private means of access to premises and farm land in the vicinity of
- Stopping up/diversion of existing footpaths, bridleways and restricted byways and the provision of new bridleways, cycle tracks and shared use footway/cycleways.
- The compulsory acquisition of land and rights.
- Improvements to the existing highway at the B1150 North Walsham Road/C249 Crostwick Lane/ C249 Rackheath Lane junction, the A1151 Wroxham Road/C258 Green Lane West junction and the C874 Plumstead Road through Thorpe End.
- The alteration, diversion and stopping up of lengths of existing highway and the making or amendment of Traffic Regulation Orders
- Such ancillary, incidental, and consequential provisions, permits or consents as are appropriate.

As well as seeking views on the detailed proposals for the NDR (e.g. alignment, junctions, design details and mitigation measures), the Applicant also seeks views on the principle of, and need for, the NDR, including potential alternatives, and the impacts of the NDR. The NDR is a development that requires Environmental Impact Assessment (EIA), the results of which will be reported in an Environmental Statement (ES) that will form part of the Proposed Application.

The documents, plans and maps showing the nature and location of the NDR, including preliminary environmental information, can be inspected free of charge between 15 July 2013 and 20 September 2013 at the locations below. These documents can also be viewed free of charge on Norfolk County Council's website: - www.norfolk.gov.uk/tfn. Electronic copies of the documents can be provided free of charge but for paper copies a charge of £10 for each drawing or £50 for each document will be made.

Responses in respect of the Proposed Application should be made by writing to Norwich Northern Distributor Road, Norfolk County Council, Martineau Lane, Norwich, NR1 2DH or e-mailing norwich.transport@norfolk.gov.uk. The deadline for receipt of responses is 20 September 2013. The Applicant may be required to make copies of responses available to the Secretary of State and the responses may be made public. The Applicant requests that responses state the grounds of the representation or comment, indicate who is making it and provide an address to which any correspondence relating to the representation or comment may be sent.

Mike Jackson – Director of Environment Transport and Development, County Hall, Norwich NR1 2DH

Library Details	Mon	Tue	Wed	Thu	Fri	Sat	Sun
Norwich Millennium Library - The Forum, Millennium Plain, Norwich, NR2 1AW	9am - 8pm	9am - 5pm	Closed				
Norwich Plumstead Road Library - Plumstead Road, Norwich, NR1 4JS	Closed	1pm - 7pm	10am - 1pm 2pm - 5pm	1pm - 7pm	10am - 1pm 2pm - 5pm	10am - 3:30pm	Closed
Norwich St Williams Way Library - Williams Loke, St Williams Way, Norwich, NR7 OAJ	10am - 1pm 2pm - 5pm	2pm - 8pm	Closed	10am - 1pm 2pm - 5pm	10am - 1pm 2pm - 5pm	10am - 1pm	Closed
Blofield Library - The Reading Room, Blofield, NR13 4RQ	2pm - 5pm	Closed	9am - 1pm 2pm - 5pm	Closed	9am - 1pm	9am - 1pm	Closed
Brundall Library - 90 The Street, Brundall, NR13 5LH	10am - 1pm	2pm - 7pm	Closed	10am - 1pm	2pm - 5pm	10am - 1pm	Closed
Costessey Library - Breckland Road, Costessey, Norwich, NR5 ORW	9am - 1pm 2pm - 5pm	2pm - 7:30pm	9am - 1pm 2pm - 5pm	Closed	9am - 1pm 2pm - 5pm	9am - 1pm	Closed
<b>Earlham Library</b> - Colman Road, Norwich, NR4 7HG	1pm - 5pm	10am - 5pm	10am - 5pm	10am - 7pm	10am - 5pm	10am - 5pm	Closed
<b>Hellesdon Library</b> - Woodview Road, Hellesdon, Norwich, NR6 5SR	10am - 1pm	10am - 1pm 2pm - 5pm	10am - 1pm 2pm - 5pm	10am - 1pm 2pm - 8pm	10am - 1pm 2pm - 5pm	10am -1pm	Closed
Mile Cross Library - Aylsham Road, Norwich, NR3 2RJ	Closed	2pm - 7:30pm	10am - 5:30pm	10am - 5:30pm	10am - 5:30pm	10am - 1pm	Closed
<b>Sprowston Library</b> - Recreation Ground Road, Sprowston, Norwich, NR7 8EW	Closed	9am - 1pm 2pm - 8pm	9am - 1pm 2pm - 5pm	9am - 1pm 2pm - 5pm	9am - 1pm 2pm - 5pm	10am - 4pm	Closed
<b>Taverham Library</b> - Sandy Lane, Taverham, Norwich, NR8 6JR	9am - 1pm 2pm - 5pm	9am - 1pm	2pm - 5pm	2pm - 8pm	9am - 1pm 2pm - 5pm	9am - 1pm	Closed
<b>West Earlham Library</b> - 17/18 Earlham West Centre, Norwich, NR5 8AD	Closed	9am - 1pm 2pm - 6pm	Closed	9am - 1pm 2pm - 6pm	Closed	9am - 1pm	Closed

Local Authority Offices	Mon	Tue	Wed	Thu	Fri	Sat	Sun
<b>Norfolk County Council</b> - County Hall, Martineau Lane, Norwich, NR1 2DH	8:45am - 5:30pm	8:45am - 5:30pm	8:45am - 5:30pm	8:45am - 5:30pm	8:45am - 5pm	Closed	Closed
<b>Broadland District Council</b> - Thorpe Lodge, 1 Yarmouth Road, Norwich, NR7 0DU	8:30am - 5pm	Closed	Closed				
<b>Broads Authority</b> - Yare House, 62-64 Thorpe Road, Norwich, NR1 1RY	9am - 5pm	Closed	Closed				
Norwich City Council - City Hall, St Peters Street, Norwich, NR2 1NH	8:45am - 5pm	8:45am - 5pm	1pm - 5pm	8:45am - 5pm	8:45am - 5pm	Closed	Closed
South Norfolk District Council - South Norfolk House, Swan Lane, Long Stratton, NR15 2XE	8:45am - 5pm	8:45am - 5pm	8:45am - 5pm	8:45am - 5pm	8:45am - 4:15pm	Closed	Closed

All venues above will be closed on Monday 26 August 2013





In the August issue

Carol Bundock: I'm 60 - but I don't feel old

Staycation: holidaying in sunny Hunny Wartime Yanks: life over here in their own words Win a luxury break at a country hotel

Subscribe today, call 08448 480846



# PUBLIC NOTICES AND TENDERS

Section 48 Planning Act 2008

Regulation 4 of The Infrastructure Planning (Applications: Prescribed Forms and Procedure)

Norfolk County Council at your service

Regulations 2009 Notice Publicising a Proposed Application for a Development Consent Order ("DCO") for the Norwich Northern Distributor Road ("NDR")

Notice is hereby given that Norfolk County Council of County Hall, Martineau Lane, Norwich NR1 2DH ("the Applicant") proposes to apply to the Secretary of State under Section 37 of the Planning Act 2008 for the above-mentioned DCO ("the Proposed

The proposed DCO will authorise:

- The construction of a primarily dual carriageway road, approximately 20.4km in length, from the A1067 Fakenham Road near Attlebridge to the A47 Trunk Road at Postwick.
- Construction of new roundabout junctions with the A1067 Fakenham Road, C262 Fir Covert Road, C261 Reepham Road, C282 Drayton Lane, B1150 North Walsham Road, A1151 Wroxham Road, C283 Salhouse Road, C874 Plumstead Road and the Broadland Cate Development Link Road together with a new roundabout junction on the NDR north of Norwich Airport.
- Construction of a grade separated junction with the A140 Cromer Road - i.e. involving a new bridge on the A140 Cromer Road linking roundabouts either side of the NDR and slip roads onto/off the NDR.
- Major reconfiguration of the existing junction with the A47 at Postwick, including stopping up of existing slips roads, provision of new slip roads and a new bridge over the A47.
- Construction of new bridges over the NDR, at the Marriotts Way Permissive Path, Bell Farm Track (Horsford Restricted Byway No 5), A140 Cromer Road, C246 Buxton Road, Newman Road (private means of access) and C442 Middle Road.
- Construction of bridges carrying the NDR over the Norwich to Sheringham railway line, C874 Plumstead Road and the A47 at Postwick.
- Construction of new culverts across the NDR including a combined culvert/bat tunnel beneath the NDR near Rackheath.
- Construction of new highways linking the NDR with the existing highway network, including new roundabout junctions with the B1149 Holt Road, C874 Plumstead Road and on the Broadland Gate Development Link Road.
- Provision of new drainage works in connection with the above highway works.
- Stopping up of private means of access and the creation of new private means of access to premises and farm land in the vicinity of
- Stopping up/diversion of existing footpaths, bridleways and restricted byways and the provision of new bridleways, cycle tracks and shared use footway/cycleways.
- The compulsory acquisition of land and rights.
- Improvements to the existing highway at the B1150 North Walsham Road/C249 Crostwick Lane/ C249 Rackheath Lane junction, the A1151 Wroxham Road/C258 Green Lane West junction and the C874 Plumstead Road through Thorpe End.
- The alteration, diversion and stopping up of lengths of existing highway and the making or amendment of Traffic Regulation Orders
- Such ancillary, incidental, and consequential provisions, permits or consents as are appropriate.

As well as seeking views on the detailed proposals for the NDR (e.g. alignment, junctions, design details and mitigation measures), the Applicant also seeks views on the principle of, and need for, the NDR, including potential alternatives, and the impacts of the NDR. The NDR is a development that requires Environmental Impact Assessment (EIA), the results of which will be reported in an Environmental Statement (ES) that will form part of the Proposed Application.

The documents, plans and maps showing the nature and location of the NDR, including preliminary environmental information, can be inspected free of charge between 15 July 2013 and 20 September 2013 at the locations below. These documents can also be viewed free of charge on Norfolk County Council's website: - www.norfolk.gov.uk/tfn. Electronic copies of the documents can be provided free of charge but for paper copies a charge of £10 for each drawing or £50 for each document will be made.

Responses in respect of the Proposed Application should be made by writing to Norwich Northern Distributor Road, Norfolk County Council, Martineau Lane, Norwich, NR1 2DH or e-mailing norwich transport@norfolk.gov.uk. The deadline for receipt of responses is 20 September 2013. The Applicant may be required to make copies of responses available to the Secretary of State and the responses may be made public. The Applicant requests that responses state the grounds of the representation or comment, indicate who is making it and provide an address to which any correspondence relating to the representation or comment may be sent.

Mike Jackson - Director of Environment Transport and Development, County Hall, Norwich NR1 2DH

	1100	Tue	Wed	Thu	Fri	Sat	Sun
brary Details	Mon		9am - 8pm	9am - 8pm	9am - 8pm	.9am - 5pm	Closed
orwich Millennium Library - The Forum, illennium Plain, Norwich, NR2 1AW	9am - 8pm	9am - 8pm	gaill - opin	Sum op.			Closed
orwich Plumstead Road Library - Plumstead Road,	Closed	1pm - 7pm	10am - 1pm 2pm - 5pm	1pm - 7pm	10am - 1pm 2pm - 5pm	10am - 3:30pm	
lorwich, NR1 4JS  Iorwich St Williams Way Library - Williams Loke,	10am - 1pm 2pm - 5pm	2pm - 8pm	Closed	10am - 1pm 2pm - 5pm	10am - 1pm 2pm - 5pm	10am - 1pm	Closed
st Williams Way, Norwich, NR7 OAJ		Closed	9am - 1pm	Closed	9am - 1pm	9am - 1pm	Closed
Blofield Library - The Reading Room, Blofield,	2pm - 5pm	Closed	2pm - 5pm		Sept 1		Classic
NR13 4RQ	10am - 1pm	2pm - 7pm	Closed	10am - 1pm	2pm - 5pm	10am - 1pm	Closed
Brundall Library - 90 The Street, Brundall, NR13 5LH		The same of the sa			9am - 1pm	9am - 1pm	Closed
Costessey Library - Breckland Road, Costessey,	9am - 1pm 2pm - 5pm	2pm - 7:30pm	9am - 1pm 2pm - 5pm	Closed	2pm - 5pm	Jan Ipin	201 201 AVE
Norwich, NR5 0RW	1pm - 5pm	10am - 5pm	10am - 5pm	10am - 7pm	10am - 5pm	10am - 5pm	Closed
<b>Earlham Library</b> - Colman Road, Norwich, NR4 7HG	ipini - Spiri			Sand State of the	ME CE	40am Ann	Closed
Hellesdon Library - Woodview Road, Hellesdon,	10am - 1pm	10am - 1pm 2pm - 5pm	10am - 1pm 2pm - 5pm	10am - 1pm 2pm - 8pm	10am - 1pm 2pm - 5pm	10am -1pm	Closed
Norwich, NR6 5SR	Olerand	2pm - 7:30pm	10am - 5:30pm	10am - 5:30pm	10am - 5:30pm	10am - 1pm	Closed
Mile Cross Library - Aylsham Road, Norwich,	Closed	2pm - 7.50pm	2 - 2 - 3 MAI MAG 124	5 50 15	eigs 18 1		Closed
NR3 2RJ  Sprowston Library - Recreation Ground Road,	Closed	9am - 1pm 2pm - 8pm	9am - 1pm 2pm - 5pm	9am - 1pm 2pm - 5pm	9am - 1pm 2pm - 5pm	10am - 4pm	Closed
Sprowston, Norwich, NR7 8EW	Onne dom	9am - 1pm	2pm - 5pm	2pm - 8pm	9am - 1pm	9am - 1pm .	Closed
Taverham Library - Sandy Lane, Taverham, Norwich,	9am - 1pm 2pm - 5pm	Jain - Ipin			2pm - 5pm		Classes
NR8 6JR  West Earlham Library - 17/18 Earlham West Centre, Norwich, NR5 8AD	Closed	9am - 1pm 2pm - 6pm	Closed	9am - 1pm 2pm - 6pm	Closed	9am - 1pm	Closed

		Tree	Wed	Thu	Fri	Sat	Sun
ocal Authority Offices	Mon	Tue		150 SHS 1.0	8:45am - 5pm	Closed	Closed
Norfolk County Council - County Hall,	8:45am - 5:30pm	8:45am - 5:30pm	8:45am - 5:30pm	8:45am - 5:30pm	8:45am - 5pm	Ciosca	TEN MUTETINE
Martineau Lane, Norwich, NR1 2DH	Maria Summar	Tana Fam	8:30am - 5pm	8:30am - 5pm	8:30am - 5pm	Closed	Closed
Broadland District Council - Thorpe Lodge,	8:30am - 5pm	8:30am - 5pm	8:50dili - 5pili	O.Sourii Spiri			A STATE OF
1 Yarmouth Road, Norwich, NR7 0DU	Ocean From	And the second second second	9am - 5pm	9am - 5pm	9am - 5pm	Closed	Closed
Broads Authority - Yare House, 62-64 Thorpe Road,	9am - 5pm	9am - 5pm	9aili - Spiii	Julii Spiri	Turne (this is a see o	hallma lamba	LA TH-HERAL
Norwich, NR1 1RY	To leave the same of			8:45am - 5pm	8:45am - 5pm	Closed	Closed
Norwich City Council - City Hall, St Peters Street,	8:45am - 5pm	8:45am - 5pm	1pm - 5pm	8:45am - 5pm	0.45am Spin		TO UT THE PLANT
Norwich, NR2 1NH				8:45am - 5pm	8:45am - 4:15pm	Closed	Closed
South Norfolk District Council - South Norfolk House, Swan Lane, Long Stratton, NR15 2XE	8:45am - 5pm	:45am - 5pm 8:45am - 5pm	8:45am - 5pm	8:45am - 5pm	6.43a111 4.13p111		Sing Asign

All venues above will be closed on Monday 26 August 2013

EAST ANGLIA'S BEST-SELLING MAGAZINE

In the August issue

Carol Bundock: I'm 60 - but I don't feel old

Staycation: holidaying in sunny Hunny
Wartime Yanks: life over here in their own words
Win a luxury break at a country hotel

Subscribe today, call 08448 480846

ONLY £1.75

NOW you can catch up with all your favourite features at.



**EASTERN DAILY PRESS** | FRIDAY, JULY 19, 2013 69

# **PUBLIC NOTICES AND TENDERS**

Section 48 Planning Act 2008

Regulation 4 of The Infrastructure Planning (Applications: Prescribed Forms and Procedure) **Regulations 2009** 



Notice Publicising a Proposed Application for a Development Consent Order ("DCO") for the Norwich Northern Distributor Road ("NDR")

Notice is hereby given that Norfolk County Council of County Hall, Martineau Lane, Norwich NR1 2DH ("the Applicant") proposes to apply to the Secretary of State under Section 37 of the Planning Act 2008 for the above-mentioned DCO ("the Proposed Application").

The proposed DCO will authorise:

- The construction of a primarily dual carriageway road, approximately 20.4km in length, from the A1067 Fakenham Road near Attlebridge to the A47 Trunk Road at Postwick.
- Construction of new roundabout junctions with the A1067 Fakenham Road, C262 Fir Covert Road, C261 Reepham Road, C282 Drayton Lane, B1150 North Walsham Road, A1151 Wroxham Road, C283 Salhouse Road, C874 Plumstead Road and the Broadland Gate Development Link Road together with a new roundabout junction on the NDR north of Norwich Airport.
- Construction of a grade separated junction with the A140 Cromer Road - i.e. involving a new bridge on the A140 Cromer Road linking roundabouts either side of the NDR and slip roads onto/off the NDR.
- Major reconfiguration of the existing junction with the A47 at Postwick, including stopping up of existing slips roads, provision of new slip roads and a new bridge over the A47.
- · Construction of new bridges over the NDR, at the Marriotts Way Permissive Path, Bell Farm Track (Horsford Restricted Byway No 5), A140 Cromer Road, C246 Buxton Road, Newman Road (private means of access) and C442 Middle Road.
- Construction of bridges carrying the NDR over the Norwich to Sheringham railway line, C874 Plumstead Road and the A47 at Postwick.
- Construction of new culverts across the NDR including a combined culvert/bat tunnel beneath the NDR near Rackheath.
- · Construction of new highways linking the NDR with the existing highway network, including new roundabout junctions with the B1149 Holt Road, C874 Plumstead Road and on the Broadland Gate Development Link Road.
- Provision of new drainage works in connection with the above highway works.
- Stopping up of private means of access and the creation of new private means of access to premises and farm land in the vicinity of the route
- · Stopping up/diversion of existing footpaths, bridleways and restricted byways and the provision of new bridleways, cycle tracks and shared use footway/cycleways.
- The compulsory acquisition of land and rights.
- Improvements to the existing highway at the B1150 North Walsham Road/C249 Crostwick Lane/ C249 Rackheath Lane junction, the A1151 Wroxham Road/C258 Green Lane West junction and the C874 Plumstead Road through Thorpe End.
- · The alteration, diversion and stopping up of lengths of existing highway and the making or amendment of Traffic Regulation Orders
- Such ancillary, incidental, and consequential provisions, permits or consents as are appropriate.

As well as seeking views on the detailed proposals for the NDR (e.g. alignment, junctions, design details and mitigation measures), the Applicant also seeks views on the principle of, and need for, the NDR, including potential alternatives, and the impacts of the NDR. The NDR is a development that requires Environmental Impact Assessment (EIA), the results of which will be reported in an Environmental Statement (ES) that will form part of the Proposed Application.

The documents, plans and maps showing the nature and location of the NDR, including preliminary environmental information, can be inspected free of charge between 15 July 2013 and 20 September 2013 at the locations below. These documents can also be viewed free of charge on Norfolk County Council's website: - www.norfolk.gov.uk/tfn. Electronic copies of the documents can be provided free of charge but for paper copies a charge of £10 for each drawing or £50 for each document will be made.

Responses in respect of the Proposed Application should be made by writing to Norwich Northern Distributor Road, Norfolk County Council, Martineau Lane, Norwich, NR1 2DH or e-mailing norwich.transport@norfolk.gov.uk. The deadline for receipt of responses is 20 September 2013. The Applicant may be required to make copies of responses available to the Secretary of State and the responses may be made public. The Applicant requests that responses state the grounds of the representation or comment, indicate who is making it and provide an address to which any correspondence relating to the representation or comment may be sent.

Mike Jackson - Director of Environment Transport and Development, County Hall, Norwich NR1 2DH 19 July 2013

Library Details	Mon	Tue	Wed	Thu	Fri	Sat	Sun
Norwich Millennium Library - The Forum, Millennium Plain, Norwich, NR2 1AW	9am - 8pm	9am - 5pm	Closed				
Norwich Plumstead Road Library - Plumstead Road, Norwich, NR1 4JS	Closed	1pm - 7pm	10am - 1pm 2pm - 5pm	1pm - 7pm	10am - 1pm 2pm - 5pm	10am - 3:30pm	Closed
Norwich St Williams Way Library - Williams Loke, St Williams Way, Norwich, NR7 0AJ	10am - 1pm 2pm - 5pm	2pm - 8pm	Closed	10am - 1pm 2pm - 5pm	10am - 1pm 2pm - 5pm	10am - 1pm	Closed
<b>Blofield Library</b> - The Reading Room, Blofield, NR13 4RQ	2pm - 5pm	Closed	9am - 1pm 2pm - 5pm	Closed	9am - 1pm	9am - 1pm	Closed
<b>Brundall Library</b> - 90 The Street, Brundall, NR13 5LH	10am - 1pm	2pm - 7pm	Closed	10am - 1pm	2pm - 5pm	10am - 1pm	Closed
Costessey Library - Breckland Road, Costessey, Norwich, NR5 ORW	9am - 1pm 2pm - 5pm	2pm - 7:30pm	9am - 1pm 2pm - 5pm	Closed	9am - 1pm 2pm - 5pm	9am - 1pm	Closed
<b>Earlham Library</b> - Colman Road, Norwich, NR4 7HG	1pm - 5pm	10am - 5pm	10am - 5pm	10am - 7pm	10am - 5pm	10am - 5pm	Closed
<b>Hellesdon Library</b> - Woodview Road, Hellesdon, Norwich, NR6 5SR	10am - 1pm	10am - 1pm 2pm - 5pm	10am - 1pm 2pm - 5pm	10am - 1pm 2pm - 8pm	10am - 1pm 2pm - 5pm	10am -1pm	Closed
Mile Cross Library - Aylsham Road, Norwich, NR3 2RJ	Closed	2pm - 7:30pm	10am - 5:30pm	10am - 5:30pm	10am - 5:30pm	10am - 1pm	Closed
Sprowston Library - Recreation Ground Road, Sprowston, Norwich, NR7 8EW	Closed	9am - 1pm 2pm - 8pm	9am - 1pm 2pm - 5pm	9am - 1pm 2pm - 5pm	9am - 1pm 2pm - 5pm	10am - 4pm	Closed
<b>Taverham Library</b> - Sandy Lane, Taverham, Norwich, NR8 6JR	9am - 1pm 2pm - 5pm	9am - 1pm	2pm - 5pm	2pm - 8pm	9am - 1pm 2pm - 5pm	9am - 1pm	Closed
West Earlham Library - 17/18 Earlham West Centre, Norwich, NR5 8AD	Closed	9am - 1pm 2pm - 6pm	Closed	9am - 1pm 2pm - 6pm	Closed	9am - 1pm	Closed

Local Authority Offices	Mon	Tue	Wed	Thu	Fri	Sat	Sun
Norfolk County Council - County Hall, Martineau Lane, Norwich, NR1 2DH	8:45am - 5:30pm	8:45am - 5:30pm	8:45am - 5:30pm	8:45am - 5:30pm	8:45am - 5pm	Closed	Closed
<b>Broadland District Council</b> - Thorpe Lodge, 1 Yarmouth Road, Norwich, NR7 ODU	8:30am - 5pm	Closed	Closed				
<b>Broads Authority</b> - Yare House, 62-64 Thorpe Road, Norwich, NR1 1RY	9am - 5pm	Closed	Closed				
Norwich City Council - City Hall, St Peters Street, Norwich, NR2 1NH	8:45am - 5pm	8:45am - 5pm	1pm - 5pm	8:45am - 5pm	8:45am - 5pm	Closed	Closed
South Norfolk District Council - South Norfolk House, Swan Lane, Long Stratton, NR15 2XE	8:45am - 5pm	8:45am - 5pm	8:45am - 5pm	8:45am - 5pm	8:45am - 4:15pm	Closed	Closed

All venues above will be closed on Monday 26 August 2013





### In the August issue

Carol Bundock: I'm 60 - but I don't feel old

Carlo Buildock, Thi bo - but I don't leer old Staycation: holidaying in sunny Hunny Wartime Yanks: life over here in their own words Win a luxury break at a country hotel

Subscribe today, call 08448 480846



ONLY £1.75

# Section 48 Planning Act 2008

Regulation 4 of The Infrastructure Planning (Applications: Prescribed Forms and Procedure)
Regulations 2009

Norfolk County Council at your service

Notice Publicising a Proposed Application for a Development Consent Order ("DCO") for the Norwich Northern Distributor Road ("NDR")

Notice is hereby given that Norfolk County Council of County Hall, Martineau Lane, Norwich NR1 2DH ("the Applicant") proposes to apply to the Secretary of State under Section 37 of the Planning Act 2008 for the above-mentioned DCO ("the Proposed Application").

The proposed DCO will authorise:

- The construction of a primarily dual carriageway road, approximately 20.4km in length, from the A1067 Fakenham Road near Attlebridge to the A47 Trunk Road at Postwick.
- Construction of new roundabout junctions with the A1067 Fakenham Road, C262 Fir Covert Road, C261 Reepham Road, C282 Drayton Lane, B1150 North Walsham Road, A1151 Wroxham Road, C283 Salhouse Road, C874 Plumstead Road and the Broadland Gate Development Link Road together with a new roundabout junction on the NDR north of Norwich Airport.
- Construction of a grade separated junction with the A140 Cromer Road – i.e. involving a new bridge on the A140 Cromer Road linking roundabouts either side of the NDR and slip roads onto/off the NDR.
- Major reconfiguration of the existing junction with the A47 at Postwick, including stopping up of existing slips roads, provision of new slip roads and a new bridge over the A47.
- Construction of new bridges over the NDR, at the Marriotts Way Permissive Path, Bell Farm Track (Horsford Restricted Byway No 5), A140 Cromer Road, C246 Buxton Road, Newman Road (private means of access) and C442 Middle Road.
- Construction of bridges carrying the NDR over the Norwich to Sheringham railway line, C874 Plumstead Road and the A47 at Postwick.
- Construction of new culverts across the NDR including a combined culvert/bat tunnel beneath the NDR near Rackheath.
- Construction of new highways linking the NDR with the existing highway network, including new roundabout junctions with the B1149 Holt Road, C874 Plumstead Road and on the Broadland Gate Development Link Road.
- Provision of new drainage works in connection with the above highway works.
- Stopping up of private means of access and the creation of new private means of access to premises and farm land in the vicinity of the route.
- Stopping up/diversion of existing footpaths, bridleways and restricted byways and the provision of new bridleways, cycle tracks and shared use footway/cycleways.
- The compulsory acquisition of land and rights.
- Improvements to the existing highway at the B1150 North Walsham Road/C249 Crostwick Lane/ C249 Rackheath Lane junction, the A1151 Wroxham Road/C258 Green Lane West junction and the C874 Plumstead Road through Thorpe End.
- The alteration, diversion and stopping up of lengths of existing highway and the making or amendment of Traffic Regulation Orders
- Such ancillary, incidental, and consequential provisions, permits or consents as are appropriate.

As well as seeking views on the detailed proposals for the NDR (e.g. alignment, junctions, design details and mitigation measures), the Applicant also seeks views on the principle of, and need for, the NDR, including potential alternatives, and the impacts of the NDR. The NDR is a development that requires Environmental Impact Assessment (EIA), the results of which will be reported in an Environmental Statement (ES) that will form part of the Proposed Application.

The documents, plans and maps showing the nature and location of the NDR, including preliminary environmental information, can be inspected free of charge between 15 July 2013 and 20 September 2013 at the locations below. These documents can also be viewed free of charge on Norfolk County Council's website: - www.norfolk.gov.uk/tfn. Electronic copies of the documents can be provided free of charge but for paper copies a charge of £10 for each drawing or £50 for each document will be made.

Responses in respect of the Proposed Application should be made by writing to Norwich Northern Distributor Road, Norfolk County Council, Martineau Lane, Norwich, NR1 2DH or e-mailing norwich.transport@norfolk.gov.uk. The deadline for receipt of responses is 20 September 2013. The Applicant may be required to make copies of responses available to the Secretary of State and the responses may be made public. The Applicant requests that responses state the grounds of the representation or comment, indicate who is making it and provide an address to which any correspondence relating to the representation or comment may be sent.

Mike Jackson – Director of Environment Transport and Development, County Hall, Norwich NR1 2DH

Library Details	Mon	Tue .	Wed	Thu	Fri	Sat	Sun
Norwich Millennium Library - The Forum, Millennium Plain, Norwich, NR2 1AW	9am - 8pm	9am - 5pm	Closed				
Norwich Plumstead Road Library - Plumstead Road, Norwich, NR1 4JS	Closed	1pm - 7pm	10am - 1pm 2pm - 5pm	1pm - 7pm	10am - 1pm 2pm - 5pm	10am - 3:30pm	Closed
Iorwich St Williams Way Library - Williams Loke, it Williams Way, Norwich, NR7 OAJ	10am - 1pm 2pm - 5pm	2pm - 8pm	Closed	10am - 1pm 2pm - 5pm	10am - 1pm 2pm - 5pm	10am - 1pm	Closed
Blofield Library - The Reading Room, Blofield, NR13 4RQ	2pm - 5pm	Closed	9am - 1pm 2pm - 5pm	Closed	9am - 1pm	9am - 1pm	Closed
Brundall Library - 90 The Street, Brundall, NR13 5LH	10am - 1pm	2pm - 7pm	Closed	10am - 1pm	2pm - 5pm	10am - 1pm	Closed
Costessey Library - Breckland Road, Costessey, Norwich, NR5 ORW	9am - 1pm 2pm - 5pm	2pm - 7:30pm	9am - 1pm 2pm - 5pm	Closed	9am - 1pm 2pm - 5pm	9am - 1pm	Closed
<b>Earlham Library</b> - Colman Road, Norwich, NR4 7HG	1pm - 5pm	10am - 5pm	10am - 5pm	10am - 7pm	10am - 5pm	10am - 5pm	Closed
Hellesdon Library - Woodview Road, Hellesdon, Norwich, NR6 5SR	10am - 1pm	10am - 1pm 2pm - 5pm	10am - 1pm 2pm - 5pm	10am - 1pm 2pm - 8pm	10am - 1pm 2pm - 5pm	10am -1pm	Closed
Mile Cross Library - Aylsham Road, Norwich, NR3 2RJ	Closed	2pm - 7:30pm	10am - 5:30pm	10am - 5:30pm	10am - 5:30pm	10am - 1pm	Closed
Sprowston Library - Recreation Ground Road, Sprowston, Norwich, NR7 8EW	Closed	9am - 1pm 2pm - 8pm	9am - 1pm 2pm - 5pm	9am - 1pm 2pm - 5pm	9am - 1pm 2pm - 5pm	10am - 4pm	Closed
Taverham Library - Sandy Lane, Taverham, Norwich, NR8 6JR	9am - 1pm 2pm - 5pm	9am - 1pm	2pm - 5pm	2pm - 8pm	9am - 1pm 2pm - 5pm	9am - 1pm	Closed
West Earlham Library - 17/18 Earlham West Centre, Norwich, NR5 8AD	Closed	9am - 1pm 2pm - 6pm	Closed	9am - 1pm 2pm - 6pm	Closed	9am - 1pm	Closed

Local Authority Offices	Mon	Tue	Wed	Thu	Fri	Sat	Sun
Norfolk County Council - County Hall, Martineau Lane, Norwich, NR1 2DH	8:45am - 5:30pm	8:45am - 5:30pm	8:45am - 5:30pm	8:45am - 5:30pm	8:45am - 5pm	Closed	Closed
Broadland District Council - Thorpe Lodge, 1 Yarmouth Road, Norwich, NR7 0DU	8:30am - 5pm	Closed	Closed				
Broads Authority - Yare House, 62-64 Thorpe Road, Norwich, NR1 1RY	9am - 5pm	Closed	Closed				
Norwich City Council - City Hall, St Peters Street, Norwich, NR2 1NH	8:45am - 5pm	8:45am - 5pm	1pm - 5pm	8:45am - 5pm	8:45am - 5pm	Closed	Closed
South Norfolk District Council - South Norfolk House, Swan Lane, Long Stratton, NR15 2XE	8:45am - 5pm	8:45am - 5pm	8:45am - 5pm	8:45am - 5pm	8:45am - 4:15pm	Closed	Closed

All venues above will be closed on Monday 26 August 2013



Find a new job in Norfolk today

Look local first at jobs

jobs 24.co.uk

### **Section 48 Planning Act 2008**

# **Regulation 4 of The Infrastructure Planning (Applications: Prescribed Forms and Procedure) Regulations 2009**



### Notice Publicising a Proposed Application for a Development Consent Order ("DCO") for the Norwich Northern Distributor Road ("NDR")

Notice is hereby given that Norfolk County Council of County Hall, Martineau Lane, Norwich NR1 2DH ("the Applicant") proposes to apply to the Secretary of State under Section 37 of the Planning Act 2008 for the above-mentioned DCO ("the Proposed Application").

The proposed DCO will authorise:

- The construction of a primarily dual carriageway road, approximately 20.4km in length, from the A1067 Fakenham Road near Attlebridge to the A47 Trunk Road at Postwick
- Construction of new roundabout junctions with the A1067 Fakenham Road, C262 Fir Covert Road, C261 Reepham Road, C282 Drayton Lane, B1150 North Walsham Road, A1151 Wroxham Road, C283 Salhouse Road, C874 Plumstead Road and the Broadland Gate Development Link Road together with a new roundabout junction on the NDR north of Norwich Airport.
- Construction of a grade separated junction with the A140 Cromer Road - i.e. involving a new bridge on the A140 Cromer Road linking roundabouts either side of the NDR and slip roads onto/off the NDR.
- Major reconfiguration of the existing junction with the A47 at Postwick, including stopping up of existing slips roads, provision of new slip roads and a new bridge over the A47.
- Construction of new bridges over the NDR at the Marriotts Way Permissive Path, Bell Farm Track (Horsford Restricted Byway No 5), A140 Cromer Road, C246 Buxton Road, Newman Road (private means of access) and C442 Middle Road.
- Construction of bridges carrying the NDR over the Norwich to Sheringham railway line, C874 Plumstead Road and the A47 at Postwick.
- · Construction of new culverts across the NDR including a combined culvert/bat tunnel beneath the NDR near Rackheath.
- Construction of new highways linking the NDR with the existing highway network, including new roundabout junctions with the B1149 Holt Road, C874 Plumstead Road and on the Broadland Gate Development Link Road.
- Provision of new drainage works in connection with the above highway works.
- · Stopping up of private means of access and the creation of new private means of access to premises and farm land in the vicinity of the route.
- · Stopping up/diversion of existing footpaths, bridleways and restricted byways and the provision of new bridleways, cycle tracks and shared use footway/cycleways.
- · The compulsory acquisition of land and rights.
- Improvements to the existing highway at the B1150 North Walsham Road/C249 Crostwick Lane/ C249 Rackheath Lane junction, the A1151 Wroxham Road/C258 Green Lane West junction and the C874 Plumstead Road through Thorpe End.
- The alteration, diversion and stopping up of lengths of existing highway and the making or amendment of Traffic Regulation Orders
- Such ancillary, incidental, and consequential provisions, permits or consents as are appropriate.

As well as seeking views on the detailed proposals for the NDR (e.g. alignment, junctions, design details and mitigation measures), the Applicant also seeks views on the principle of, and need for, the NDR, including potential alternatives, and the impacts of the NDR. The NDR is a development that requires Environmental Impact Assessment (EIA), the results of which will be reported in an Environmental Statement (ES) that will form part of the Proposed Application.

The documents, plans and maps showing the nature and location of the NDR, including preliminary environmental information, can be inspected free of charge between 15 July 2013 and 20 September 2013 at the locations below. These documents can also be viewed free of charge on Norfolk County Council's website: - www.norfolk.gov.uk/tfn. Electronic copies of the documents can be provided free of charge but for paper copies a charge of £10 for each drawing or £50 for each document will be made.

Responses in respect of the Proposed Application should be made by writing to Norwich Northern Distributor Road, Norfolk County Council, Martineau Lane, Norwich, NR1 2DH or e-mailing norwich transport@norfolk.gov.uk. The deadline for receipt of responses is 20 September 2013. The Applicant may be required to make copies of responses available to the Secretary of State and the responses may be made public. The Applicant requests that responses state the grounds of the representation or comment, indicate who is making it and provide an address to which any correspondence relating to the representation or comment may be sent.

Mike Jackson - Director of Environment Transport and Development, County Hall, Norwich NR1 2DH 12 July 2013

Library Details	Mon	Tue	Wed	Thu	Fri	Sat	Sun
Norwich Millennium Library - The Forum, Millennium Plain, Norwich, NR2 1AW	9am - 8pm	9am - 5pm	Closed				
Norwich Plumstead Road Library - Plumstead Road, Norwich, NR1 4JS	Closed	1pm - 7pm	10am - 1pm 2pm - 5pm	1pm - 7pm	10am - 1pm 2pm - 5pm	10am - 3:30pm	Closed
Norwich St Williams Way Library - Williams Loke, St Williams Way, Norwich, NR7 0AJ	10am - 1pm 2pm - 5pm	2pm - 8pm	Closed	10am - 1pm 2pm - 5pm	10am - 1pm 2pm - 5pm	10am - 1pm	Closed
Blofield Library - The Reading Room, Blofield, NR13 4RQ	2pm - 5pm	Closed	9am - 1pm 2pm - 5pm	Closed	9am - 1pm	9am - 1pm	Closed
Brundall Library - 90 The Street, Brundall, NR13 5LH	10am - 1pm	2pm - 7pm	Closed	10am - 1pm	2pm - 5pm	10am - 1pm	Closed
Costessey Library - Breckland Road, Costessey, Norwich, NR5 ORW	9am - 1pm 2pm - 5pm	2pm - 7:30pm	9am - 1pm 2pm - 5pm	Closed	9am - 1pm 2pm - 5pm	9am - 1pm	Closed
Earlham Library - Colman Road, Norwich, NR4 7HG	1pm - 5pm	10am - 5pm	10am - 5pm	10am - 7pm	10am - 5pm	10am - 5pm	Closed
<b>Hellesdon Library</b> - Woodview Road, Hellesdon, Norwich, NR6 5SR	10am - 1pm	10am - 1pm 2pm - 5pm	10am - 1pm 2pm - 5pm	10am - 1pm 2pm - 8pm	10am - 1pm 2pm - 5pm	10am -1pm	Closed
Mile Cross Library - Aylsham Road, Norwich, NR3 2RJ	Closed	2pm - 7:30pm	10am - 5:30pm	10am - 5:30pm	10am - 5:30pm	10am - 1pm	Closed
Sprowston Library - Recreation Ground Road, Sprowston, Norwich, NR7 8EW	Closed	9am - 1pm 2pm - 8pm	9am - 1pm 2pm - 5pm	9am - 1pm 2pm - 5pm	9am - 1pm 2pm - 5pm	10am - 4pm	Closed
<b>Taverham Library</b> - Sandy Lane, Taverham, Norwich, NR8 6JR	9am - 1pm 2pm - 5pm	9am - 1pm	2pm - 5pm	2pm - 8pm	9am - 1pm 2pm - 5pm	9am - 1pm	Closed
West Earlham Library - 17/18 Earlham West Centre, Norwich, NR5 8AD	Closed	9am - 1pm 2pm - 6pm	Closed	9am - 1pm 2pm - 6pm	Closed	9am - 1pm	Closed

Local Authority Offices	Mon	Tue	Wed	Thu	Fri	Sat	Sun
Norfolk County Council - County Hall, Martineau Lane, Norwich, NR1 2DH	8:45am - 5:30pm	8:45am - 5:30pm	8:45am - 5:30pm	8:45am - 5:30pm	8:45am - 5pm	Closed	Closed
<b>Broadland District Council</b> - Thorpe Lodge, 1 Yarmouth Road, Norwich, NR7 0DU	8:30am - 5pm	Closed	Closed				
<b>Broads Authority</b> - Yare House, 62-64 Thorpe Road, Norwich, NR1 1RY	9am - 5pm	Closed	Closed				
Norwich City Council - City Hall, St Peters Street, Norwich, NR2 1NH	8:45am - 5pm	8:45am - 5pm	1pm - 5pm	8:45am - 5pm	8:45am - 5pm	Closed	Closed
South Norfolk District Council - South Norfolk House, Swan Lane, Long Stratton, NR15 2XE	8:45am - 5pm	8:45am - 5pm	8:45am - 5pm	8:45am - 5pm	8:45am - 4:15pm	Closed	Closed

All venues above will be closed on Monday 26 August 2013



# Find a new job in Norfolk today

Look local first at jobs 24.co.uk



Section 48 Planning Act 2008

Regulation 4 of The Infrastructure Planning (Applications: Prescribed Forms and Procedure)
Regulations 2009



Notice Publicising a Proposed Application for a Development Consent Order ("DCO") for the Norwich Northern Distributor Road ("NDR")

Notice is hereby given that Norfolk County Council of County Hall, Martineau Lane, Norwich NR1 2DH ("the Applicant") proposes to apply to the Secretary of State under Section 37 of the Planning Act 2008 for the above-mentioned DCO ("the Proposed Application").

The proposed DCO will authorise:

- The construction of a primarily dual carriageway road, approximately 20.4km in length, from the A1067 Fakenham Road near Attlebridge to the A47 Trunk Road at Postwick.
- Construction of new roundabout junctions with the A1067 Fakenham Road, C262 Fir Covert Road, C261 Reepham Road, C282 Drayton Lane, B1150 North Walsham Road, A1151 Wroxham Road, C283 Salhouse Road, C874 Plumstead Road and the Broadland Gate Development Link Road together with a new roundabout junction on the NDR north of Norwich Airport.
- Construction of a grade separated junction with the A140 Cromer Road – i.e. involving a new bridge on the A140 Cromer Road linking roundabouts either side of the NDR and slip roads onto/off the NDR.
- Major reconfiguration of the existing junction with the A47 at Postwick, including stopping up of existing slips roads, provision of new slip roads and a new bridge over the A47.
- Construction of new bridges over the NDR, at the Marriotts Way Permissive Path, Bell Farm Track (Horsford Restricted Byway No 5), A140 Cromer Road, C246 Buxton Road, Newman Road (private means of access) and C442 Middle Road.
- Construction of bridges carrying the NDR over the Norwich to Sheringham railway line, C874 Plumstead Road and the A47 at Postwick.
- Construction of new culverts across the NDR including a combined culvert/bat tunnel beneath the NDR near Rackheath.
- Construction of new highways linking the NDR with the existing highway network, including new roundabout junctions with the B1149 Holt Road, C874 Plumstead Road and on the Broadland Gate Development Link Road.
- Provision of new drainage works in connection with the above highway works.
- Stopping up of private means of access and the creation of new private means of access to premises and farm land in the vicinity of the route.
- Stopping up/diversion of existing footpaths, bridleways and restricted byways and the provision of new bridleways, cycle tracks and shared use footway/cycleways.
- The compulsory acquisition of land and rights.
- Improvements to the existing highway at the B1150 North Walsham Road/C249 Crostwick Lane/ C249 Rackheath Lane junction, the A1151 Wroxham Road/C258 Green Lane West junction and the C874 Plumstead Road through Thorpe End.
- The alteration, diversion and stopping up of lengths of existing highway and the making or amendment of Traffic Regulation Orders
- Such ancillary, incidental, and consequential provisions, permits or consents as are appropriate.

As well as seeking views on the detailed proposals for the NDR (e.g. alignment, junctions, design details and mitigation measures), the Applicant also seeks views on the principle of, and need for, the NDR, including potential alternatives, and the impacts of the NDR. The NDR is a development that requires Environmental Impact Assessment (EIA), the results of which will be reported in an Environmental Statement (ES) that will form part of the Proposed Application.

The documents, plans and maps showing the nature and location of the NDR, including preliminary environmental information, can be inspected free of charge between 15 July 2013 and 20 September 2013 at the locations below. These documents can also be viewed free of charge on Norfolk County Council's website: - www.norfolk.gov.uk/tfn. Electronic copies of the documents can be provided free of charge but for paper copies a charge of £10 for each drawing or £50 for each document will be made.

Responses in respect of the Proposed Application should be made by writing to Norwich Northern Distributor Road, Norfolk County Council, Martineau Lane, Norwich, NR1 2DH or e-mailing norwich transport@norfolk.gov.uk. The deadline for receipt of responses is 20 September 2013. The Applicant may be required to make copies of responses available to the Secretary of State and the responses may be made public. The Applicant requests that responses state the grounds of the representation or comment, indicate who is making it and provide an address to which any correspondence relating to the representation or comment may be sent.

Mike Jackson – Director of Environment Transport and Development, County Hall, Norwich NR1 2DH 19 July 2013

Library Details	Mon	Tue	Wed	Thu	Fri	Sat	Sun
Norwich Millennium Library - The Forum, Millennium Plain, Norwich, NR2 1AW	9am - 8pm	9am - 5pm	Closed				
Norwich Plumstead Road Library - Plumstead Road, Norwich, NR1 4JS	Closed .	1pm - 7pm	10am - 1pm 2pm - 5pm	1pm - 7pm	10am - 1pm 2pm - 5pm	10am - 3:30pm	Closed
Norwich St Williams Way Library - Williams Loke, St Williams Way, Norwich, NR7 OAJ	10am - 1pm 2pm - 5pm	2pm - 8pm	Closed	10am - 1pm 2pm - 5pm	10am - 1pm 2pm - 5pm	10am - 1pm	Closed
Blofield Library - The Reading Room, Blofield, 'NR13 4RQ	2pm - 5pm	Closed	9am - 1pm 2pm - 5pm	Closed	9am - 1pm	9am - 1pm	Closed
Brundall Library - 90 The Street, Brundall, NR13 5LH	10am - 1pm	2pm - 7pm	Closed	10am - 1pm	2pm - 5pm	10am - 1pm	Closed
Costessey Library - Breckland Road, Costessey, Norwich, NRS ORW	9am - 1pm 2pm - 5pm	2pm - 7:30pm	9am - 1pm 2pm - 5pm	Closed	9am - 1pm 2pm - 5pm	9am - 1pm	Closed
<b>Earlham Library</b> - Colman Road, Norwich, NR4 7HG	1pm - 5pm	- 10am - 5pm	10am - 5pm	10am - 7pm	10am - 5pm	10am - 5pm	Closed
Hellesdon Library - Woodview Road, Hellesdon; Norwich, NR6 5SR	10am - 1pm	10am - 1pm 2pm - 5pm	10am - 1pm 2pm - 5pm	10am - 1pm 2pm - 8pm	10am - 1pm 2pm - 5pm	10am -1pm	Closed
<b>Mile Cross Library</b> - Aylsham Road, Norwich, NR3 2RJ	Closed	2pm - 7:30pm	10am - 5:30pm	10am - 5:30pm	10am - 5:30pm	10am - 1pm	Closed
Sprowston Library - Recreation Ground Road, Sprowston, Norwich, NR7 8EW	Closed	9am - 1pm 2pm - 8pm	9am - 1pm 2pm - 5pm	9am - 1pm 2pm - 5pm	9am - 1pm 2pm - 5pm	10am - 4pm	Closed
<b>Taverham Library</b> - Sandy Lane, Taverham, Norwich, NR8 6JR	9am - 1pm 2pm - 5pm	9am - 1pm	2pm - 5pm	2pm - 8pm	9am - 1pm 2pm - 5pm	9am - 1pm	Closed
West Earlham Library - 17/18 Earlham West Centre, Norwich, NR5 8AD	Closed	9am - 1pm 2pm - 6pm	Closed	9am - 1pm 2pm - 6pm	Closed	9am - 1pm	Closed

Local Authority Offices	Mon	Tue	Wed	Thu	Fri	Sat	Sun
<b>Norfolk County Council</b> - County Hall, Martineau Lane, Norwich, NR1 2DH	8:45am - 5:30pm	.8:45am - 5:30pm	8:45am - 5:30pm	8:45am - 5:30pm	8:45am - 5pm	Closed	Closed
Broadland District Council - Thorpe Lodge, 1 Yarmouth Road, Norwich, NR7 ODU	8:30am - 5pm	8:30am - 5pm	8:30am - 5pm	8:30am - 5pm	8:30am - 5pm	Closed	Closed
<b>Broads Authority</b> - Yare House, 62-64 Thorpe Road, Norwich, NR1 1RY	9am - 5pm	9am - 5pm	9am - 5pm	9am - 5pm	9am - 5pm	Closed	Closed
Norwich City Council - City Hall, St Peters Street, Norwich, NR2 1NH	8:45am - 5pm	8:45am - 5pm	1pm - 5pm	8:45am - 5pm	8:45am - 5pm	Closed	Closed
South Norfolk District Council - South Norfolk House, Swan Lane, Long Stratton, NR15 2XE	8:45am - 5pm	8:45am - 5pm	8:45am - 5pm	8:45am - 5pm	8:45am - 4:15pm	Closed	Closed

All venues above will be closed on Monday 26 August 2013



01603 428700
Terminal Building, Norwich Airport
01603 283100

Short Breaks & Flights

Offering travel from Norwich to over 650 destinations



Offers & Late Deals



y.travelnorwich.com

Valid until 31/10/2013

### **Section 48 Planning Act 2008**

# Regulation 4 of The Infrastructure Planning (Applications: Prescribed Forms and Procedure) Regulations 2009



Notice Publicising a Proposed Application for a Development Consent Order ("DCO") for the Norwich Northern Distributor Road ("NDR")

Notice is hereby given that Norfolk County Council of County Hall, Martineau Lane, Norwich NR1 2DH ("the Applicant") proposes to apply to the Secretary of State under Section 37 of the Planning Act 2008 for the above-mentioned DCO ("the Proposed Application").

The proposed DCO will authorise:

- The construction of a primarily dual carriageway road, approximately 20.4km in length, from the A1067 Fakenham Road near Attlebridge to the A47 Trunk Road at Postwick.
- Construction of new roundabout junctions with the A1067 Fakenham Road, C262 Fir Covert Road, C261 Reepham Road, C282 Drayton Lane, B1150 North Walsham Road, A1151 Wroxham Road, C283 Salhouse Road, C874 Plumstead Road and the Broadland Gate Development Link Road together with a new roundabout junction on the NDR north of Norwich Airport.
- Construction of a grade separated junction with the A140 Cromer Road – i.e. involving a new bridge on the A140 Cromer Road linking roundabouts either side of the NDR and slip roads onto/off the NDR.
- Major reconfiguration of the existing junction with the A47 at Postwick, including stopping up of existing slips roads, provision of new slip roads and a new bridge over the A47.
- Construction of new bridges over the NDR, at the Marriotts Way Permissive Path, Bell Farm Track (Horsford Restricted Byway No 5), A140 Cromer Road, C246 Buxton Road, Newman Road (private means of access) and C442 Middle Road.
- Construction of bridges carrying the NDR over the Norwich to Sheringham railway line, C874 Plumstead Road and the A47 at Postwick.
- Construction of new culverts across the NDR including a combined culvert/bat tunnel beneath the NDR near Rackheath.
- Construction of new highways linking the NDR with the existing highway network, including new roundabout junctions with the B1149 Holt Road, C874 Plumstead Road and on the Broadland Gate Development Link Road.
- Provision of new drainage works in connection with the above highway works.
- Stopping up of private means of access and the creation of new private means of access to premises and farm land in the vicinity of the route.
- Stopping up/diversion of existing footpaths, bridleways and restricted byways and the provision of new bridleways, cycle tracks and shared use footway/cycleways.
- The compulsory acquisition of land and rights.
- Improvements to the existing highway at the B1150 North Walsham Road/C249 Crostwick Lane/ C249 Rackheath Lane junction, the A1151 Wroxham Road/C258 Green Lane West junction and the C874 Plumstead Road through Thorpe End.
- The alteration, diversion and stopping up of lengths of existing highway and the making or amendment of Traffic Regulation Orders
- Such ancillary, incidental, and consequential provisions, permits or consents as are appropriate.

As well as seeking views on the detailed proposals for the NDR (e.g. alignment, junctions, design details and mitigation measures), the Applicant also seeks views on the principle of, and need for, the NDR, including potential alternatives, and the impacts of the NDR. The NDR is a development that requires Environmental Impact Assessment (EIA), the results of which will be reported in an Environmental Statement (ES) that will form part of the Proposed Application.

The documents, plans and maps showing the nature and location of the NDR, including preliminary environmental information, can be inspected free of charge between 15 July 2013 and 20 September 2013 at the locations below. These documents can also be viewed free of charge on Norfolk County Council's website: - www.norfolk.gov.uk/tfn. Electronic copies of the documents can be provided free of charge but for paper copies a charge of £10 for each drawing or £50 for each document will be made.

Responses in respect of the Proposed Application should be made by writing to Norwich Northern Distributor Road, Norfolk County Council, Martineau Lane, Norwich, NR1 2DH or e-mailing norwich.transport@norfolk.gov.uk. The deadline for receipt of responses is 20 September 2013. The Applicant may be required to make copies of responses available to the Secretary of State and the responses may be made public. The Applicant requests that responses state the grounds of the representation or comment, indicate who is making it and provide an address to which any correspondence relating to the representation or comment may be sent.

Mike Jackson – Director of Environment Transport and Development, County Hall, Norwich NR1 2DH 19 July 2013

Library Details	Mon	Tue	Wed	Thu	Fri	Sat	Sun
Norwich Millennium Library - The Forum, Millennium Plain, Norwich, NR2 1AW	9am - 8pm	9am - 5pm	Closed				
Norwich Plumstead Road Library - Plumstead Road, Norwich, NR1 4JS	Closed	1pm - 7pm	10am - 1pm 2pm - 5pm	1pm - 7pm	10am - 1pm 2pm - 5pm	10am - 3:30pm	Closed
Norwich St Williams Way Library - Williams Loke, St Williams Way, Norwich, NR7 OAJ	10am - 1pm 2pm - 5pm	2pm - 8pm	Closed	10am - 1pm 2pm - 5pm	10am - 1pm 2pm - 5pm	10am - 1pm	Closed
<b>Blofield Library</b> - The Reading Room, Blofield, NR13 4RQ	2pm - 5pm	Closed	9am - 1pm 2pm - 5pm	Closed	9am - 1pm	9am - 1pm	Closed
Brundall Library - 90 The Street, Brundall, NR13 5LH	10am - 1pm	2pm - 7pm	Closed	10am - 1pm	2pm - 5pm	10am - 1pm	Closed
Costessey Library - Breckland Road, Costessey, Norwich, NR5 ORW	9am - 1pm 2pm - 5pm	2pm - 7:30pm	9am - 1pm 2pm - 5pm	Closed	9am - 1pm 2pm - 5pm	9am - 1pm	Closed
<b>Earlham Library</b> - Colman Road, Norwich, NR4 7HG	1pm - 5pm	10am - 5pm	10am - 5pm	10am - 7pm	10am - 5pm	10am - 5pm	Closed
<b>Hellesdon Library</b> - Woodview Road, Hellesdon, Norwich, NR6 5SR	10am - 1pm	10am - 1pm 2pm - 5pm	10am - 1pm 2pm - 5pm	10am - 1pm 2pm - 8pm	10am - 1pm 2pm - 5pm	10am -1pm	Closed
Mile Cross Library - Aylsham Road, Norwich, NR3 2RJ	Closed	2pm - 7:30pm	10am - 5:30pm	10am - 5:30pm	10am - 5:30pm	10am - 1pm	Closed
<b>Sprowston Library</b> - Recreation Ground Road, Sprowston, Norwich, NR7 8EW	Closed	9am - 1pm 2pm - 8pm	9am - 1pm 2pm - 5pm	9am - 1pm 2pm - 5pm	9am - 1pm 2pm - 5pm	10am - 4pm	Closed
<b>Taverham Library</b> - Sandy Lane, Taverham, Norwich, NR8 6JR	9am - 1pm 2pm - 5pm	9am - 1pm	2pm - 5pm	2pm - 8pm	9am - 1pm 2pm - 5pm	9am - 1pm	Closed
West Earlham Library - 17/18 Earlham West Centre, Norwich, NR5 8AD	Closed	9am - 1pm 2pm - 6pm	Closed	9am - 1pm 2pm - 6pm	Closed	9am - 1pm	Closed

Local Authority Offices	Mon	Tue	Wed	Thu	Fri	Sat	Sun
<b>Norfolk County Council</b> - County Ha <b>l</b> l, Martineau Lane, Norwich, NR1 2DH	8:45am - 5:30pm	8:45am - 5:30pm	8:45am - 5:30pm	8:45am - 5:30pm	8:45am - 5pm	Closed	Closed
<b>Broadland District Council -</b> Thorpe Lodge, 1 Yarmouth Road, Norwich, NR7 ODU	8:30am - 5pm	Closed	Closed				
<b>Broads Authority</b> - Yare House, 62-64 Thorpe Road, Norwich, NR1 1RY	9am - 5pm	Closed	Closed				
Norwich City Council - City Hall, St Peters Street, Norwich, NR2 1NH	8:45am - 5pm	8:45am - 5pm	1pm - 5pm	8:45am - 5pm	8:45am - 5pm	Closed	Closed
South Norfolk District Council - South Norfolk House, Swan Lane, Long Stratton, NR15 2XE	8:45am - 5pm	8:45am - 5pm	8:45am - 5pm	8:45am - 5pm	8:45am - 4:15pm	Closed	Closed

All venues above will be closed on Monday 26 August 2013



Short Breaks

www.travelnorwich

Offering travel from Norwich to over 650 destinations worldwide



Special
Offers &
Late Deals



# Section 48 Planning Act 2008 Regulation 4 of The Infrastructure Planning (Applications: Prescribed Forms and Procedure) Regulations 2009 Notice Publicising a Proposed Application for a Development Consent Order ("DCO") for the Norwich Northern Distributor Road ("NDR")



Notice is hereby given that Norfolk County Council of County Hall, Martineau Lane, Norwich NR1 2DH ("the Applicant") proposes to apply to the Secretary of State under Section 37 of the Planning Act 2008 for the above-mentioned DCO ("the Proposed Application").

The proposed DCO will authorise:

- The construction of a primarily dual carriageway road, approximately 20.4km in length, from the A1067 Fakenham Road near Attlebridge to the A47 Trunk Road at Postwick,
- Construction of new roundabout junctions with the A1067 Fakenham Road, C262 Fir Covert Road, C261 Reepham Road, C282 Drayton Lane, B1150 North Walsham Road, A1151 Wroxham Road, C283 Salhouse Road, C874 Plumstead Road and the Broadland Gate Development Link Road together with a new roundabout junction on the NDR north of Norwich Airport.
- Construction of a grade separated junction with the A140 Cromer Road i.e. involving a new bridge on the A140 Cromer Road linking roundabouts either side of the NDR and slip roads onto/off the NDR.
- Major reconfiguration of the existing junction with the A47 at Postwick, including stopping up
  of existing slips roads, provision of new slip roads and a new bridge over the A47.
- Construction of new bridges over the NDR, at the Marriotts Way Permissive Path, Bell Farm Track (Horsford Restricted Byway No 5), A140 Cromer Road, C246 Buxton Road, Newman Road (private means of access) and C442 Middle Road.
- Construction of bridges carrying the NDR over the Norwich to Sheringham railway line, C874
   Plumstead Road and the A47 at Postwick.
- Construction of new culverts across the NDR including a combined culvert/bat tunnel beneath the NDR near Rackheath.
- Construction of new highways linking the NDR with the existing highway network, including new roundabout junctions with the B1149 Holt Road, C874 Plumstead Road and on the Broadland Gate Development Link Road.
- Provision of new drainage works in connection with the above highway works.
- Stopping up of private means of access and the creation of new private means of access to premises and farm land in the vicinity of the route.
- Stopping up/diversion of existing footpaths, bridleways and restricted byways and the provision of new bridleways, cycle tracks and shared use footway/cycleways.

- The compulsory acquisition of land and rights.
- Improvements to the existing highway at the B1150 North Walsham Road/C249 Crostwick Lane/ C249 Rackheath Lane junction, the A1151 Wroxham Road/C258 Green Lane West junction and the C874 Plumstead Road through Thorpe End.
- The alteration, diversion and stopping up of lengths of existing highway and the making or amendment of Traffic Regulation Orders
- Such ancillary, incidental, and consequential provisions, permits or consents as are appropriate.

As well as seeking views on the detailed proposals for the NDR (e.g. alignment, junctions, design details and mitigation measures), the Applicant also seeks views on the principle of, and need for, the NDR, including potential alternatives, and the impacts of the NDR. The NDR is a development that requires Environmental Impact Assessment (EIA), the results of which will be reported in an Environmental Statement (ES) that will form part of the Proposed Application.

The documents, plans and maps showing the nature and location of the NDR, including preliminary environmental information, can be inspected free of charge between 15 July 2013 and 20 September 2013 at the locations below. These documents can also be viewed free of charge on Norfolk County Council's website: - www.norfolk.gov.uk/tfn. Electronic copies of the documents can be provided free of charge but for paper copies a charge of £10 for each drawing or £50 for each document will be made.

Responses in respect of the Proposed Application should be made by writing to Norwich Northern Distributor Road, Norfolk County Council, Martineau Lane, Norwich, NR1 2DH or e-mailing norwich.transport@norfolk.gov.uk. The deadline for receipt of responses is 20 September 2013. The Applicant may be required to make copies of responses available to the Secretary of State and the responses may be made public. The Applicant requests that responses state the grounds of the representation or comment, indicate who is making it and provide an address to which any correspondence relating to the representation or comment may be sent.

Mike Jackson – Director of Environment Transport and Development, County Hall, Norwich NR1 2DH 12 July 2013

Library Details	Mon	Tue	Wed	Thu	Fri	Sat	Sun
<b>Norwich Millennium Library</b> - The Forum, Millennium Plain, Norwich, NR2 1AW	9am - 8pm	9am - 5pm	Closed				
Norwich Plumstead Road Library - Plumstead Road, Norwich, NR1 4JS	Closed	1pm - 7pm	10am - 1pm 2pm - 5pm	1pm - 7pm	10am - 1pm 2pm - 5pm	10am - 3:30pm	Closed
<b>Norwich St Williams Way Library</b> - Williams Loke, St Williams Way, Norwich, NR7 OAJ	10am - 1pm 2pm - 5pm	2pm - 8pm	Closed	10am - 1pm 2pm - 5pm	10am - 1pm 2pm - 5pm	10am - 1pm	Closed
Blofield Library - The Reading Room, Blofield, NR13 4RQ	2pm - 5pm	Closed	9am - 1pm 2pm - 5pm	Closed	9am - 1pm	9am - 1pm	Closed
Brundall Library - 90 The Street, Brundall, NR13 5LH	10am - 1pm	2pm - 7pm	Closed	10am - 1pm	2pm - 5pm	10am - 1pm	Closed
Costessey Library - Breckland Road, Costessey, Norwich, NR5 ORW	9am - 1pm 2pm - 5pm	2pm - 7:30pm	9am - 1pm 2pm - 5pm	Closed	9am - 1pm 2pm - 5pm	9am - 1pm	Closed
Earlham Library - Colman Road, Norwich, NR4 7HG	1pm - 5pm	10am - 5pm	10am - 5pm	10am - 7pm	10am - 5pm	10am - 5pm	Closed
<b>Hellesdon Library</b> - Woodview Road, Hellesdon, Norwich, NR6 5SR	10am - 1pm	10am - 1pm 2pm - 5pm	10am - 1pm 2pm - 5pm	10am - 1pm 2pm - 8pm	10am - 1pm 2pm - 5pm	10am -1pm	Closed
Mile Cross Library - Aylsham Road, Norwich, NR3 2RJ	Closed	2pm - 7:30pm	10am - 5:30pm	10am - 5:30pm	10am - 5:30pm	10am - 1pm	Closed
Sprowston Library - Recreation Ground Road, Sprowston, Norwich, NR7 8EW	Closed	9am - 1pm 2pm - 8pm	9am - 1pm 2pm - 5pm	9am - 1pm 2pm - 5pm	9am - 1pm 2pm - 5pm	10am - 4pm	Closed
Taverham Library - Sandy Lane, Taverham, Norwich, NR8 6JR	9am - 1pm 2pm - 5pm	9am - 1pm	2pm - 5pm	2pm - 8pm	9am - 1pm 2pm - 5pm	9am - 1pm	Closed
West Earlham Library - 17/18 Earlham West Centre, Norwich, NRS 8AD	Closed	9am - 1pm 2pm - 6pm	Closed	9am - 1pm 2pm - 6pm	Closed	9am - 1pm	Closed
Local Authority Offices	Mon	Tue	Wed	Thu	Fri	Sat	Sun
Norfolk County Council - County Hall, Martineau Lane, Norwich,	8:45am - 5:30pm	8:45am - 5:30pm	8:45am - 5:30pm	8:45am - 5:30pm	8:45am - 5pm	Closed	Closed

Local Authority Offices	Mon	Tue	Wed	Thu	Fri	Sat	Sun
Norfolk County Council - County Hall, Martineau Lane, Norwich, NR1 2DH	8:45am - 5:30pm	8:45am - 5:30pm	8:45am - 5:30pm	8:45am - 5:30pm	8:45am - 5pm	Closed	Closed
<b>Broadland District Council</b> - Thorpe Lodge, 1 Yarmouth Road, Norwich, NR7 0DU	8:30am - 5pm	Closed	Closed				
<b>Broads Authority</b> - Yare House, 62-64 Thorpe Road, Norwich, NR1 1RY	9am - 5pm	Closed	Closed				
Norwich City Council - City Hall, St Peters Street, Norwich, NR2 1NH	8:45am - 5pm	8:45am - 5pm	1pm - 5pm	8:45am - 5pm	8:45am - 5pm	Closed	Closed
<b>South Norfolk District Council</b> - South Norfolk House, Swan Lane, Long Stratton, NR15 2XE	8:45am - 5pm	8:45am - 5pm	8:45am - 5pm	8:45am - 5pm	8:45am - 4:15pm	Closed	Closed

All venues above will be closed on Monday 26 August 2013

### **Public Notices**

# Section 48 Planning Act 2008 Regulation 4 of The Infrastructure Planning (Applications: Prescribed Forms and Procedure) Regulations 2009 Notice Publicising a Proposed Application for a Development Consent Order ("DCO") for the Norwich Northern Distributor Road ("NDR")



Notice is hereby given that Norfolk County Council of County Hall, Martineau Lane, Norwich NR1 2DH ("the Applicant") proposes to apply to the Secretary of State under Section 37 of the Planning Act 2008 for the above-mentioned DCO ("the Proposed Application").

The proposed DCO will authorise:

Library Details

- The construction of a primarily dual carriageway road, approximately 20.4km in length, from the A1067 Fakenham Road near Attlebridge to the A47 Trunk Road at Postwick.
- Construction of new roundabout junctions with the A1067 Fakenham Road, C262 Fir Covert Road, C261 Reepham Road, C282 Drayton Lane, B1150 North Walsham Road, A1151 Wroxham Road, C283 Salhouse Road, C874 Plumstead Road and the Broadland Gate Development Link Road together with a new roundabout junction on the NDR north of Norwich Airport.
- Construction of a grade separated junction with the A140 Cromer Road i.e. involving a new bridge on the A140 Cromer Road linking roundabouts either side of the NDR and slip roads onto/off the NDR.
- Major reconfiguration of the existing junction with the A47 at Postwick, including stopping up
  of existing slips roads, provision of new slip roads and a new bridge over the A47.
- Construction of new bridges over the NDR, at the Marriotts Way Permissive Path, Bell Farm Track (Horsford Restricted Byway No 5), A140 Cromer Road, C246 Buxton Road, Newman Road (private means of access) and C442 Middle Road.
- Construction of bridges carrying the NDR over the Norwich to Sheringham railway line, C874
  Plumstead Road and the A47 at Postwick.
- Construction of new culverts across the NDR including a combined culvert/bat tunnel beneath the NDR near Rackheath.
- Construction of new highways linking the NDR with the existing highway network, including new roundabout junctions with the B1149 Holt Road, C874 Plumstead Road and on the Broadland Gate Development Link Road.
- Provision of new drainage works in connection with the above highway works.
- Stopping up of private means of access and the creation of new private means of access to premises and farm land in the vicinity of the route.
- Stopping up/diversion of existing footpaths, bridleways and restricted byways and the provision of new bridleways, cycle tracks and shared use footway/cycleways.

- The compulsory acquisition of land and rights.
- Improvements to the existing highway at the B1150 North Walsham Road/C249 Crostwick Lane/ C249 Rackheath Lane junction, the A1151 Wroxham Road/C258 Green Lane West junction and the C874 Plumstead Road through Thorpe End.
- The alteration, diversion and stopping up of lengths of existing highway and the making or amendment of Traffic Regulation Orders
- Such ancillary, incidental, and consequential provisions, permits or consents as are appropriate.

As well as seeking views on the detailed proposals for the NDR (e.g. alignment, junctions, design details and mitigation measures), the Applicant also seeks views on the principle of, and need for, the NDR, including potential alternatives, and the impacts of the NDR. The NDR is a development that requires Environmental Impact Assessment (EIA), the results of which will be reported in an Environmental Statement (ES) that will form part of the Proposed Application.

The documents, plans and maps showing the nature and location of the NDR, including preliminary environmental information, can be inspected free of charge between 15 July 2013 and 20 September 2013 at the locations below. These documents can also be viewed free of charge on Norfolk County Council's website: - www.norfolk.gov.uk/tfn. Electronic copies of the documents can be provided free of charge but for paper copies a charge of £10 for each drawing or £50 for each document will be made.

Responses in respect of the Proposed Application should be made by writing to Norwich Northern Distributor Road, Norfolk County Council, Martineau Lane, Norwich, NR1 2DH or e-mailing norwich.transport@norfolk.gov.uk. The deadline for receipt of responses is 20 September 2013. The Applicant may be required to make copies of responses available to the Secretary of State and the responses may be made public. The Applicant requests that responses state the grounds of the representation or comment, indicate who is making it and provide an address to which any correspondence relating to the representation or comment may be sent.

Mike Jackson – Director of Environment Transport and Development, County Hall, Norwich NR1 2DH 19 July 2013

Library Details	Mon	Tue	Wed	Thu	Fri	Sat	Sun
Norwich Millennium Library - The Forum, Millennium Plain, Norwich, NR2 1AW	9am - 8pm	9am - 8pm	9am - 8pm	9am - 8pm	9am - 8pm	9am - 5pm	Closed
Norwich Plumstead Road Library - Plumstead Road, Norwich, NR1 4JS	Closed	1pm - 7pm	10am - 1pm 2pm - 5pm	1pm - 7pm	10am - 1pm 2pm - 5pm	10am - 3:30pm	Closed
Norwich St Williams Way Library - Williams Loke, St Williams Way, Norwich, NR7 OAJ	10am - 1pm 2pm - 5pm	2pm - 8pm	Closed	10am - 1pm 2pm - 5pm	10am - 1pm 2pm - 5pm	10am - 1pm	Closed
Blofield Library - The Reading Room, Blofield, NR13 4RQ	2pm - 5pm	Closed	9am - 1pm 2pm - 5pm	Closed	9am - 1pm	9am - 1pm	Closed
Brundall Library - 90 The Street, Brundall, NR13 5LH	10am - 1pm	2pm - 7pm	Closed	10am - 1pm	2pm - 5pm	10am - 1pm	Closed
Costessey Library - Breckland Road, Costessey, Norwich, NRS ORW	9am - 1pm 2pm - 5pm	2pm - 7:30pm	9am - 1pm 2pm - 5pm	Closed	9am - 1pm 2pm - 5pm	9am - 1pm	Closed
arlham Library - Colman Road, Norwich, NR4 7HG	1pm - 5pm	10am - 5pm	10am - 5pm	10am - 7pm	10am - 5pm	10am - 5pm	Closed
<b>Hellesdon Library</b> - Woodview Road, Hellesdon, Norwich, NR6 5SR	10am - 1pm	. 10am - 1pm 2pm - 5pm	10am - 1pm 2pm - 5pm	10am - 1pm 2pm - 8pm	. 10am - 1pm 2pm - 5pm	10am -1pm	Closed
Tile Cross Library - Aylsham Road, Norwich, NR3 2RJ	Closed	2pm - 7:30pm	10am - 5:30pm	10am - 5:30pm	10am - 5:30pm	10am - 1pm	Closed
prowston Library - Recreation Ground Road, Sprowston, Jorwich, NR7 8EW	Closed	9am - 1pm 2pm - 8pm	9am - 1pm 2pm - 5pm	9am - 1pm 2pm - 5pm	9am - 1pm 2pm - 5pm	10am - 4pm	Closed
averham Library - Sandy Lane, Taverham, Norwich, NR8 6JR	9am - 1pm 2pm - 5pm	9am - 1pm	2pm - 5pm	2pm - 8pm	9am - 1pm 2pm - 5pm	9am - 1pm	Closed
<b>Vest Earlham Library</b> - 17/18 Earlham West Centre, Norwich, NRS 8AD	Closed	9am - 1pm 2pm - 6pm	Closed	9am - 1pm 2pm - 6pm	Closed	9am - 1pm	Closed
ocal Authority Offices	Mon	Tue	Wed	Thu	Fri	Sat	Sun
lorfolk County Council - County Hall, Martineau Lane, Norwich, IR1 2DH	8:45am - 5:30pm	8:45am - 5:30pm	8:45am - 5:30pm	8:45am - 5:30pm	8:45am - 5pm	Closed	Closed
<b>troadland District Council</b> - Thorpe Lodge, 1 Yarmouth Road, lorwich, NR7 0DU	8:30am - 5pm	8:30am - 5pm	8:30am - 5pm	8:30am - 5pm	8:30am - 5pm	Closed	Closed
Broads Authority - Yare House, 62-64 Thorpe Road, Norwich, JR1 1RY	9am - 5pm	9am - 5pm	9am - 5pm	9am - 5pm	9am - 5pm	Closed	Closed
Norwich City Council - City Hall, St Peters Street, Norwich, NR2 1NH	8:45am - 5pm	8:45am - 5pm	1pm - 5pm	8:45am - 5pm	8:45am - 5pm	Closed	Closed
South Norfolk District Council - South Norfolk House, Swan Lane, ong Stratton, NR15 2XE	8:45am - 5pm	8:45am - 5pm	8:45am - 5pm	8:45am - 5pm	8:45am - 4:15pm	Closed	Closed
Il vanuar above will be alread on Manday 26 Avey et 2047			THE STATE OF	THE PERSON			

All venues above will be closed on Monday 26 August 2013

of Westminster) Banned Turn Order 2013 and The GLA Roads and GLA Side Roads (Westminster) Red Route Consolidation Traffic Order 2008 A202 GLA Road (Vauxhall Bridge Road) Variation Order 2013 ("the permanent Orders"). The Orders will come into force on 15th July 2013, and the effect of the Orders will be to continue in force indefinitely the provisions of the experimental Orders.

6. The road affected by the permanent Order is A202 Vauxhall Bridge Road and Gillingham Street in the City of Westminster.

- 7. A copy of the permanent Orders, a map indicating the location and effect of the Orders and a copy of the experimental Orders can be inspected during normal office hours at the offices of:
- Transport for London Streets Traffic Order Team (TD/ PI/STOT)
   Palestra, 197 Blackfriars Road London, SEI 8NJ
- West One Infrastructure Services 10th Floor Westminster City Hall 64 Victoria Street London SWIE 6OP
- 8. Any person wishing to question the validity of the permanent Orders or of any of their provisions on the grounds that they are not within the relevant powers conferred by the Act, or that any requirement of the Act has not been complied with, that person may, within six weeks from the date on which the Orders were made, make application for the purpose to the High Court.

Dated this 12th day of July 2013

Roger Pv

Traffic Directorate, Transport for London Palestra, 197 Blackfriars Road, London SE1 8NJ

(1862923)

# **Highways**

# London Borough of Islington

**COLLINS ROAD** 

THE ISLINGTON (PRESCRIBED ROUTE) (NO.\*) TRAFFIC ORDER 201\*

HIGHWAYS ACT 1980 - SECTIONS 90

1. NOTICE IS HEREBY GIVEN that the Council of the London Borough of Islington having consulted with the London Borough of Hackney, proposes to make the above mentioned Order under Section 6 of the Road Traffic Regulation Act 1984, as amended, and to build a raised table on Collins Road under Section 90 of the Highways Act

1980 as amended, and of all other powers thereunto enabling, propose to make the following Order.

- 2. The general effect of the Prescribed Routes Order would be to prohibit any vehicle, except for pedal cycles, to enter Collins Road, at its junction with Green Lanes and up to its junction with Catherall Road, except in a south-west bound direction.
- 3. The general effect of the Section 90 would be to increase the width and length of the existing raised table on Collins Road, and centred 6.5 metres west of the western kerb-line of Green Lanes.
- 4. The raised table on Collins Road will be constructed and maintained with a maximum height of 100 millimetres. The table will consist of a table plateau measuring 10.2 metres long with 1:10 on/off gradient or 1.0 metre wide ramps.
- 5. Nothing in paragraph 2 shall apply to:
- (a) pedal cycles:
- (b) any vehicle being used for ambulance, fire brigade, police, bomb or explosive disposal; and
- (c) any person who causes any vehicle to proceed in accordance with any restriction or requirement indicated by traffic signs placed pursuant to Section 66 or 67 of the Road Traffic Regulation Act 1984.
- 6. A copy of the proposed Order, plans and other documents giving more detailed particulars of the Order and details of the proposed raised table are available for inspection during normal office hours until the end of six weeks from the date on which the Order is made or, as the case may be, the Council decides not to make the Order, at the following location:

Public Realm, The Municipal Offices, 222 Upper Street, London N1 1XA

Further information may be obtained by telephoning Public Realm on extension 020 7527 2000.

7. Any person who wishes to object or to make other representations about the proposed Order and proposed raised table should send a statement in writing to Public Realm, 222 Upper Street, London N1 1XA (quoting reference TMO/3885), within the period of twenty one days from the date on which this Notice is published. All objections or representations must specify the grounds on which they are made, and may at a later date be seen by or be communicated to, any person who has an interest in the matter.

Dated 12 July 2013

Bram Kainth

Service Director for Public Realm

(1862532)

# **Planning**



# **Town and Country Planning**

# Norfolk County Council

SECTION 48 PLANNING ACT 2008

REGULATION 4 OF THE INFRASTRUCTURE PLANNING (APPLICATIONS: PRESCRIBED FORMS AND PROCEDURE) REGULATIONS 2009

NOTICE PUBLICISING A PROPOSED APPLICATION FOR A DEVELOPMENT CONSENT ORDER ("DCO") FOR THE NORWICH NORTHERN DISTRIBUTOR ROAD ("NDR")

Notice is hereby given that Norfolk County Council of County Hall, Martineau Lane, Norwich NR1 2DH ("the Applicant") proposes to apply to the Secretary of State under Section 37 of the Planning Act 2008 for the above-mentioned DCO ("the Proposed Application").

The proposed DCO will authorise:

- The construction of a primarily dual carriageway road, approximately 20.4km in length, from the A1067 Fakenham Road near Attlebridge to the A47 Trunk Road at Postwick.
- Construction of new roundabout junctions with the A1067 Fakenham Road, C262 Fir Covert Road, C261 Reepham Road, C282 Drayton Lane, B1150 North Walsham Road, A1151 Wroxham Road, C283 Salhouse Road, C874 Plumstead Road and the Broadland Gate Development Link Road together with a new roundabout junction on the NDR north of Norwich Airport.
- Construction of a grade separated junction with the A140 Cromer Road i.e. involving a new bridge on the A140 Cromer Road linking roundabouts either side of the NDR and slip roads onto/off the NDR.
- Major reconfiguration of the existing junction with the A47 at Postwick, including stopping up of existing slips roads, provision of new slip roads and a new bridge over the A47.
- Construction of new bridges over the NDR, at the Marriotts Way Permissive Path, Bell Farm Track (Horsford Restricted Byway No 5), A140 Cromer Road, C246 Buxton Road, Newman Road (private means of access) and C442 Middle Road.
- Construction of bridges carrying the NDR over the Norwich to Sheringham railway line, C874 Plumstead Road and the A47 at Postwick.
- Construction of new culverts across the NDR including a combined culvert/bat tunnel beneath the NDR near Rackheath.
- Construction of new highways linking the NDR with the existing highway network, including new roundabout junctions with the B1149 Holt Road, C874 Plumstead Road and on the Broadland Gate Development Link Road.

- Provision of new drainage works in connection with the above highway works.
- Stopping up of private means of access and the creation of new private means of access to premises and farm land in the vicinity of the route.
- Stopping up/diversion of existing footpaths, bridleways and restricted byways and the provision of new bridleways, cycle tracks and shared use footway/cycleways.
- The compulsory acquisition of land and rights.
- Improvements to the existing highway at the B1150 North Walsham Road/C249 Crostwick Lane/C249 Rackheath Lane junction, the A1151 Wroxham Road/C258 Green Lane West junction and the C874 Plumstead Road through Thorpe End.
- The alteration, diversion and stopping up of lengths of existing highway and the making or amendment of Traffic Regulation Orders.
- Such ancillary, incidental, and consequential provisions, permits or consents as are appropriate.

As well as seeking views on the detailed proposals for the NDR (e.g. alignment, junctions, design details and mitigation measures), the Applicant also seeks views on the principle of, and need for, the NDR, including potential alternatives, and the impacts of the NDR. The NDR is a development that requires Environmental Impact Assessment (EIA), the results of which will be reported in an Environmental Statement (ES) that will form part of the Proposed Application.

The documents, plans and maps showing the nature and location of the NDR, including preliminary environmental information, can be inspected free of charge between 15 July 2013 and 20 September 2013 at the locations below. These documents can also be viewed free of charge on Norfolk County Council's website: - www.norfolk.gov.uk/tfn. Electronic copies of the documents can be provided free of charge but for paper copies a charge of £10 for each drawing or £50 for each document will be made.

Responses in respect of the Proposed Application should be made by writing to Norwich Northern Distributor Road, Norfolk County Council, Martineau Lane, Norwich, NR1 2DH or e-mailing norwich.transport@norfolk.gov.uk. The deadline for receipt of responses is 20 September 2013. The Applicant may be required to make copies of responses available to the Secretary of State and the responses may be made public. The Applicant requests that responses state the grounds of the representation or comment, indicate who is making it and provide an address to which any correspondence relating to the representation or comment may be sent.

Libraries (closed on 26 August 20013)	Mon	Tue	Wed	Thu	Fri	Sat	Sun
Norwich Millennium Library - The Forum, Millennium Plain, Norwich, NR2 1AW	9am - 8pm	9am - 5pm	Closed				
Norwich Plumstead Road Library - Plumstead Road, Norwich, NR1 4JS	Closed	1pm - 7pm	10am - 1pm 2pm - 5pm	1pm - 7pm	10am - 1pm 2pm - 5pm	10am - 3:30pm	Closed
Norwich St Williams Way Library - Williams Loke, St Williams Way, Norwich, NR7 0AJ	10am - 1pm 2pm - 5pm	2pm - 8pm	Closed	10am - 1pm 2pm - 5pm	10am - 1pm 2pm - 5pm	10am - 1pm	Closed
Blofield Library - The Reading Room, Blofield, NR13 4RQ	2pm - 5pm	Closed	9am - 1pm 2pm - 5pm	Closed	9am - 1pm	9am - 1pm	Closed
Brundall Library - 90 The Street, Brundall, NR13 5LH	10am - 1pm	2pm - 7pm	Closed	10am - 1pm	2pm - 5pm	10am - 1pm	Closed
Costessey Library - Breckland Road, Costessey, Norwich, NR5 0RW	9am - 1pm 2pm - 5pm	2pm - 7:30pm	9am - 1pm 2pm - 5pm	Closed	9am - 1pm 2pm - 5pm	9am - 1pm	Closed
Earlham Library - Colman Road, Norwich, NR4 7HG	1pm - 5pm	10am - 5pm	10am - 5pm	10am - 7pm	10am - 5pm	10am - 5pm	Closed
Hellesdon Library - Woodview Road, Hellesdon, Norwich, NR6 5SR	10am - 1pm	10am - 1pm 2pm - 5pm	10am - 1pm 2pm - 5pm	10am - 1pm 2pm - 8pm	10am - 1pm 2pm - 5pm	10am -1pm	Closed
Mile Cross Library - Aylsham Road, Norwich, NR3 2RJ	Closed	2pm - 7:30pm	10am - 5:30pm	10am - 5:30pm	10am - 5:30pm	10am - 1pm	Closed
Sprowston Library - Recreation Ground Road, Sprowston, Norwich, NR7 8EW	Closed	9am - 1pm 2pm - 8pm	9am - 1pm 2pm - 5pm	9am - 1pm 2pm - 5pm	9am - 1pm 2pm - 5pm	10am - 4pm	Closed
Taverham Library - Sandy Lane, Taverham, Norwich, NR8 6JR	9am - 1pm 2pm - 5pm	9am - 1pm	2pm - 5pm	2pm - 8pm	9am - 1pm 2pm - 5pm	9am - 1pm	Closed
West Earlham Library - 17/18 Earlham West Centre, Norwich, NR5 8AD	Closed	9am - 1pm 2pm - 6pm	Closed	9am - 1pm 2pm - 6pm	Closed	9am - 1pm	Closed
<b>Local Authority Offices</b> (closed on 26 August 20013)	Mon	Tue	Wed	Thu	Fri	Sat	Sun
Norfolk County Council - County Hall, Martineau Lane, Norwich, NR1 2DH	8:45am - 5:30pm	8:45am - 5:30pm	8:45am - 5:30pm	8:45am - 5:30pm	8:45am - 5pm	Closed	Closed
Broadland District Council - Thorpe Lodge, 1 Yarmouth Road, Norwich, NR7 0DU	8:30am - 5pm	Closed	Closed				
Broads Authority - Yare House, 62- 64 Thorpe Road, Norwich, NR1 1RY	9am - 5pm	Closed	Closed				
Norwich City Council - City Hall, St Peters Street, Norwich, NR2 1NH	8:45am - 5pm	8:45am - 5pm	1pm - 5pm	8:45am - 5pm	8:45am - 5pm	Closed	Closed
South Norfolk District Council - South Norfolk House, Swan Lane, Long Stratton, NR15 2XE	8:45am - 5pm	8:45am - 5pm	8:45am - 5pm	8:45am - 5pm	8:45am - 4:15pm	Closed	Closed

(1862830)

Northamptonshire Resource Management Facility, Stamford Road, Kings Cliffe, Northamptonshire.

The Secretary of State has decided, following consideration of the report of the Examining Authority who conducted an examination into the application that development consent should be granted for the project, and therefore has decided to make an Order under sections 114, 115 and 120 of the Planning Act 2008.

The statement of reasons for deciding to make an order granting development consent prepared by the Secretary of State under section 116(1) of the Planning Act 2008 and regulation 23(2)(d) of the Infrastructure Planning (Environmental Impact Assessment) Regulations 2009 containing the content of the decision, the requirements imposed in connection with the development, the main reasons and considerations on which the decision is based including relevant information about the participation of the public, a description of the main measures to avoid, reduce and offset any major adverse effects of the development, and information regarding the right to challenge the decision and the procedures for doing so, is published on the Planning Inspectorate's website:

http://infrastructure.planningportal.gov.uk/projects/East%20 Midlands/East-Northants-Resources-Management-Facility/

It is also available at the following location: The Planning Inspectorate, National Infrastructure Directorate, Temple Quay House, Bristol BS1 6PN

To make an appointment for inspection of the documents contact the Planning Inspectorate on 0303 444 5000 or email Enquiries@infrastructure.gsi.gov.uk. (1867542)

# **Department for Transport**TOWN AND COUNTRY PLANNING ACT 1990

THE SECRETARY OF STATE hereby gives notice of the proposal to make an Order under section 247 of the above Act to authorise the stopping up of an irregular shaped area of land at the corner of Rectory Lane and Heywood Road comprising the former forecourt of 118 Rectory Lane at Prestwich, in the Metropolitan Borough of Burv.

IF THE ORDER IS MADE, the stopping up will be authorised only in order to enable development as permitted by Bury Metropolitan Borough Council under reference 55170.

COPIES OF THE DRAFT ORDER AND RELEVANT PLAN will be available for inspection during normal opening hours at Sedgley Park Post Office, 42 Bury New Road, Prestwich, M25 0LD in the 28 days commencing on 19 July 2013, and may be obtained, free of charge, from the Secretary of State (quoting NATTRAN/NW/S247/917) at the address stated below.

ANY PERSON MAY OBJECT to the making of the proposed order within the above period by writing to the Secretary of State, National Transport Casework Team, Tyneside House, Skinnerburn Road, Newcastle Business Park, Newcastle upon Tyne, NE4 7AR, quoting the above reference. In submitting an objection it should be noted that your personal data and correspondence will be passed to the applicant to enable your objection to be considered. If you do not wish your personal data to be forwarded, please state your reasons when submitting your objection.

S Zamenzadeh, Department for Transport (1867543)

# Norfolk County Council

**SECTION 48 PLANNING ACT 2008** 

# REGULATION 4 OF THE INFRASTRUCTURE PLANNING (APPLICATIONS: PRESCRIBED FORMS AND PROCEDURE) REGULATIONS 2009

NOTICE PUBLICISING A PROPOSED APPLICATION FOR A DEVELOPMENT CONSENT ORDER ("DCO") FOR THE NORWICH NORTHERN DISTRIBUTOR ROAD ("NDR")Notice is hereby given that Norfolk County Council of County Hall, Martineau Lane, Norwich NR1 2DH ("the Applicant") proposes to apply to the Secretary of State under Section 37 of the Planning Act 2008 for the above-mentioned DCO ("the Proposed Application").

The proposed DCO will authorise:

- The construction of a primarily dual carriageway road, approximately 20.4km in length, from the A1067 Fakenham Road near Attlebridge to the A47 Trunk Road at Postwick.
- Construction of new roundabout junctions with the A1067 Fakenham Road, C262 Fir Covert Road, C261 Reepham Road, C282 Drayton Lane, B1150 North Walsham Road, A1151 Wroxham Road, C283 Salhouse Road, C874 Plumstead Road and the Broadland Gate Development Link Road together with a new roundabout junction on the NDR north of Norwich Airport.
- Construction of a grade separated junction with the A140 Cromer Road i.e. involving a new bridge on the A140 Cromer Road linking roundabouts either side of the NDR and slip roads onto/off the NDR.
- Major reconfiguration of the existing junction with the A47 at Postwick, including stopping up of existing slips roads, provision of new slip roads and a new bridge over the A47.
- Construction of new bridges over the NDR, at the Marriotts Way Permissive Path, Bell Farm Track (Horsford Restricted Byway No 5), A140 Cromer Road, C246 Buxton Road, Newman Road (private means of access) and C442 Middle Road.
- Construction of bridges carrying the NDR over the Norwich to Sheringham railway line, C874 Plumstead Road and the A47 at Postwick.
- Construction of new culverts across the NDR including a combined culvert/bat tunnel beneath the NDR near Rackheath.
- Construction of new highways linking the NDR with the existing highway network, including new roundabout junctions with the B1149 Holt Road, C874 Plumstead Road and on the Broadland Gate Development Link Road.
- Provision of new drainage works in connection with the above highway works.
- Stopping up of private means of access and the creation of new private means of access to premises and farm land in the vicinity of the route.
- Stopping up/diversion of existing footpaths, bridleways and restricted byways and the provision of new bridleways, cycle tracks and shared use footway/cycleways.
- The compulsory acquisition of land and rights.
- Improvements to the existing highway at the B1150 North Walsham Road/C249 Crostwick Lane/C249 Rackheath Lane junction, the A1151 Wroxham Road/C258 Green Lane West junction and the C874 Plumstead Road through Thorpe End.
- The alteration, diversion and stopping up of lengths of existing highway and the making or amendment of Traffic Regulation Orders.
- Such ancillary, incidental, and consequential provisions, permits or consents as are appropriate. As well as seeking views on the detailed proposals for the NDR (e.g. alignment, junctions, design details and mitigation measures), the Applicant also seeks views on the principle of, and need for, the NDR, including potential alternatives, and the impacts of the NDR. The NDR is a development that requires Environmental Impact Assessment (EIA), the results of which will be reported in an Environmental Statement (ES) that will form part of the Proposed Application.

The documents, plans and maps showing the nature and location of the NDR, including preliminary environmental information, can be inspected free of charge between 15 July 2013 and 20 September 2013 at the locations below. These documents can also be viewed free of charge on Norfolk County Council's website: - www.norfolk.gov.uk/tfn. Electronic copies of the documents can be provided free of charge but for paper copies a charge of £10 for each drawing or £50 for each document will be made.

Responses in respect of the Proposed Application should be made by writing to Norwich Northern Distributor Road, Norfolk County Council, Martineau Lane, Norwich, NR1 2DH or e-mailing norwich.transport@norfolk.gov.uk. The deadline for receipt of responses is 20 September

2013. The Applicant may be required to make copies of responses available to the Secretary of State and the responses may be made public. The Applicant requests that responses state the grounds of the representation or comment, indicate who is making it and provide an address to which any correspondence relating to the representation or comment may be sent.

Mike Jackson - Director of Environment Transport and Development, County Hall, Norwich NR1 2DH 19 July 2013

Libraries (closed on 26 August 20013)	Mon	Tue	Wed	Thu	Fri	Sat
Norwich Millennium Library - The Forum, Millennium Plain, Norwich, NR2 1AW	9am - 8pm	9am - 5pm				
Norwich Plumstead Road Library - Plumstead Road, Norwich, NR1 4JS	Closed	1pm - 7pm	10am - 1pm 2pm - 5pm	1pm - 7pm	10am - 1pm 2pm - 5pm	10am - 3:30pm
Norwich St Williams Way Library - Williams Loke, St Williams Way, Norwich, NR7 0AJ	10am - 1pm 2pm - 5pm	2pm - 8pm	Closed	10am - 1pm 2pm - 5pm	10am - 1pm 2pm - 5pm	10am - 1pm
Blofield Library - The Reading Room, Blofield, NR13 4RQ	2pm - 5pm	Closed	9am - 1pm 2pm - 5pm	Closed	9am - 1pm	9am - 1pm
Brundall Library - 90 The Street, Brundall, NR13 5LH	10am - 1pm	2pm - 7pm	Closed	10am - 1pm	2pm - 5pm	10am - 1pm
Costessey Library - Breckland Road, Costessey, Norwich, NR5 0RW	9am - 1pm 2pm - 5pm	2pm - 7:30pm	9am - 1pm 2pm - 5pm	Closed	9am - 1pm 2pm - 5pm	
Earlham Library - Colman Road, Norwich, NR4 7HG	1pm - 5pm	10am - 5pm	10am - 5pm	10am - 7pm	10am - 5pm	10am - 5pm
Hellesdon Library - Woodview Road, Hellesdon, Norwich, NR6 5SR	10am - 1pm	10am - 1pm 2pm - 5pm	10am - 1pm 2pm - 5pm	10am - 1pm 2pm - 8pm	10am - 1pm 2pm - 5pm	10am -1pm
Mile Cross Library - Aylsham Road, Norwich, NR3 2RJ	Closed	2pm - 7:30pm	10am - 5:30pm	10am - 5:30pm	10am - 5:30pm	10am - 1pm
Sprowston Library - Recreation Ground Road, Sprowston, Norwich, NR7 8EW	Closed	9am - 1pm 2pm - 8pm	9am - 1pm 2pm - 5pm	9am - 1pm 2pm - 5pm	9am - 1pm 2pm - 5pm	10am - 4pm
Taverham Library - Sandy Lane, Taverham, Norwich, NR8 6JR	9am - 1pm 2pm - 5pm	9am - 1pm	2pm - 5pm	2pm - 8pm	9am - 1pm 2pm - 5pm	9am - 1pm
West Earlham Library - 17/18 Earlham West Centre, Norwich, NR5 8AD	Closed	9am - 1pm 2pm - 6pm	Closed	9am - 1pm 2pm - 6pm	Closed	9am - 1pm
Local Authority Offices (closed on 26 August 20013)	Mon	Tue	Wed	Thu	Fri	Sat
Norfolk County Council - County Hall, Martineau Lane, Norwich, NR1 2DH	8:45am - 5:30pm	8:45am - 5:30pm	8:45am - 5:30pm	8:45am - 5:30pm	8:45am - 5pm	Closed
Broadland District Council - Thorpe Lodge, 1 Yarmouth Road, Norwich, NR7 0DU	8:30am - 5pm	8:30am - 5pm	8:30am - 5pm	8:30am - 5pm	8:30am - 5pm	Closed
Broads Authority - Yare House, 62-64 Thorpe Road, Norwich, NR1 1RY	9am - 5pm	Closed				
Norwich City Council - City Hall, St Peters Street, Norwich, NR2 1NH	8:45am - 5pm	8:45am - 5pm	1pm - 5pm	8:45am - 5pm	8:45am - 5pm	Closed
South Norfolk District Council - South Norfolk House, Swan Lane, Long Stratton, NR15 2XE	8:45am - 5pm	8:45am - 5pm	8:45am - 5pm	8:45am - 5pm	8:45am - 4:15pm	Closed

(1867544)

# **Pipe-Lines**

PETROLEUM ACT 1998

# NOTICE OF APPLICATION FOR A SUBMARINE PIPELINE WORKS AUTHORISATION

GDF SUEZ E&P UK Ltd hereby gives notice [on behalf of itself, First Oil Expro Ltd and Hansa Hydrocarbons Ltd] in accordance with the provisions of Part I of Schedule 2 to the Petroleum Act 1998 that it has made an application to the Secretary of State for Energy & Climate Change for the grant of an authorisation for the construction and use of a system of pipelines between the Perenco UK owned Pickerill A Platform and the Juliet Field. The Juliet Field is located at 53° 33' 11.67''N, 00° 45' 14.94''E (WGS 84) in UKCS Block 47/14b of the Southern North Sea, approximately 40km east of the Humber Estuary. The Pickerill A Platform is located at 53° 32' 57.17''N, 01° 04' 32.83E (WGS 84) in UKCS Block 48/11, approximately 61km east of the Humber Estuary.

A map delineating the route of the proposed pipelines and providing certain further information may be inspected free of charge at the places listed in the Schedule to this notice from 10am to 4pm on each weekday from the date that this notice is published until the date mentioned in the next paragraph of this notice. Alternatively log on to the following page to view electronically, https://www.gov.uk/oil-and-gas-infrastructure#public-notice-for-viewing

Pursuant to a direction of the Secretary of State, representations with respect to the application may be made in writing and addressed to the Secretary of State for Energy & Climate Change, EDU-LED, Atholl House, 86-88 Guild Street, Aberdeen, AB11 6AR (marked FAO Mr Christopher Duguid, Offshore Pipeline Authorisations) not later

than 16th August 2013 and should bear the reference "12.04.03.06/216C" and state the grounds upon which the representations are made. 19th July 2013

Trevor Yip-Hoi GDF SUEZ E&P UK Ltd 40 Holborn Viaduct London EC1N 2PB

# SCHEDULE TO THE NOTICE FOR PUBLICATION PLACES WHERE A MAP MAY BE INSPECTED

GDF SUEZ E&P UK Ltd, 40 Holborn Viaduct, London, EC1N 2PB Department of Energy & Climate Change Energy Group 3rd Floor, Atholl House 86-88 Guild Street Aberdeen ABI1 6AR

Marine Management Organisaton (MMO) Unit 2a Newchase Court Hopper Hill Road Eastfield Scarborough North Yorkshire YO11 3YS

Neville House Central Riverside Bell Street North Shields Tyne and Wear NE30 1LJ

MMO

MMO The Fish Quay Sutton Harbour Plymouth Devon PL4 0LH

MMO Estuary House Wharncliffe Road Grimsby Lincolnshire DN31 3QL

Document Reference: 1.3

# Part 3

**Preliminary Environmental Information Report Notices** 

Trailers & Tow Bars



A ONE-STOP TRAILER SERVICE

01603 722220

and REPAIR

+ IFOR WILLIAMS SPARES CANOPIES + TRAILERS LTD 01362 687297 www.midnorfolktrailers.co.uk

A great choice of cars for sale in paper

The Airport & The Mall, Norwich

www.travelnorwich.com

Find over 170,000 cars online at drive24.co.uk



# The east of England's boating magazine

- Forty years on -Sandhopper is still as popular as ever
- Broads tolls row -MPs probe as member quits
- Don't miss the special section inside -Classic Afloat

www.angliaafloat.co.uk facebook.com/angliaafloat

buyamag.co.uk Get the latest issue at

# **AUCTIONS AND SALES**

# LANDLES #

**AUCTIONEERS 1856** 

# **Entries Invited**

for our next sale of Antiques & Collectables 25th & 26th September



# SINGLE LOTS TO HOUSE CONTENTS

Nationally advertised sales trade press, web and buyers database.

# Free advice ~ Collection arranged

Tel 01553 772816

E lots@landlesauctioneers1856.co.uk www.landlesauctioneers1856.co.uk

# **PUBLIC NOTICES** AND TENDERS

# **EDITH ALLENBY**

EDITH ALLENBY
(Deceased)

Pursuant to the Trustee Act 1925 any
persons having a claim against or an
interest in the Estate of the aforementioned deceased, late of 2 The
Hollied Park Lane North Walsham
Norfolk NR28 OTN, who died on
20/03/2013, are required to send
particulars thereof in writing to the
undersigned Solicitors on or before
20/09/2013, after which date the Estate
will be distributed having regard only to
claims and interests of which they have
had notice.

HAWLEY and RODGERS SOLICITORS
19-23 Granby Street Loughborough
Leicestershire LE11 3DY
7384738

## BRENDA MAY BISHOP

BRENDA MAY BISHOP (Deceased)Pursuant to the Trustee Act 1925 any persons having a claim against or an interest in the Estate of the aforementioned deceased, late of 18 Dryden Road Taverham Norwich Norfolk NR8 6SP, who died on 20/05/2013, are required to send particulars thereof in writing to the undersigned Solicitors on or before 20/09/2013, after which date the Estate will be distributed having regard only to claims and interests of which they have had notice.
FOSTERS
William House 19 Bank Plain
Norwich NR2 4FS
7384188

THE NORFOLK COUNTY COUNCIL (FELTHORPE, HAVERINGLAND AND HEVINGHAM, HOLT ROAD! (50 M.P.H. SPEED LIMIT) **ORDER 2013** 

ORDER 2013

The Norfolk County Council has made an Order under the Road Traffic Regulation Act 1984, which comes into operation on the 12th July 2013. This Order will prohibit any vehicle from exceeding 50 miles per hour along the 81149 Holt Road, in the Parishes of Fethorpe, Haveringland and Hevingham, from a point 55 metres south of its junction with the C281 Brick Kiln Lane. A copy of the Order and plan may be inspected at Norfolk County Council, County Hall, Norwich, and at the Orfices of Broadland District Council, Thorpe Lodge, Yarmouth Road, Norwich, Juring normal office hours. The officer dealing with public enquiries concerning these proposals is Mr Vinovan, telephone Of605 222099. Victoria McNeill, Head of Law, County Hall, Martineau Lane, Norwich, Net 2DH Note: Information you send to the Council will be used for any purposeconnected with the making or confirming of this Order and will be held as long as reasonably necessary for those purposes, It may also be released to others in response to freedom of information requests.

2

# The Norwich Northern Distributor Road Development Consent Order Notice Publicising the Preliminary Environmental Information Report

Notice is hereby given that Norfolk County Council of County Hall, Martineau Lane, Norwich NR1 2DH has produced a Preliminary Environmental Information Report (PEIR) for Norwich Northern Distributor Road, including the Postwick Hub Junction (NDR).

The proposed NDR comprises a 20km primarily dual carriageway road around north Norwich linking the A1067 Fakenham Road near Attlebridge to the A47 at Postwick. It includes roundabout junctions with the main radial routes running into and out of Norwich on the north and east side of the city and grade-separated junctions (i.e. involving a bridge over the carriageway and slip roads) with the A140 Cromer Road and the A47 at Postwick. Facilities for pedestrians, cyclists and horse riders are proposed, including new bridleways adjacent to the NDR and facilities within new bridges over the NDR. The NDR will require the closure of a number of existing roads. The NDR is a Nationally Significant Infrastructure Project (NSIP) for which a Development Consent Order (DCO) is necessary under the Planning Act 2008. It requires Environmental Impact Assessment (EIA), the results of which will be reported in an Environmental Statement (ES) that will accompany the application for development consent.

Preliminary environmental information will be available as part of pre-application consultations and this notice outlines when and where the Preliminary Environmental Information Report (PEIR) can be inspected.

The PEIR may be viewed, free of charge from 15 July 2013, at the locations detailed in this notice or on Norfolk County Council's website - www.norfolk. gov.uk/tfn. Hard copies can also be requested (free of charge) from NCC. Requests for a copy of the PEIR should be made by:

- writing to Norwich Northern Distributor Road, Norfolk County Council, Martineau Lane, Norwich, NR1 2DH
- e-mailing norwich.transport@norfolk.gov.uk telephoning 0344 800 8020
- Mike Jackson

Director of Environment, Transport & Development 12 July 2013

Norfolk County Council at your service

Library Details	Mon	Tue	Mind		Maria Maria	ou les écosonosos	
Norwich Millennium Library - The Forum, Millennium			Wed	Thu	Fri	Sat	Sun
Plain, Norwich, NR2 1AW	9am - 8pm	9am - 8pm	9am - 8pm	9am - 8pm	9am - 8pm	9am - 5pm	
Norwich Plumstead Road Library - Plumstead Road,	Closed	1pm 7pm	10	Carlo Carlo	-1000 04	July Spill	Closed
NOTWICH, NRT 4JS	Ciosed	1pm - 7pm	10am - 1pm	1pm - 7pm	10am - 1pm	10am - 3:30pm	Closec
Norwich St Williams Way Library - St Williams Loke,	10am - 1pm	2000 0000	2pm - 5pm		2pm - 5pm	ONO English From the	CIOSCO
t Williams Way, Norwich, NR7 OAJ	2pm - 5pm	2pm - 8pm	Closed	10am - 1pm	10am - 1pm	10am - 1pm	Closed
lofield Library - The Reading Room, Blofield,	Contract to	01		2pm - 5pm	2pm - 5pm		CIOSEC
IR13 4RQ	2pm - 5pm	Closed	9am - 1pm	Closed	9am - 1pm	9am - 1pm	Closed
rundall Library - 90 The Street, Brundall, NR13 5LH	10am 1am		2pm - 5pm	MIG. CO. 1923		July 1511	Ciosec
Ostessey Library - Breckland Road, Costessey,	10am - 1pm	2pm - 7pm	Closed	10am - 1pm	2pm - 5pm	10am - 1pm	Closed
orwich, NR5 ORW	9am - 1pm	2pm - 7:30pm	9am - 1pm	Closed	9am - 1pm		11000
arlham Library - Colman Road, Norwich, NR4 7HG	2pm - 5pm		2pm - 5pm		2pm - 5pm	9am - 1pm	Closed
ellesdon Library - Woodview Road, Hellesdon,	1pm - 5pm	10am - 5pm	10am - 5pm	10am - 7pm	10am - 5pm	100	
prwich, NR6 5SR	10am - 1pm	10am - 1pm	10am - 1pm	10am - 1pm		10am - 5pm	Closed
	134 61	2pm - 5pm	2pm - 5pm	2pm - 8pm	10am - 1pm	10am -1pm	Closed
le Cross Library - Aylsham Road, Norwich, NR3 2RJ	Closed	2pm - 7:30pm	10am - 5:30pm	The state of the s	2pm - 5pm		UNITAL S
rowston Library - Recreation Ground Road,	Closed	9am - 1pm	9am - 1pm	10am - 5:30pm	10am - 5:30pm	10am - 1pm	Closed
rowston, Norwich, NR7 8EW	NAME OF TAXABLE PARTY.	2pm - 8pm	2pm - 5pm	9am - 1pm	9am - 1pm	10am - 4pm	Closed
/erham Library - Sandy Lane, Taverham, Norwich,	9am - 1pm	9am - 1pm		2pm - 5pm	2pm - 5pm	A STATE OF THE STA	
B 6JR	2pm - 5pm	Janna Ipini	2pm - 5pm	2pm - 8pm	9am - 1pm	9am - 1pm	Closed
st Earlham Library - 17/18 Earlham West Centre,	Closed	Oam Ann		Ward Franciscog	2pm - 5pm	E TEMPO VETO DE LO	0.0300
rwich, NR5 8AD	olosed	9am - 1pm	Closed	9am - 1pm	Closed	9am - 1pm	Closed
		2pm - 6pm	Cremptory	2pm - 6pm	5- 19-0 18-15-1		Closed

Local Authority Offices	Mon	Tue	Wed	Thu	Fri	0-1	The second second
Norfolk County Council - County Hall, Martineau Lane, Norwich, NR1 2DH	8:45am - 5:30pm	8:45am - 5:30pm	8:45am - 5:30pm	The second second second		Sat	Sun
Broadland District Council - Thorpe Lodge, 1 Yarmouth Road, Norwich, NR7 ODU	8:30am - 5pm	8:30am - 5pm	8:30am - 5pm	8:30arn - 5pm	8:30am - 5pm	idabia ne rewi	Closed
Broads Authority - Yare House, 62-64 Thorpe Road, Norwich, NR1 1RY	9am - 5pm	9am - 5pm	9am - 5pm	9am - 5pm	9am - 5pm	Closed	Closed
Norwich City Council - City Hall, St Peters Street, Norwich, NR2 1NH	8:45am - 5pm	8:45am - 5pm	1pm - 5pm	8:45am - 5pm	P. William Str.	Closed	Closed
outh Norfolk District Council - South Norfolk	8:45am - 5pm	8:45am - 5pm			8:45am - 5pm	Closed	Closed
louse, Swan Lane, Long Stratton, NR15 2XE	S. Idam Spin	0.43aiii - 5µiii	8:45am - 5pm	8:45am - 5pm	8:45am - 4:15pm	Closed	Closed

Your trusted local business directory

www.localsearch24.co.uk

EASTERN DAILY PRESS FRIDAY, JULY 12, 2013 61

Trailers & Tow Bars



A ONE-STOP TRAILER SERVICE and REPAIR TRAILERS

+ IFOR WILLIAMS SPARES MID NORFOLK **CANOPIES + TRAILERS LTD** 01362 687297 www.midnorfolktrailers.co.uk

**Every Flight Every Holiday Every Tour Operator** 

> 01603 428700

N Travel

**Norwich** 

**Airport** 

**Specialists** 

The Airport & The Mall, Norwich www.travelnorwich.com

A great choice of cars for sale in paper

Find over 170,000 cars online at drive24.co.uk



### The east of England's boating magazine

- Forty years on -Sandhopper is still as popular as ever
- Broads tolls row -MPs probe as member quits
- Don't miss the special section inside -Classic Afloat

www.angliaafloat.co.uk facebook.com/angliaafloat

buyamag.couk Get the latest issue at www.buyamag.co.uk/angliaafloat

# **AUCTIONS** AND SALES

# LANDLES #

**AUCTIONEERS 1856** 

# **Entries Invited**

for our next sale of **Antiques & Collectables** 25th & 26th September



### SINGLE LOTS TO HOUSE CONTENTS

Nationally advertised sales trade press, web and buyers database.

Free advice ~ Collection arranged Tel 01553 772816

E lots@landlesauctioneers1856.co.uk www.landlesauctioneers1856.co.uk

# PUBLIC NOTICES **AND TENDERS**

# **EDITH ALLENBY**

EDITH ALLENBY (Deceased)
Pursuant to the Trustee Act 1925 any persons having a claim against or an interest in the Estate of the aforementioned deceased, late of 2 The Holled Park Lane North Walsham Norfolk NR28 oTN, who died on 20/03/2013, are required to send particulars thereof in writing to the undersigned Solicitors on or before 20/09/2013, after which date the Estate will be distributed having regard only to claims and interests of which they have had notice.
HAWLEY and RODGERS SOLICITORS 19-23 Granby Street Loughborough

19-23 Granby Street Loughborough Leicestershire LE11 3DY 7384738

## **BRENDA MAY BISHOP**

BRENDA MAY BISHOP (Deceased)
Pursuant to the Trustee Act 1925 any persons having a daim against or an interest in the Estate of the aforementioned deceased, late of 18 Dryden Road Taverham Norwich Norfolk NR8 6SP, who died on 20/05/2013, are required to send particulars thereof in writing to the undersigned Solicitors on or before 20/09/2013, after which date the Estate will be distributed having regard only to claims and interests of which they have had notice.
FOSTERS

William House 19 Bank Plain Norwich NR2 4FS

### THE NORFOLK COUNTY COUNCIL (FELTHORPE **HAVERINGLAND AND** HEVINGHAM, HOLT ROAD) (50 M.P.H. SPEED LIMIT) **ORDER 2013**

ORDER 2013

The Norfolk County Council has made an Order under the Road Traffic Regulation Act 1984, which comes into operation on the 12th July 2013. This Order will prohibit any vehicle from exceeding 50 miles per hour along the B1149 Holt Road, in the Parishes of Felthorpe, Haveringland and Hevingham, from a point 55 metres south of its junction with the C245 Shortthom Laen orthwards to a point 541 metres north of its junction with the C245 Brick Kiln Lane. A copy of the Order and plan may be inspected at Norfolk County Council, County Hall, Norwich, and at the effices of Broadland District Council, Thorpe Lodge, Yarmouth Road, Norwich, during normal office hour. The officer dealing with public enquiries concerning these proposal Writtonia McNell, Head of Law, County Hall, Martineau Lane, Norwich, NPI 2DH Note: Information you send to the Council will be used for any purpose connected with the making or confirming of this Order and will be held as long as reasonably necessary for those purposes. It my confirming of this Order and will be held as long as reasonably necessary for those purposes. It my confirming of this Order and will be held as long as reasonably necessary for those purposes. It my for those purposes. LP/SMC/PJ3284/FelthorpeNotice

# The Norwich Northern Distributor Road Development Consent Order Notice Publicising the Preliminary Environmental Information Report



The proposed NDR comprises a 20km primarily dual carriageway road around north Norwich linking the A1067 Fakenham Road near Attlebridge to the A47 at Postwick. It includes roundabout junctions with the main radial routes running into and out of Norwich on the north and east side of the city and grade-separated junctions (i.e. involving a bridge over the carriageway and slip roads) with the A140 Cromer Road and the A47 at Postwick. Facilities for pedestrians, cyclists and horse riders are proposed, including new bridleways adjacent to the NDR and facilities within new bridges over the NDR. The NDR will require the dosure of a number of existing roads. The NDR is a Nationally Significant Infrastructure Project (NSIP) for which a Development Consent Order (DCO) is necessary under the Planning Act 2008. It requires Environmental Impact Assessment (EIA), the results of which will be reported in an Environmental Statement (FS) that will accompany the application for development consent. Preliminary environmental information will be available as part of pre-application consultations and this notice outlines when and where the Preliminary Environmental Information Report

The PEIR may be viewed, free of charge from 15 July 2013, at the locations detailed in this notice or on Norfolk County Council's website - www.norfolk. gov.uk/tfn. Hard copies can also be requested (free of charge) from NCC. Requests for a copy of the PEIR should be made by:

- · writing to Norwich Northern Distributor Road, Norfolk County Council, Martineau Lane, Norwich, NR1 2DH
- · e-mailing norwich.transport@norfolk.gov.uk
- telephoning 0344 800 8020

(PEIR) can be inspected.

Mike Jackson

Director of Environment, Transport & Development

# Norfolk County Council at your service

Library Details	Mon	Tue	Wed	Thu	Fri	Sat	Sun
<b>Norwich Millennium Library</b> - The Forum, Millennium Plain, Norwich, NR2 1AW	9am - 8pm	9am - 5pm	Closed				
Norwich Plumstead Road Library - Plumstead Road, Norwich, NR1 4JS	Closed	1pm - 7pm	10am - 1pm 2pm - 5pm	1pm - 7pm	10am - 1pm 2pm - 5pm	10am - 3:30pm	Closed
<b>Norwich St Williams Way Library -</b> St Wi <b>ll</b> iams Loke, St Williams Way, Norwich, NR7 0AJ	10am - 1pm 2pm - 5pm	2pm - 8pm	Closed	10am - 1pm 2pm - 5pm	10am - 1pm 2pm - 5pm	10am - 1pm	Closed
<b>Blofield Library</b> - The Reading Room, Blofield, NR13 4RQ	2pm - 5pm	Closed	9am - 1pm 2pm - 5pm	Closed	9am - 1pm	9am - 1pm	Closed
Brundall Library - 90 The Street, Brundall, NR13 5LH	10am - 1pm	2pm - 7pm	Closed	10am - 1pm	2pm - 5pm	10am - 1pm	Closed
Costessey Library - Breckland Road, Costessey, Norwich, NR5 ORW	9am - 1pm 2pm - 5pm	2pm - 7:30pm	9am - 1pm 2pm - 5pm	Closed	9am - 1pm 2pm - 5pm	9am - 1pm	Closed
Earlham Library - Colman Road, Norwich, NR4 7HG	1pm - 5pm	10am - 5pm	10am - 5pm	10am - 7pm	10am - 5pm	10am - 5pm	Closed
<b>Hellesdon Library</b> - Woodview Road, He <b>ll</b> esdon, Norwich, NR6 5SR	10am - 1pm	10am - 1pm 2pm - 5pm	10am - 1pm 2pm - 5pm	10am - 1pm 2pm - 8pm	10am - 1pm 2pm - 5pm	10am -1pm	Closed
Mile Cross Library - Aylsham Road, Norwich, NR3 2RJ	Closed	2pm - 7:30pm	10am - 5:30pm	10am - 5:30pm	10am - 5:30pm	10am - 1pm	Closed
Sprowston Library - Recreation Ground Road, Sprowston, Norwich, NR7 8EW	Closed	9am - 1pm 2pm - 8pm	9am - 1pm 2pm - 5pm	9am - 1pm 2pm - 5pm	9am - 1pm 2pm - 5pm	10am - 4pm	Closed
<b>Taverham Library</b> - Sandy Lane, Taverham, Norwich, NR8 6JR	9am - 1pm 2pm - 5pm	9am - 1pm	2pm - 5pm	2pm - 8pm	9am - 1pm 2pm - 5pm	9am - 1pm	Closed
<b>West Earlham Library -</b> 17/18 Earlham West Centre, Norwich, NR5 8AD	Closed	9am - 1pm 2pm - 6pm	Closed	9am - 1pm 2pm - 6pm	Closed	9am - 1pm	Closed

Local Authority Offices	Mon	Tue	Wed	Thu	Fri	Sat	Sun
Norfolk County Council - County Hall, Martineau Lane, Norwich, NR1 2DH	8:45am - 5:30pm	8:45am - 5:30pm	8:45am - 5:30pm	8:45am - 5:30pm	8:45am - 5pm	Closed	Closed
<b>Broadland District Council</b> - Thorpe Lodge, 1 Yarmouth Road, Norwich, NR7 ODU	8:30am - 5pm	C <b>l</b> osed	Closed				
<b>Broads Authority</b> - Yare House, 62-64 Thorpe Road, Norwich, NR1 1RY	9am - 5pm	Closed	Closed				
Norwich City Council - City Hall, St Peters Street, Norwich, NR2 1NH	8:45am - 5pm	8:45am - 5pm	1pm - 5pm	8:45am - 5pm	8:45am - 5pm	Closed	Closed
South Norfolk District Council - South Norfolk House, Swan Lane, Long Stratton, NR15 2XE	8:45am - 5pm	8:45am - 5pm	8:45am - 5pm	8:45am - 5pm	8:45am - 4:15pm	Closed	Closed

All venues above will be closed on Monday 26 August 2013

Your trusted local business directory www.localsearch24.co.uk

# **PUBLIC NOTICES AND TENDERS**

# The Norwich Northern Distributor Road Development Consent Order Notice Publicising the Preliminary Environmental Information Report

# Norfolk County Council at your service

Notice is hereby given that Norfolk County Council of County Hall, Martineau Lane, Norwich NR1 2DH has produced a Preliminary Environmental Information Report (PEIR) for Norwich Northern Distributor Road, including the Postwick Hub Junction (NDR).

The proposed NDR comprises a 20km primarily dual carriageway road around north Norwich linking the A1067 Fakenham Road near Attlebridge to the A47 at Postwick. It includes roundabout junctions with the main radial routes running into and out of Norwich on the north and east side of the city and grade-separated junctions (i.e. involving a bridge over the carriageway and slip roads) with the A140 Cromer Road and the A47 at Postwick. Facilities for pedestrians, cyclists and horse riders are proposed, including new bridleways adjacent to the NDR and facilities within new bridges over the NDR. The NDR will require the closure of a number of existing roads. The NDR is a Nationally Significant Infrastructure Project (NSIP) for which a Development Consent Order (DCO) is necessary under the Planning Act 2008. It requires Environmental Impact Assessment (EIA), the results of which will be reported in an Environmental Statement (ES) that will accompany the application for development consent. Preliminary environmental information will be

Preliminary Environmental Information Report (PEIR) can be inspected. The PEIR may be viewed, free of charge from 15 July 2013, at the locations detailed in this notice or on Norfolk County Council's website - www.norfolk. gov.uk/tfn. Hard copies can also be requested (free

available as part of pre-application consultations and this notice outlines when and where the

of charge) from NCC. Requests for a copy of the PEIR should be made by: · writing to Norwich Northern Distributor Road, Norfolk County Council, Martineau Lane, Norwich, NR1 2DH

· e-mailing norwich.transport@norfolk.gov.uk

telephoning 0344 800 8020

Mike Jackson Director of Environment, Transport & Development

Library Details	Mon	Tue	Wed	Thu	Fri	Sat	Sun
Norwich Millennium Library - The Forum, Millennium Plain, Norwich, NR2 1AW	9am - 8pm	9am - 5pm	Closed				
Norwich Plumstead Road Library - Plumstead Road, Norwich, NR1 4JS	Closed	1pm - 7pm	10am - 1pm 2pm - 5pm	1pm - 7pm	10am - 1pm 2pm - 5pm	10am - 3:30pm	Closed
Norwich St Williams Way Library - St Williams Loke, St Williams Way, Norwich, NR7 0AJ	10am - 1pm 2pm - 5pm	2pm - 8pm	Closed	10am - 1pm 2pm - 5pm	10am - 1pm 2pm - 5pm	10am - 1pm	Closed
Blofield Library - The Reading Room, Blofield, NR13 4RQ	2pm - 5pm	Closed	9am - 1pm 2pm - 5pm	Closed	9am - 1pm	9am - 1pm	Closed
Brundall Library - 90 The Street, Brundall, NR13 5LH	10am - 1pm	2pm - 7pm	Closed	10am - 1pm	2pm - 5pm	10am - 1pm	Closed
Costessey Library - Breckland Road, Costessey, Norwich, NR5 ORW	9am - 1pm 2pm - 5pm	2pm - 7:30pm	9am - 1pm 2pm - 5pm	Closed	9am - 1pm 2pm - 5pm	9am - 1pm .	Closed
Earlham Library - Colman Road, Norwich, NR4 7HG	1pm - 5pm	10am - 5pm	10am - 5pm	10am - 7pm	10am - 5pm	10am - 5pm	Closed
Hellesdon Library - Woodview Road, Hellesdon, Norwich, NR6 5SR	10am - 1pm	10am - 1pm 2pm - 5pm	10am - 1pm 2pm - 5pm	10am - 1pm 2pm - 8pm	10am - 1pm 2pm - 5pm	10am -1pm	Closed
Mile Cross Library - Aylsham Road, Norwich, NR3 2RJ	Closed	2pm - 7:30pm	10am - 5:30pm	10am - 5:30pm	10am - 5:30pm	10am - 1pm	Closed
Sprowston Library - Recreation Ground Road, Sprowston, Norwich, NR7 8EW	Closed	9am - 1pm 2pm - 8pm	9am - 1pm 2pm - 5pm	9am - 1pm 2pm - 5pm	9am - 1pm 2pm - 5pm	10am - 4pm	Closed
Taverham Library - Sandy Lane, Taverham, Norwich, NR8 6JR	9am - 1pm 2pm - 5pm	9am - 1pm	2pm - 5pm	2pm - 8pm	9am - 1pm 2pm - 5pm	9am - 1pm	Closed
West Earlham Library - 17/18 Earlham West Centre, Norwich, NR5 8AD	Closed	9am - 1pm 2pm - 6pm	Closed	9am - 1pm 2pm - 6pm	Closed	9am - 1pm	Closed

Local Authority Offices	Mon	Tue	Wed	Thu	Fri	Sat	Sun
Norfolk County Council - County Hall, Martineau Lane, Norwich, NR1 2DH	8:45am - 5:30pm	8:45am - 5:30pm	8:45am - 5:30pm	8:45am - 5:30pm	8:45am - 5pm	Closed	Closed
Broadland District Council - Thorpe Lodge, 1 Yarmouth Road, Norwich, NR7 ODU	8:30am - 5pm	Closed	Closed				
Broads Authority - Yare House, 62-64 Thorpe Road, Norwich, NR1 1RY	9am - 5pm	Closed	Closed				
Norwich City Council - City Hall, St Peters Street, Norwich, NR2 1NH	8:45am - 5pm	8:45am - 5pm	1pm - 5pm	8:45am - 5pm	8:45am - 5pm	Closed	Closed
South Norfolk District Council - South Norfolk House, Swan Lane, Long Stratton, NR15 2XE	8:45am - 5pm	8:45am - 5pm	8:45am - 5pm	8:45am - 5pm	8:45am - 4:15pm	Closed	Closed

All venues above will be closed on Monday 26 August 2013

# Reader Travel Warner Leisure Hotels JUST FOR GROWN-UPS

# DRINKS INCLUSIVE -SENSATIONAL SOUNDS WITH MICHAEL JACKSON TRIBUTE Gunton Hall Hotel, Suffolk

2 August 2013, 3 nights half board Was £399pp, now from only £222pp!

- Look what's included: Stylish, upgraded Premier chalet
- Sumptuous buffet breakfasts & 3-course evening meals
- Fantastic tribute to Michael Jackson from Jackson
- Hilarious comedy from Maxi Mann
- Dazzling Team Show Boogie Fever
- Dancing to our fabulous band The Crackerjax
- Do you Warner Dance? & Warner Pop Choir workshops
- 4-rink indoor bowls hall
- Peaceful woodland location
- Plus drinks inclusive from 6pm midnight from a selection of house wine by the glass, draught lagers & beers, house spirits, pumped mixers and standard tea & coffee



# **50S SOUNDS WITH GREGGI G & THE CRAZY GANG**

Corton Coastal Village, Suffolk

9 August 2013, 3 nights half board Was £324pp, now from only £175pp! Look what's included:

- Delicious buffet breakfasts & 3-course evening meals
- Stylish, upgraded Beach Garden chalet
- Dancing to our fabulous band White Magic Fantastic entertainment from rock 'n' roll band
- Greggi G & The Crazy Gang
- Dazzling Teams Show Dream Lover
- Hilarious comedy from Maxi Mann
- Range of fun activities including hula aerobics & tenpin bowling
- New games lawn with 9-hole crazy golf and archery
- Brainteasers & afternoon quizzes



# INTRODUCING FANTASTIC **BOBBY SOCKS & BLUE JEANS SHOW**

Gunton Hall Coastal Village, Suffolk

16 August 2013, 3 nights half board Was £354pp, now from only £189pp! Look what's included:

- Stylish, upgraded Premier chalet
- Sumptuous buffet breakfasts & 3-course evening meals
- Hilarious comedy from Brett Kite
- Superb entertainment from Bobby Socks & Blue Jeans
- Dancing to our fabulous band The Crackerjax
- Dazzling Team Show Blues Brother, Soul Sister Daytime activities including table tennis & archery
- Fun interactive guizzes
- Picturesque lake
- Short drive from the beach



# MUSIC, LAUGHTER, SHOWS & DANCING

Corton Coastal Village, Suffolk

14 October 2013, 4 nights half board Was £344pp, now from only £172pp! Look what's included:

- Delicious buffet breakfasts & 3-course evening meals
- Stylish, upgraded Beach Garden chalet
- Welcome show from our team
- Hilarious comedy from Brett Kite
- Dazzling Team Shows A Night At The Musicals
- Do you Warner Dance? & Warner Pop Choir workshops Use of sport & leisure facilities including indoor
- heated swimming pool & new crazy golf Range of fun daytime activities
- Interactive quizzes & brain teasers

388 399 quoting 89RBC Book by 26 JULY 2013 0800 To book call free:

FRIDAY, JULY 19, 2013 | **EASTERN DAILY PRESS** 

# **PUBLIC NOTICES AND TENDERS**

## The Norwich Northern Distributor Road Development Consent Order Notice Publicising the Preliminary Environmental Information Report



Notice is hereby given that Norfolk County Council of County Hall, Martineau Lane, Norwich NR1 2DH has produced a Preliminary Environmental Information Report (PEIR) for Norwich Northern Distributor Road, including the Postwick Hub Junction (NDR).

The proposed NDR comprises a 20km primarily dual carriageway road around north Norwich linking the A1067 Fakenham Road near Attlebridge to the A47 at Postwick. It includes roundabout junctions with the main radial routes running into and out of Norwich on the north and east side of the city and grade-separated junctions (i.e. involving a bridge over the carriageway and slip roads) with the A140 Cromer Road and the A47 at Postwick. Facilities for pedestrians, cyclists and horse riders are proposed. including new bridleways adjacent to the NDR and facilities within new bridges over the NDR. The NDR will require the dosure of a number of existing roads. The NDR is a Nationally Significant Infrastructure Project (NSIP) for which a Development Consent Order (DCO) is necessary under the Planning Act 2008. It requires Environmental Impact Assessment (EIA), the results of which will be reported in an Environmental Statement (ES) that will accompany the application for development consent. Preliminary environmental information will be available as part of pre-application consultations and this notice outlines when and where the

The PEIR may be viewed, free of charge from 15 July 2013, at the locations detailed in this notice or on Norfolk County Council's website - www.norfolk. gov.uk/tfn. Hard copies can also be requested (free of charge) from NCC. Requests for a copy of the PEIR should be made by:

Preliminary Environmental Information Report

- writing to Norwich Northern Distributor Road Norfolk County Council, Martineau Lane, Norwich, NR1 2DH
- · e-mailing norwich.transport@norfolk.gov.uk
- telephoning 0344 800 8020

(PEIR) can be inspected.

Mike Jackson Director of Environment, Transport & Development

Library Details	Mon	Tue	Wed	Thu	Fri	Sat	Sun
<b>Norwich Millennium Library</b> - The Forum, Mi <b>ll</b> ennium Plain, Norwich, NR2 1AW	9am - 8pm	9am - 5pm	C <b>l</b> osed				
<b>Norwich Plumstead Road Library -</b> Plumstead Road, Norwich, NR1 4JS	Closed	1pm - 7pm	10am - 1pm 2pm - 5pm	1pm - 7pm	10am - 1pm 2pm - 5pm	10am - 3:30pm	Closed
<b>Norwich St Williams Way Library</b> - St Williams Loke, St Williams Way, Norwich, NR7 OAJ	10am - 1pm 2pm - 5pm	2pm - 8pm	Closed	10am - 1pm 2pm - 5pm	10am - 1pm 2pm - 5pm	10am - 1pm	C <b>l</b> osed
<b>Blofield Library</b> - The Reading Room, Blofield, NR13 4RQ	2pm - 5pm	Closed	9am - 1pm 2pm - 5pm	Closed	9am - 1pm	9am - 1pm	Closed
Brundall Library - 90 The Street, Brundall, NR13 5LH	10am - 1pm	2pm - 7pm	Closed	10am - 1pm	2pm - 5pm	10am - 1pm	Closed
Costessey Library - Breckland Road, Costessey, Norwich, NR5 ORW	9am - 1pm 2pm - 5pm	2pm - 7:30pm	9am - 1pm 2pm - 5pm	Closed	9am - 1pm 2pm - 5pm	9am - 1pm	C <b>l</b> osed
Earlham Library - Colman Road, Norwich, NR4 7HG	1pm - 5pm	10am - 5pm	10am - 5pm	10am - 7pm	10am - 5pm	10am - 5pm	Closed
<b>Hellesdon Library</b> - Woodview Road, He <b>ll</b> esdon, Norwich, NR6 5SR	10am - 1pm	10am - 1pm 2pm - 5pm	10am - 1pm 2pm - 5pm	10am - 1pm 2pm - 8pm	10am - 1pm 2pm - 5pm	10am -1pm	C <b>l</b> osed
Mile Cross Library - Aylsham Road, Norwich, NR3 2RJ	Closed	2pm - 7:30pm	10am - 5:30pm	10am - 5:30pm	10am - 5:30pm	10am - 1pm	Closed
<b>Sprowston Library</b> - Recreation Ground Road, Sprowston, Norwich, NR7 8EW	Closed	9am - 1pm 2pm - 8pm	9am - 1pm 2pm - 5pm	9am - 1pm 2pm - 5pm	9am - 1pm 2pm - 5pm	10am - 4pm	Closed
<b>Taverham Library</b> - Sandy Lane, Taverham, Norwich, NR8 6JR	9am - 1pm 2pm - 5pm	9am - 1pm	2pm - 5pm	2pm - 8pm	9am - 1pm 2pm - 5pm	9am - 1pm	Closed
<b>West Earlham Library</b> - 17/18 Earlham West Centre, Norwich, NR5 8AD	Closed	9am - 1pm 2pm - 6pm	Closed	9am - 1pm 2pm - 6pm	Closed	9am - 1pm	C <b>l</b> osed

Local Authority Offices	Mon	Tue	Wed	Thu	Fri	Sat	Sun
Norfolk County Council - County Hall, Martineau Lane, Norwich, NR1 2DH	8:45am - 5:30pm	8:45am - 5:30pm	8:45am - 5:30pm	8:45am - 5:30pm	8:45am - 5pm	Closed	Closed
<b>Broadland District Council</b> - Thorpe Lodge, 1 Yarmouth Road, Norwich, NR7 ODU	8:30am - 5pm	Closed	C <b>l</b> osed				
<b>Broads Authority</b> - Yare House, 62-64 Thorpe Road, Norwich, NR1 1RY	9am - 5pm	Closed	Closed				
Norwich City Council - City Hall, St Peters Street, Norwich, NR2 1NH	8:45am - 5pm	8:45am - 5pm	1pm - 5pm	8:45am - 5pm	8:45am - 5pm	Closed	Closed
South Norfolk District Council - South Norfolk House, Swan Lane, Long Stratton, NR15 2XE	8:45am - 5pm	8:45am - 5pm	8:45am - 5pm	8:45am - 5pm	8:45am - 4:15pm	Closed	C <b>l</b> osed

All venues above will be closed on Monday 26 August 2013

# Reader Travel Warner Leisure Hotels

**JUST FOR GROWN-UPS** 

## **DRINKS INCLUSIVE -SENSATIONAL SOUNDS WITH** MICHAEL JACKSON TRIBUTE

**Gunton Hall Hotel, Suffolk** 

2 August 2013, 3 nights half board Was £399pp, now from only £222pp! Look what's included:

- Stylish, upgraded Premier chalet
- Sumptuous buffet breakfasts & 3-course evening meals
- Fantastic tribute to Michael Jackson from Jackson
- Hilarious comedy from Maxi Mann
- Dazzling Team Show Boogie Fever
- Dancing to our fabulous band The Crackerjax
- Do you Warner Dance? & Warner Pop Choir workshops
- 4-rink indoor bowls hall

standard tea & coffee

- Peaceful woodland location
- Plus drinks inclusive from 6pm midnight from a selection of house wine by the glass, draught lagers & beers, house spirits, pumped mixers and



### **50S SOUNDS WITH GREGGI G & THE CRAZY GANG**

### Corton Coastal Village, Suffolk

9 August 2013, 3 nights half board Was £324pp, now from only £175pp! Look what's included:

- Delicious buffet breakfasts & 3-course evening meals
- Stylish, upgraded Beach Garden chalet
- Dancing to our fabulous band White Magic
- Fantastic entertainment from rock 'n' roll band Greggi G & The Crazy Gang
- Dazzling Teams Show Dream Lover
- Hilarious comedy from Maxi Mann
- Range of fun activities including hula aerobics & tenpin bowling
- New games lawn with 9-hole crazy golf and archery
- Brainteasers & afternoon quizzes



## **INTRODUCING FANTASTIC BOBBY SOCKS & BLUE JEANS SHOW**

### **Gunton Hall Coastal Village,** Suffolk

16 August 2013, 3 nights half board Was £354pp, now from only £189pp! Look what's included

- Stylish, upgraded Premier chalet
- Sumptuous buffet breakfasts & 3-course evening meals
- Hilarious comedy from Brett Kite
- Superb entertainment from Bobby Socks & Blue Jeans
- Dancing to our fabulous band The Crackerjax
- Dazzling Team Show Blues Brother, Soul Sister
- Daytime activities including table tennis & archery
- Fun interactive auizzes
- Picturesque lake
- Short drive from the beach



## **MUSIC, LAUGHTER, SHOWS** & DANCING

### Corton Coastal Village, Suffolk

14 October 2013, 4 nights half board Was £344pp, now from only £172pp! Look what's included:

- Delicious buffet breakfasts & 3-course evening meals
- Stylish, upgraded Beach Garden chalet
- Welcome show from our team
- Hilarious comedy from Brett Kite
- Dazzling Team Shows A Night At The Musicals
- Do you Warner Dance? & Warner Pop Choir workshops
- Use of sport & leisure facilities including indoor heated swimming pool & new crazy golf
- Range of fun daytime activities
- Interactive quizzes & brain teasers
- Pebbled beach garden

388 399 quoting 89RBC Book by 26 JULY 2013 To book call free: 0800

Give a dea

Agricultural

Buy and sell

online

alu.op.

your madhinery

agriculturaltrader

**PROPERTY** 

BECCLES AREA 2/3 bed.

Mobile home to let, no pets, price on enquiry. Tel. 07795 055250 or Bill 07940 882928.

EX council properties bought for cash, vacant or with tenants. Please contact 01603 510103 (JH)

HOUSES & Flats bought

82,000 readers

Removals & Storage

for cash, any condition, immediate decision. Please contact 01603 510103 (JH)

MR Cheap Moves. Single items. £20. Tel. 07551 996462

MAN & Van, very reliable, all removals & clearances, dumping & clearing, cheap rates, 07845 791723

MAN & VAN. Small Removals/Part Loads. Clearances Undertaken. Call Paul on 07766 321296 or 01603 211769

Agency C.E.N.S 100% British Escorts Visiting you in East Anglia 7 nights a week Call mobile 07980 297985

visit our website www.agencycens.com

OLDER WOMEN JUST FOR YOU! 36P LIVE CHAT 0909 742 3173

**BEV DOES** TUVE **121 CHAT** 

Adult Personal Section

Please Call 01493

335000



SMALL ADS

Norwich Advertiser Tel: 01603 693853 www.Advertiser24.co.uk



Staycation: holidaying in sunny Hunny

Win a luxury break at a country hotel

NOW you can catch up with all your favourite features at.



r advertising please contact Helen Silvester on 01603 772497

Norfolk County Council at your service



yarmouthgreyhoundhomefinders.co.uk

LABRADOR puppies, high pedigree, Dam Brindley Bay, Sire is Long Walk Hawk, 3 dogs & 3 bitches, loads of trial wins, 1 golden & 5 black. All £450 each 01379 586205 or 07769 645928

Poultry & Livestock

11 varieties of POL Pullets. Ready now. Fully vaccinated. 01379 586288. estoppoultryshop.com

A Man and Van with Luton Body from £30. Reliable and Helpful, Fully Insured. Call Jason on 01493 700407 or 07747 054671

MAN-N-VAN REMOVALS 7 days. Clearances Tel: 01953 488919

# **PUBLIC NOTICES**

# The Norwich Northern Distributor Road Development Consent Order Notice Publicising the Preliminary Environmental Information Report

Notice is hereby given that Norfolk County Council of County Hall, Martineau Lane, Norwich NR1 2DH has produced a Preliminary Environmental Information Report (PEIR) for Norwich Northern Distributor Road,

including the Postwick Hub Junction (NDR). The proposed NDR comprises a 20km primarily dual carriageway road around north Norwich linking the A1067 Fakenham Road near Attlebridge to the A47 at Postwick. It includes roundabout junctions with the main radial routes running into and out of Norwich on the north and east side of the city and grade-separated junctions (i.e. involving a bridge over the carriageway and slip roads) with the A140 Cromer Road and the A47 at Postwick. Facilities for pedestrians, cyclists and horse riders are proposed, including new bridleways adjacent to the NDR and facilities within new bridges over the NDR. The NDR will require the closure of a number of existing roads. The NDR is a Nationally Significant Infrastructure Project (NSIP) for which a Development Consent Order (DCO) is necessary under the Planning Act 2008. It requires Environmental Impact Assessment (EIA), the results of which will be reported in an Environmental Statement (ES) that will accompany the application for development consent. Preliminary environmental information will be available as part of pre-application consultations and this notice outlines when and where the Preliminary Environmental Information Report (PEIR) can be inspected.

The PEIR may be viewed, free of charge from 15 July 2013, at the locations detailed in this notice or on Norfolk County Council's website - www.norfolk. gov.uk/tfn. Hard copies can also be requested (free of charge) from NCC. Requests for a copy of the PEIR should be made by:

- · writing to Norwich Northern Distributor Road, Norfolk County Council, Martineau Lane, Norwich, NR1 2DH
- e-mailing norwich.transport@norfolk.gov.uk
- telephoning 0344 800 8020

Mike Jackson Director of Environment, Transport & Development

Sun Thu Wed Library Details 9am - 8pm Closed 9am - 5pm 9am - 8pm Norwich Millennium Library - The Forum, Millennium 9am - 8pm

Local Authority Offices	Mon	Tue	Wed	Thu.	Fri	Sat	Sun
Norfolk County Council - County Hall, Martineau Lane, Norwich, NR1 2DH	A STATE OF THE PARTY OF THE PAR	8:45am - 5:30pm	8:45am - 5:30pm	8:45am - 5:30pm	8:45am - 5pm	Closed	Closed
Broadland District Council - Thorpe Lodge, 1  Yarmouth Road, Norwich, NR7 0DU	8:30am - 5pm	8:30am - 5pm	8:30am - 5pm	8:30am - 5pm	8:30am - 5pm	Closed	Closed
Broads Authority - Yare House, 62-64 Thorpe Road, Norwich, NR1 1RY	9am - 5pm	9am - 5pm	9am - 5pm	9am - 5pm	9am - 5pm	Closed	Closed
Norwich City Council - City Hall, St Peters Street, Norwich, NR2 1NH	8:45am - 5pm	8:45am - 5pm	1pm - 5pm	8:45am - 5pm	8:45am - 5pm	Closed	Closed
South Norfolk District Council - South Norfolk House, Swan Lane, Long Stratton, NR15 2XE	8:45am - 5pm	8:45am - 5pm	8:45am - 5pm	8:45am - 5pm	8:45am - 4:15pm	Closed	Closed

All venues above will be closed on Monday 26 August 2013

Julii Opini		300074001 3003010		THE STATE OF	and a state	Ole and
Closed	1pm - 7pm	10am - 1pm 2pm - 5pm	1pm - 7pm	10am - 1pm 2pm - 5pm	10am - 3:30pm	Closed
10am - 1pm 2pm - 5pm	2pm - 8pm	Closed	10am - 1pm 2pm - 5pm	10am - 1pm 2pm - 5pm	10am - 1pm	Closed
2pm - 5pm	Closed	9am - 1pm 2pm - 5pm	Closed	9am - 1pm	9am - 1pm	Closed
10am - 1pm	2pm - 7pm	Closed	10am - 1pm	2pm - 5pm	10am - 1pm	Closed
9am - 1pm	2pm - 7:30pm	9am - 1pm 2pm - 5pm	Closed	9am - 1pm 2pm - 5pm	9am - 1pm	Closed
	10am - 5pm	10am - 5pm	10am - 7pm	10am - 5pm	10am - 5pm	Closed
10am - 1pm	10am - 1pm 2pm - 5pm	10am - 1pm 2pm - 5pm	10am - 1pm 2pm - 8pm	10am - 1pm 2pm - 5pm	10am -1pm	Closed
Closed	2pm - 7:30pm	10am - 5:30pm	10am - 5:30pm	10am - 5:30pm	10am - 1pm	Closed
Closed	9am - 1pm 2pm - 8pm	9am - 1pm 2pm - 5pm	9am - 1pm 2pm - 5pm	9am - 1pm 2pm - 5pm	10am - 4pm	Closed
9am - 1pm 2pm - 5pm	9am - 1pm	2pm - 5pm	2pm - 8pm	9am - 1pm 2pm - 5pm	9am - 1pm	Closed
Closed	9am - 1pm 2pm - 6pm	Closed	9am - 1pm 2pm - 6pm	Closed	9am - 1pm	Closed
	Closed  10am - 1pm 2pm - 5pm 2pm - 5pm  10am - 1pm 9am - 1pm 2pm - 5pm 10am - 1pm Closed Closed  9am - 1pm 2pm - 5pm	Closed 1pm - 7pm  10am - 1pm 2pm - 8pm 2pm - 5pm Closed  10am - 1pm 2pm - 7pm 9am - 1pm 2pm - 7:30pm 1pm - 5pm 10am - 1pm 2pm - 5pm Closed 2pm - 7:30pm Closed 2pm - 7:30pm 2pm - 8pm 9am - 1pm 2pm - 8pm 9am - 1pm 2pm - 8pm 9am - 1pm 2pm - 5pm Closed 9am - 1pm	Closed         1pm - 7pm         10am - 1pm 2pm - 5pm           10am - 1pm 2pm - 5pm         2pm - 8pm         Closed           2pm - 5pm         Closed         9am - 1pm 2pm - 5pm           10am - 1pm         2pm - 7pm         Closed           9am - 1pm 2pm - 7:30pm         9am - 1pm 2pm - 5pm           1pm - 5pm         10am - 5pm         10am - 5pm           10am - 1pm 2pm - 5pm         10am - 1pm 2pm - 5pm           10sed         2pm - 7:30pm         10am - 1pm 2pm - 5pm           Closed         9am - 1pm 2pm - 5pm         9am - 1pm 2pm - 5pm           9am - 1pm 2pm - 5pm         2pm - 5pm         2pm - 5pm           Closed         9am - 1pm 2pm - 5pm         2pm - 5pm           Closed         9am - 1pm         2pm - 5pm           Closed         9am - 1pm         2pm - 5pm	Closed         1pm - 7pm         10am - 1pm 2pm - 5pm         1pm - 7pm           10am - 1pm 2pm - 5pm         2pm - 8pm         Closed         10am - 1pm 2pm - 5pm           2pm - 5pm         Closed         9am - 1pm 2pm - 5pm         Closed           10am - 1pm         2pm - 7pm         Closed         10am - 1pm           9am - 1pm 2pm - 5pm         2pm - 7:30pm         9am - 1pm 2pm - 5pm         Closed           1pm - 5pm         10am - 5pm         10am - 5pm         10am - 7pm           10am - 1pm         10am - 1pm 2pm - 5pm         10am - 1pm 2pm - 8pm           10sed         2pm - 7:30pm         10am - 5:30pm         10am - 5:30pm           10sed         2pm - 7:30pm         9am - 1pm 2pm - 5pm         2pm - 5pm           2pm - 8pm         2pm - 5pm         2pm - 5pm         2pm - 5pm           9am - 1pm 2pm - 5pm         2pm - 5pm         2pm - 5pm         2pm - 8pm           10sed         9am - 1pm         2pm - 5pm         2pm - 8pm         2pm - 5pm           10sed         9am - 1pm         2pm - 5pm         2pm - 5pm         2pm - 5pm	Closed         1pm - 7pm         10am - 1pm 2pm - 5pm         10am - 1pm 2pm - 5pm         10am - 1pm 2pm - 5pm           10am - 1pm 2pm - 5pm         2pm - 8pm         Closed         10am - 1pm 2pm - 5pm         10am - 1pm 2pm - 5pm           2pm - 5pm         Closed         9am - 1pm 2pm - 5pm         Closed         9am - 1pm           10am - 1pm         2pm - 7pm         Closed         10am - 1pm         2pm - 5pm           9am - 1pm 2pm - 5pm         2pm - 7:30pm         9am - 1pm         Closed         9am - 1pm           2pm - 5pm         10am - 5pm         10am - 7pm         10am - 5pm           10am - 1pm         10am - 5pm         10am - 1pm         10am - 5pm           10am - 1pm         2pm - 5pm         10am - 1pm         10am - 1pm           2pm - 5pm         2pm - 5pm         10am - 1pm         2pm - 5pm           Closed         2pm - 7:30pm         10am - 5:30pm         10am - 5:30pm           Closed         9am - 1pm         2pm - 5pm         2pm - 5pm           9am - 1pm         2pm - 5pm         2pm - 5pm         2pm - 5pm           9am - 1pm         2pm - 5pm         2pm - 5pm         2pm - 5pm           9am - 1pm         2pm - 5pm         2pm - 5pm         2pm - 5pm	Closed         1pm - 7pm         10am - 1pm 2pm - 5pm         9am - 1pm 2pm - 5pm         10am - 1pm 2pm - 5pm         <

21'5	Talk	STEAM A
T ANGLIA'S	Let's	



BEST



In the August issue

Carol Bundock: I'm 60 - but I don't feel old

Wartime Yanks: life over here in their own words

Subscribe today, call 08448 480846



pive a dog

An affectionately playful boy, Tommo is good with children, he will make a fun, family pet

Co-ordinator David Jone on 0845 458 3797

yarmouthgreyhoundhomefinders.co.uk

LABRADOR puppies, high pedigree, Dam Brindley Bay, Sire is Long Walk Hawk, 3 dogs & 3 bitches, loads of trial wins, 1 golden & 5 black. All £450 each 01379 586205 or 07769 645928

Tommo



Agricultural

**Buy and sell** 

online

www.

ago,uk

wour machinery

agriculturaltrader



MAN & Van, very reliable, all removals & clearances, dumping & clearing, cheap rates, 07845 791723

MAN & VAN. Small Removals/Part Loads. Clearances Undertaken. Call Paul on 07766 321296 or 01603 211769

MR Cheap Moves. Single items. £20. Tel. 07551 996462

ency C.E.N.S

BECCLES AREA 2/3 bed. Mobile home to let, no pets, price on enquiry. Tel. 07795 055250 or Bill 07940 882928.

Accommodation To

Let

**Property Wanted** EX council properties ought for cash, vacant or

with tenants. Please contact 01603 510103 (JH) visit our w HOUSES & Flats bought for cash, any condition, immediate decision. Please contact 01603 510103 (JH)





**5 { 1** CHEAP SEX CHAT PURE ADULT XXX 0909 864 0677











82,000 readers will see this.

Poultry & Livestock

11 varieties of POL Pullets. Ready now. Fully vaccinated. 01379 586288. oppoultryshop.com

the Preliminary Environmental Information Report

A Man and Van with Luton Body from £30. Reliable and Helpful, Fully Insured. Call Jason on 01493 700407 or 07747 054671

> MAN-N-VAN REMOVALS 7 days. Clearances Tel: 01953 488919

82,000 readers

lemovals & Storage

will see this.

# **PUBLIC NOTICES**

The Norwich Northern Distributor Road Development Consent Order Notice Publicising

# Norfolk County Council at your service

For advertising please contact Helen Silvester on 01603 772497

Notice is hereby given that Norfolk County Council of County Hall, Martineau Lane, Norwich NR1 2DH has produced a Preliminary Environmental Information Report (PEIR) for Norwich Northern Distributor Road including the Postwick Hub Tunction (NDR) The proposed NDR comprises a 20km primarily dual carriageway road around north Norwich linking the A1067 Fakenham Road near Attlebridge to the A47 at Postwick It includes roundabout junctions with the main radial routes running into and out of

Norwich on the north and east side of the city and grade-separated junctions (i.e. involving a bridge over the carriageway and slip roads) with the A140 Cromer Road and the A47 at Postwick. Facilities for pedestrians, cyclists and horse riders are proposed including new bridleways adjacent to the NDR and facilities within new bridges over the NDR. The NDR will require the dosure of a number of existing roads. The NDR is a Nationally Significant Infrastructure Project (NSIP) for which a Development Consent Order (DCO) is necessary under the Planning Act 2008. It requires Environmental Impact Assessment (EIA), the results of which will be reported in an Environmental Statement (ES) that will accompany the application for development consent.

Preliminary environmental information will be available as part of pre-application consultations and this notice outlines when and where the Preliminary Environmental Information Report (PEIR) can be inspected.

The PEIR may be viewed, free of charge from 15 July 2013, at the locations detailed in this notice or on Norfolk County Council's website - www.norfolk. gov.uk/tfn. Hard copies can also be requested (free of charge) from NCC. Requests for a copy of the PEIR should be made by:

- writing to Norwich Northern Distributor Road. Norfolk County Council, Martineau Lane, Norwich, NR1 2DH
- · e-mailing norwich.transport@norfolk.gov.uk
- telephoning 0344 800 8020 Mike Jackson

Director of Environment Transport & Development 12 July 2013



Local Authority Offices	Mon	Tue	Wed	Thu	Fri	Sat	Sun
Norfolk County Council - County Hall, Martineau Lane, Norwich, NR1 2DH	8:45am - 5:30pm	8:45am - 5:30pm	8:45am - 5:30pm	8:45am - 5:30pm	8:45am - 5pm	Closed	Closed
<b>Broadland District Council</b> - Thorpe Lodge, 1 Yarmouth Road, Norwich, NR7 ODU	8:30am - 5pm	C <b>l</b> osed	C <b>l</b> osed				
<b>Broads Authority</b> - Yare House, 62-64 Thorpe Road, Norwich, NR1 1RY	9am - 5pm	Closed	Closed				
<b>Norwich City Council</b> - City Hall, St Peters Street, Norwich, NR2 1NH	8:45am - 5pm	8:45am - 5pm	1pm - 5pm	8:45am - 5pm	8:45am - 5pm	Closed	C <b>l</b> osed
South Norfolk District Council - South Norfolk House, Swan Lane, Long Stratton, NR15 2XE	8:45am - 5pm	8:45am - 5pm	8:45am - 5pm	8:45am - 5pm	8:45am - 4:15pm	Closed	Closed

All venues above will be closed on Monday 26 August 2013

# The Norwich Northern Distributor Road Development Consent Order Notice Publicising the Preliminary Environmental Information Report

# Norfolk County Council at your service

Notice is hereby given that Norfolk County Council of County Hall, Martineau Lane, Norwich NR1 2DH has produced a Preliminary Environmental Information Report (PEIR) for Norwich Northern Distributor Road, including the Postwick Hub Junction (NDR).

The proposed NDR comprises a 20km primarily dual carriageway road around north Norwich linking the A1067 Fakenham Road near Attlebridge to the A47 at Postwick. It includes roundabout junctions with the main radial routes running into and out of Norwich on the north and east side of the city and grade-separated junctions (i.e. involving a bridge over the carriageway and slip roads) with the A140 Cromer Road and the A47 at Postwick. Facilities for pedestrians, cyclists and horse riders are proposed, including new bridleways adjacent to the NDR and facilities within new bridges over the NDR. The NDR will require the closure of a number of existing roads. The NDR is a Nationally Significant Infrastructure Project (NSIP) for which a Development Consent Order (DCO) is necessary under the Planning Act 2008. It requires Environmental Impact Assessment (EIA), the results of which will be reported in an Environmental Statement (ES) that will accompany the application for development consent. Preliminary environmental information will be

available as part of pre-application consultations and this notice outlines when and where the Preliminary Environmental Information Report (PEIR) can be inspected. The PEIR may be viewed, free of charge from 15

July 2013, at the locations detailed in this notice or on Norfolk County Council's website - www.norfolk. gov.uk/tfn. Hard copies can also be requested (free of charge) from NCC. Requests for a copy of the PEIR should be made by: writing to Norwich Northern Distributor Road,

- Norfolk County Council, Martineau Lane, Norwich, NR1 2DH
- e-mailing norwich.transport@norfolk.gov.uk
- telephoning 0344 800 8020

Mike Jackson Director of Environment, Transport & Development

Library Details	Mon	Tue	Wed	Thu	Fri	Sat	Sun
Norwich Millennium Library - The Forum, Millennium Plain, Norwich, NR2 1AW	9am - 8pm	9am - 8pm	9am - 8pm	9am - 8pm	9am <sub>.</sub> - 8pm	9am - 5pm	Closed
Norwich Plumstead Road Library - Plumstead Road, Norwich, NR1 4JS	Closed	. 1pm - 7pm	10am - 1pm 2pm - 5pm	1pm - 7pm	10am - 1pm 2pm - 5pm	10am - 3:30pm	Closed
Norwich St Williams Way Library - St Williams Loke, St Williams Way, Norwich, NR7 0AJ	10am - 1pm 2pm - 5pm	2pm - 8pm	Closed	10am - 1pm 2pm - 5pm	10am - 1pm 2pm - 5pm	10am - 1pm	Closed
Blofield Library - The Reading Room, Blofield, NR13 4RQ	2pm - 5pm	Closed	9am - 1pm 2pm - 5pm	Closed	9am - 1pm	9am - 1pm	Closed
Brundall Library - 90 The Street, Brundall, NR13 5LH	10am - 1pm	2pm - 7pm	Closed	10am - 1pm	2pm - 5pm	10am - 1pm	Closed
Costessey Library - Breckland Road, Costessey, Norwich, NRS ORW	9am - 1pm 2pm - 5pm	2pm - 7:30pm	9am - 1pm 2pm - 5pm	Closed	9am - 1pm 2pm - 5pm	9am - 1pm	Closed
Earlham Library - Colman Road, Norwich, NR4 7HG	1pm - 5pm	10am - 5pm	10am - 5pm	10am - 7pm	10am - 5pm	10am - 5pm	Closed
Hellesdon Library - Woodview Road, Hellesdon, Norwich, NR6 5SR	10am - 1pm	10am - 1pm 2pm - 5pm	10am - 1pm 2pm - 5pm	10am - 1pm 2pm - 8pm	10am - 1pm 2pm - 5pm	10am -1pm	Closed
Mile Cross Library - Aylsham Road, Norwich, NR3 2RJ	Closed	2pm - 7:30pm	10am - 5:30pm	10am - 5:30pm	10am - 5:30pm	10am - 1pm	Closed
Sprowston Library - Recreation Ground Road, Sprowston, Norwich, NR7 8EW	Closed	9am - 1pm 2pm - 8pm	9am - 1pm 2pm - 5pm	9am - 1pm 2pm - 5pm	9am - 1pm 2pm - 5pm	10am - 4pm	Closed
Taverham Library - Sandy Lane, Taverham, Norwich, NR8 6JR	9am - 1pm 2pm - 5pm	9am - 1pm	2pm - 5pm	2pm - 8pm	9am - 1pm 2pm - 5pm	9am - 1pm	Closed
West Earlham Library - 17/18 Earlham West Centre, Norwich, NR5 8AD	Closed	9am - 1pm 2pm - 6pm	Closed	9am - 1pm 2pm - 6pm	Closed	9am - 1pm	Closed

Local Authority Offices	Mon	Tue	Wed	Thu	Fri	Sat	Sun
Norfolk County Council - County Hall, Martineau Lane, Norwich, NR1 2DH		8:45am - 5:30pm	8:45am - 5:30pm	8:45am - 5:30pm	8:45am - 5pm	Closed	Closed
Broadland District Council - Thorpe Lodge, 1 Yarmouth Road, Norwich, NR7 0DU	8:30am - 5pm	8:30am - 5pm	8:30am - 5pm	8:30am - 5pm	8:30am - 5pm	Closed	Closed
Broads Authority - Yare House, 62-64 Thorpe Road, Norwich, NR1 1RY	9am - 5pm	9am - 5pm	9am - 5pm	9am - 5pm	9am - 5pm	Closed	Closed
Norwich City Council - City Hall, St Peters Street, Norwich, NR2 1NH	8:45am - 5pm	8:45am - 5pm	1pm - 5pm	8:45am - 5pm	8:45am - 5pm	Closed	Closed
South Norfolk District Council - South Norfolk House, Swan Lane, Long Stratton, NR15 2XE	8:45am - 5pm	8:45am - 5pm	8:45am - 5pm	8:45am - 5pm	8:45am - 4:15pm	Closed	Closed

All venues above will be closed on Monday 26 August 2013

# Reader Travel Warner eisure Hotels

# **DRINKS INCLUSIVE -**SENSATIONAL SOUNDS WITH MICHAEL JACKSON TRIBUTE Gunton Hall Hotel, Suffolk

2 August 2013, 3 nights half board Was £399pp, now from only £222pp! Look what's included:

- Stylish, upgraded Premier chalet
- Sumptuous buffet breakfasts & 3-course evening meals
- Fantastic tribute to Michael Jackson from Jackson
- Hilarious comedy from Maxi Mann
- Dazzling Team Show Boogie Fever
- Dancing to our fabulous band The Crackerjax
- Do you Warner Dance? & Warner Pop Choir workshops
- 4-rink indoor bowls hall
- Peaceful woodland location
- Plus drinks inclusive from 6pm midnight from a selection of house wine by the glass, draught lagers & beers, house spirits, pumped mixers and standard tea & coffee



# **50S SOUNDS WITH GREGGI G & THE CRAZY GANG**

Corton Coastal Village, Suffolk

9 August 2013, 3 nights half board Was £324pp, now from only £175pp!

- Look what's included: Delicious buffet breakfasts & 3-course evening meals
- Stylish, upgraded Beach Garden chalet
- Dancing to our fabulous band White Magic
- Fantastic entertainment from rock 'n' roll band Greggi G & The Crazy Gang
- Dazzling Teams Show Dream Lover
- Hilarious comedy from Maxi Mann
- Range of fun activities including hula aerobics &
- New games lawn with 9-hole crazy golf and archery
- Brainteasers & afternoon quizzes



# INTRODUCING FANTASTIC **BOBBY SOCKS & BLUE JEANS SHOW** Gunton Hall Coastal Village,

16 August 2013, 3 nights half board Was £354pp, now from only £189pp! Look what's included:

- Stylish, upgraded Prémier chalet
- Sumptuous buffet breakfasts & 3-course evening meals
- Hilarious comedy from Brett Kite
- Superb entertainment from Bobby Socks & Blue Jeans
- Dancing to our fabulous band The Crackerjax
- Dazzling Team Show Blues Brother, Soul Sister
- Daytime activities including table tennis & archery
- Fun interactive quizzes
- Picturesque lake



# & DANCING

Corton Coastal Village, Suffolk

14 October 2013, 4 nights half board Was £344pp, now from only £172pp!

- Look what's included: Delicious buffet breakfasts & 3-course evening meals
- Stylish, upgraded Beach Garden chalet
- Welcome show from our team
- Hilarious comedy from Brett Kite
- Dazzling Team Shows A Night At The Musicals
- & Dream Lover Do you Warner Dance? & Warner Pop Choir workshops
- Use of sport & leisure facilities including indoor heated swimming pool & new crazy golf
- Range of fun daytime activities
- Interactive quizzes & brain teasers
- Pebbled beach garden

0800 1 388 399 quoting 89RBC Book by 26 JULY 2013

# The Norwich Northern Distributor Road Development Consent Order Notice Publicising the Preliminary Environmental Information Report



Notice is hereby given that Norfolk County Council of County Hall, Martineau Lane, Norwich NR1 2DH has produced a Preliminary Environmental Information Report (PEIR) for Norwich Northern Distributor Road, including the Postwick Hub Junction (NDR).

The proposed NDR comprises a 20km primarily dual carriageway road around north Norwich linking the A1067 Fakenham Road near Attlebridge to the A47 at Postwick. It includes roundabout junctions with the main radial routes running into and out of Norwich on the north and east side of the city and grade-separated junctions (i.e. involving a bridge over the carriageway and slip roads) with the A140 Cromer Road and the A47 at Postwick Facilities for pedestrians, cyclists and horse riders are proposed. including new bridleways adjacent to the NDR and facilities within new bridges over the NDR. The NDR will require the dosure of a number of existing roads. The NDR is a Nationally Significant Infrastructure Project (NSIP) for which a Development Consent Order (DCO) is necessary under the Planning Act 2008. It requires Environmental Impact Assessment (EIA), the results of which will be reported in an Environmental Statement (ES) that will accompany the application for development consent. Preliminary environmental information will be

available as part of pre-application consultations and this notice outlines when and where the Preliminary Environmental Information Report (PEIR) can be inspected. The PEIR may be viewed, free of charge from 15

July 2013, at the locations detailed in this notice or on Norfolk County Council's website - www.norfolk. gov.uk/tfn. Hard copies can also be requested (free of charge) from NCC. Requests for a copy of the PEIR should be made by:

- writing to Norwich Northern Distributor Road. Norfolk County Council, Martineau Lane, Norwich, NR1 2DH
- e-mailing norwich.transport@norfolk.gov.uk
- telephoning 0344 800 8020

Mike Jackson

Director of Environment, Transport & Development 19 July 2013

Library Details	Mon	Tue	Wed	Thu	Fri	Sat	Sun
<b>Norwich Millennium Library</b> - The Forum, M <b>ill</b> ennium Plain, Norwich, NR2 1AW	9am - 8pm	9am - 5pm	Closed				
<b>Norwich Plumstead Road Library -</b> P <b>l</b> umstead Road, Norwich, NR1 4JS	Closed	1pm - 7pm	10am - 1pm 2pm - 5pm	1pm - 7pm	10am - 1pm 2pm - 5pm	10am - 3:30pm	C <b>l</b> osed
Norwich St Williams Way Library - St Williams Loke, St Williams Way, Norwich, NR7 OAJ	10am - 1pm 2pm - 5pm	2pm - 8pm	Closed	10am - 1pm 2pm - 5pm	10am - 1pm 2pm - 5pm	10am - 1pm	Closed
<b>Biofield Library</b> - The Reading Room, Biofield, NR13 4RQ	2pm - 5pm	Closed	9am - 1pm 2pm - 5pm	C <b>l</b> osed	9am - 1pm	9am - 1pm	Closed
Brundall Library - 90 The Street, Brundall, NR13 5LH	10am - 1pm	2pm - 7pm	Closed	10am - 1pm	2pm - 5pm	10am - 1pm	Closed
Costessey Library - Breckland Road, Costessey, Norwich, NR5 ORW	9am - 1pm 2pm - 5pm	2pm - 7:30pm	9am - 1pm 2pm - 5pm	C <b>l</b> osed	9am - 1pm 2pm - 5pm	9am - 1pm	Closed
Earlham Library - Colman Road, Norwich, NR4 7HG	1pm - 5pm	10am - 5pm	10am - 5pm	10am - 7pm	10am - 5pm	10am - 5pm	Closed
<b>Hellesdon Library</b> - Woodview Road, He <b>ll</b> esdon, Norwich, NR6 5SR	10am - 1pm	10am - 1pm 2pm - 5pm	10am - 1pm 2pm - 5pm	10am - 1pm 2pm - 8pm	10am - 1pm 2pm - 5pm	10am -1pm	Closed
Mile Cross Library - Aylsham Road, Norwich, NR3 2RJ	Closed	2pm - 7:30pm	10am - 5:30pm	10am - 5:30pm	10am - 5:30pm	10am - 1pm	Closed
<b>Sprowston Library</b> - Recreation Ground Road, Sprowston, Norwich, NR7 8EW	Closed	9am - 1pm 2pm - 8pm	9am - 1pm 2pm - 5pm	9am - 1pm 2pm - 5pm	9am - 1pm 2pm - 5pm	10am - 4pm	Closed
<b>Taverham Library</b> - Sandy Lane, Taverham, Norwich, NR8 6JR	9am - 1pm 2pm - 5pm	9am - 1pm	2pm - 5pm	2pm - 8pm	9am - 1pm 2pm - 5pm	9am - 1pm	Closed
<b>West Earlham Library</b> - 17/18 Earlham West Centre, Norwich, NR5 8AD	Closed	9am - 1pm 2pm - 6pm	Closed	9am - 1pm 2pm - 6pm	Closed	9am - 1pm	Closed

Local Authority Offices	Mon	Tue	Wed	Thu	Fri	Sat	Sun
Norfolk County Council - County Hall, Martineau Lane, Norwich, NR1 2DH	8:45am - 5:30pm	8:45am - 5:30pm	8:45am - 5:30pm	8:45am - 5:30pm	8:45am - 5pm	Closed	Closed
<b>Broadland District Council</b> - Thorpe Lodge, 1 Yarmouth Road, Norwich, NR7 ODU	8:30am - 5pm	Closed	Closed				
<b>Broads Authority</b> - Yare House, 62-64 Thorpe Road, Norwich, NR1 1RY	9am - 5pm	Closed	C <b>l</b> osed				
<b>Norwich City Council</b> - City Ha <b>ll</b> , St Peters Street, Norwich, NR2 1NH	8:45am - 5pm	8:45am - 5pm	1pm - 5pm	8:45am - 5pm	8:45am - 5pm	Closed	Closed
<b>South Norfolk District Council</b> - South Norfolk House, Swan Lane, Long Stratton, NR15 2XE	8:45am - 5pm	8:45am - 5pm	8:45am - 5pm	8:45am - 5pm	8:45am - 4:15pm	Closed	Closed

All venues above will be closed on Monday 26 August 2013

# Reader Travel Warner Leisure Hotels

JUST FOR GROWN-UPS

### **DRINKS INCLUSIVE -SENSATIONAL SOUNDS WITH MICHAEL JACKSON TRIBUTE Gunton Hall Hotel, Suffolk**

2 August 2013, 3 nights half board Was £399pp, now from only £222pp! Look what's included:

- Stylish, upgraded Premier chalet
- Sumptuous buffet breakfasts & 3-course evening meals
- Fantastic tribute to Michael Jackson from Jackson
- Hilarious comedy from Maxi Mann
- Dazzling Team Show Boogie Fever
- Dancing to our fabulous band The Crackeriax
- Do you Warner Dance? & Warner Pop Choir workshops
- 4-rink indoor bowls hall
- Peaceful woodland location
- Plus drinks inclusive from 6pm midnight from a selection of house wine by the glass, draught lagers & beers, house spirits, pumped mixers and standard tea & coffee



### **50S SOUNDS WITH GREGGI G & THE CRAZY GANG**

### Corton Coastal Village, Suffolk

9 August 2013, 3 nights half board Was £324pp, now from only £175pp! Look what's included:

- Delicious buffet breakfasts & 3-course evening meals
- Stylish, upgraded Beach Garden chalet
- Dancing to our fabulous band White Magic
- Fantastic entertainment from rock 'n' roll band Greggi G & The Crazy Gang
- Dazzlina Teams Show Dream Lover
- Hilarious comedy from Maxi Mann
- Range of fun activities including hula gerobics &
- New games lawn with 9-hole crazy golf and archery
- Brainteasers & afternoon quizzes



### **INTRODUCING FANTASTIC BOBBY SOCKS & BLUE JEANS SHOW Gunton Hall Coastal Village,** Suffolk

16 August 2013, 3 nights half board Was £354pp, now from only £189pp! Look what's included:

### • Stylish, upgraded Premier chalet

- Sumptuous buffet breakfasts & 3-course evening meals
- Hilarious comedy from Brett Kite
- Superb entertainment from Bobby Socks & Blue Jeans
- Dancing to our fabulous band The Crackerjax
- Dazzling Team Show Blues Brother, Soul Sister
- Daytime activities including table tennis & archery
- Fun interactive quizzes
- Picturesaue lake
- · Short drive from the beach



# **MUSIC, LAUGHTER, SHOWS** & DANCING

### Corton Coastal Village, Suffolk

14 October 2013, 4 nights half board Was £344pp, now from only £172pp! Look what's included:

- Delicious buffet breakfasts & 3-course evening meals
- Stylish, upgraded Beach Garden chalet
- Welcome show from our team
- Hilarious comedy from Brett Kite
- Dazzling Team Shows A Night At The Musicals & Dream Lover
- Do you Warner Dance? & Warner Pop Choir workshops
- Use of sport & leisure facilities including indoor heated swimming pool & new crazy golf
- Range of fun daytime activities
- Interactive quizzes & brain teasers

388 399 quoting 89RBC Book by 26 JULY 2013 To book call free: