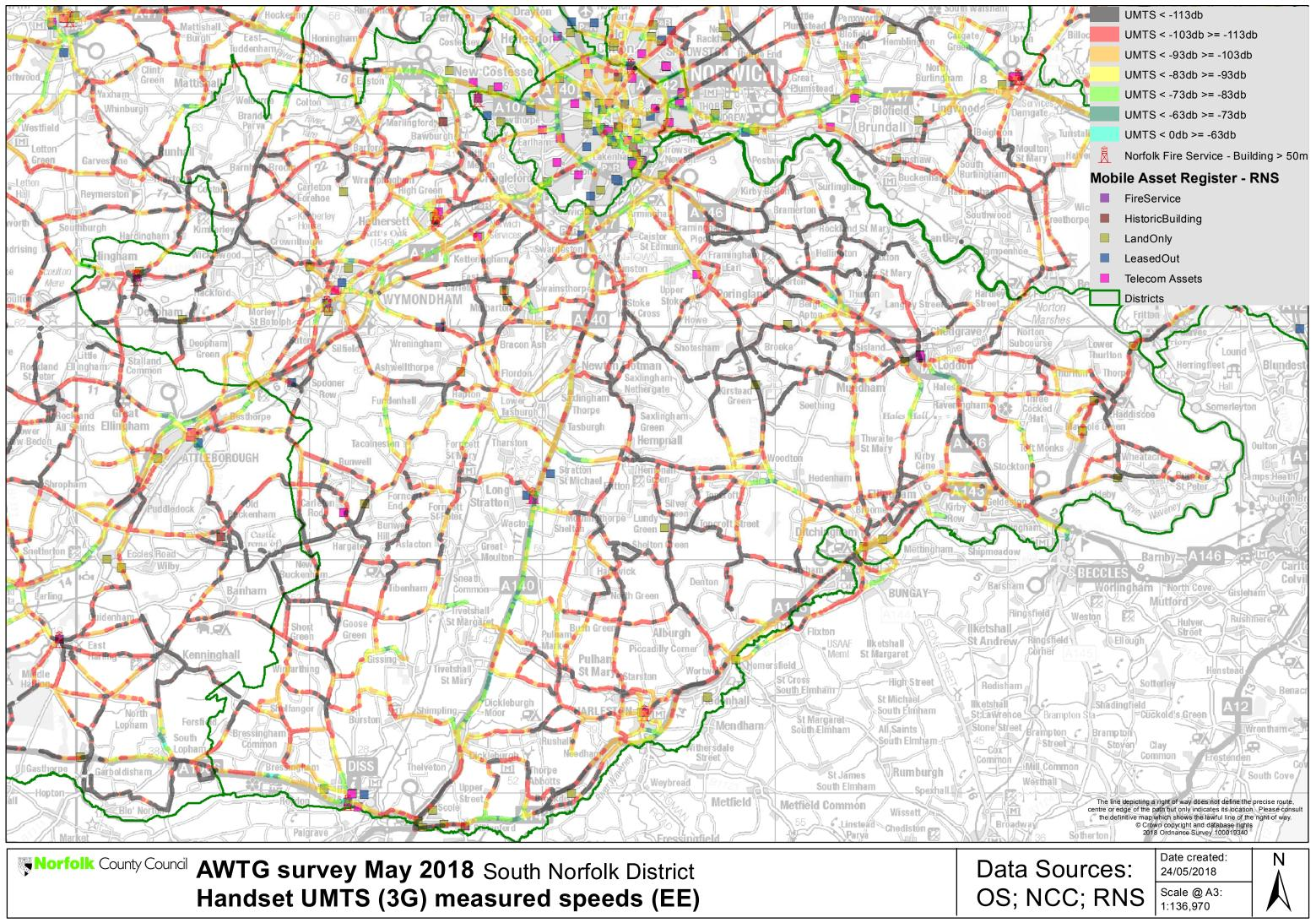
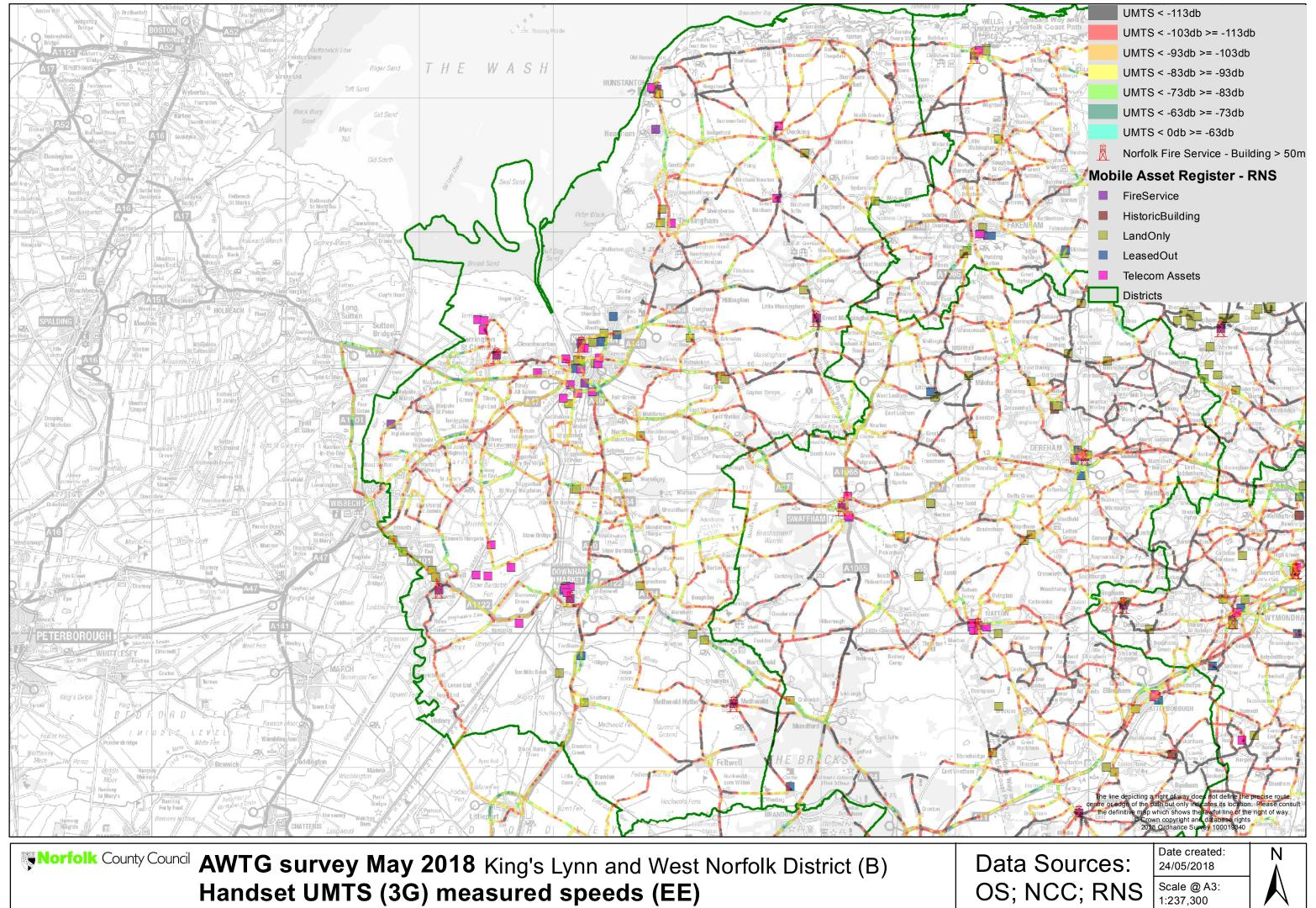
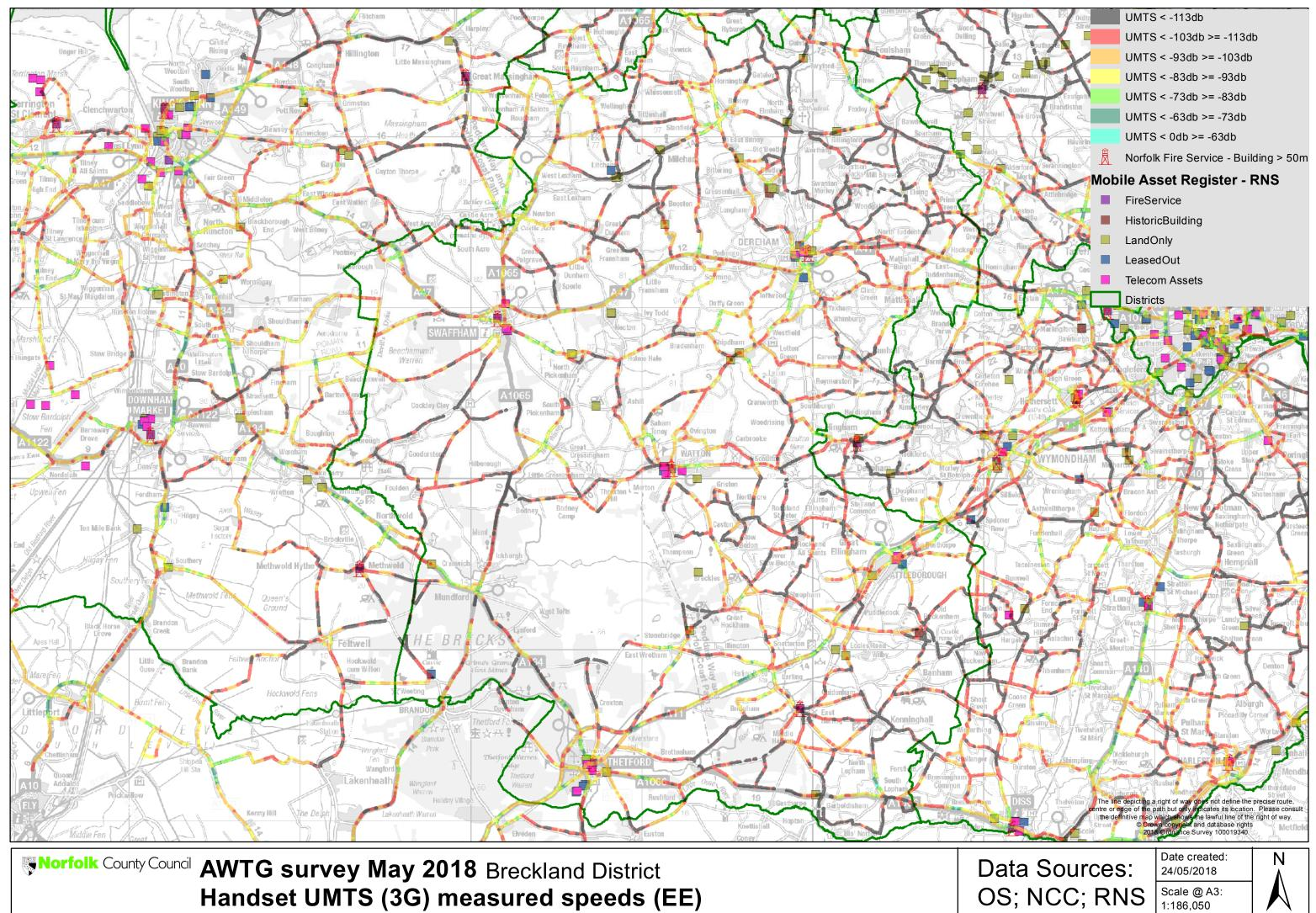


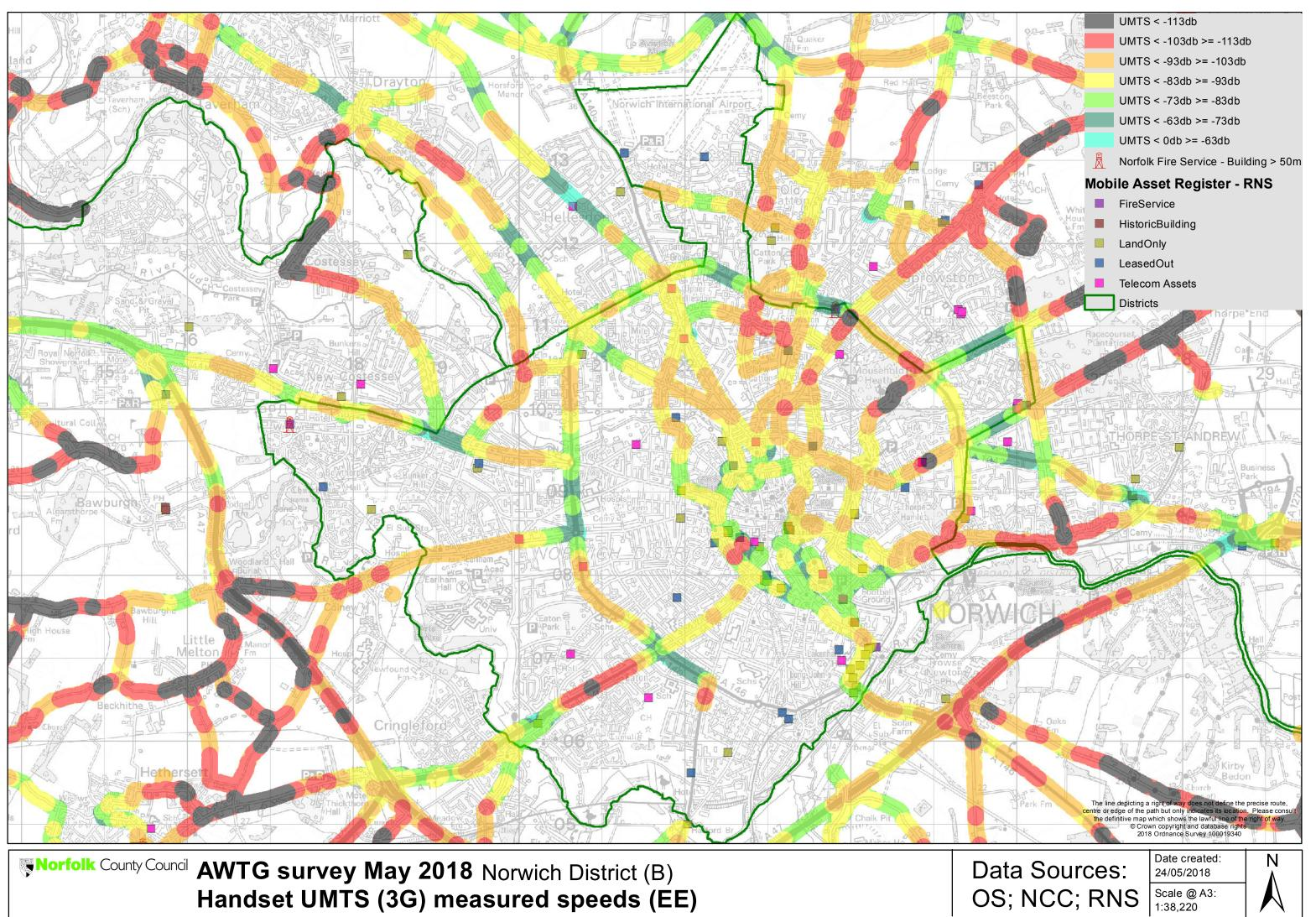
UMTS	S < -113db	
UMT	S < -103db >= -113d	b
UMT	S < -93db >= -103db)
UMT	S < -83db >= -93db	
UMT	S < -73db >= -83db	
UMT	S < -63db >= -73db	
UMT	S < 0db >= -63db	
<u> </u> Norfo	lk Fire Service - Bui	lding > 50m
Mobile Asset Register - RNS		
FireS	ervice	
Histo	ricBuilding	
Land	Only	
Lease	edOut	
Telec	om Assets	
Distri	cts	
Geroby Sands		
Wind Farm		
L .		
YARMOUTH		
ent		
sea		
Sea		
The line depicting a right of way does not define the precise route, centre or edge of the path but only indicates its location. Please consult the definition graph which because the function of the function		
the definitive map which shows the lawful line of the right of way. © Crown copyright and database rights 2018 Ordnance Survey 100019340		
	Date created:	
ata Sources:	24/05/2018	
	Scale @ A3:	
S; NCC; RNS	1:92,580	

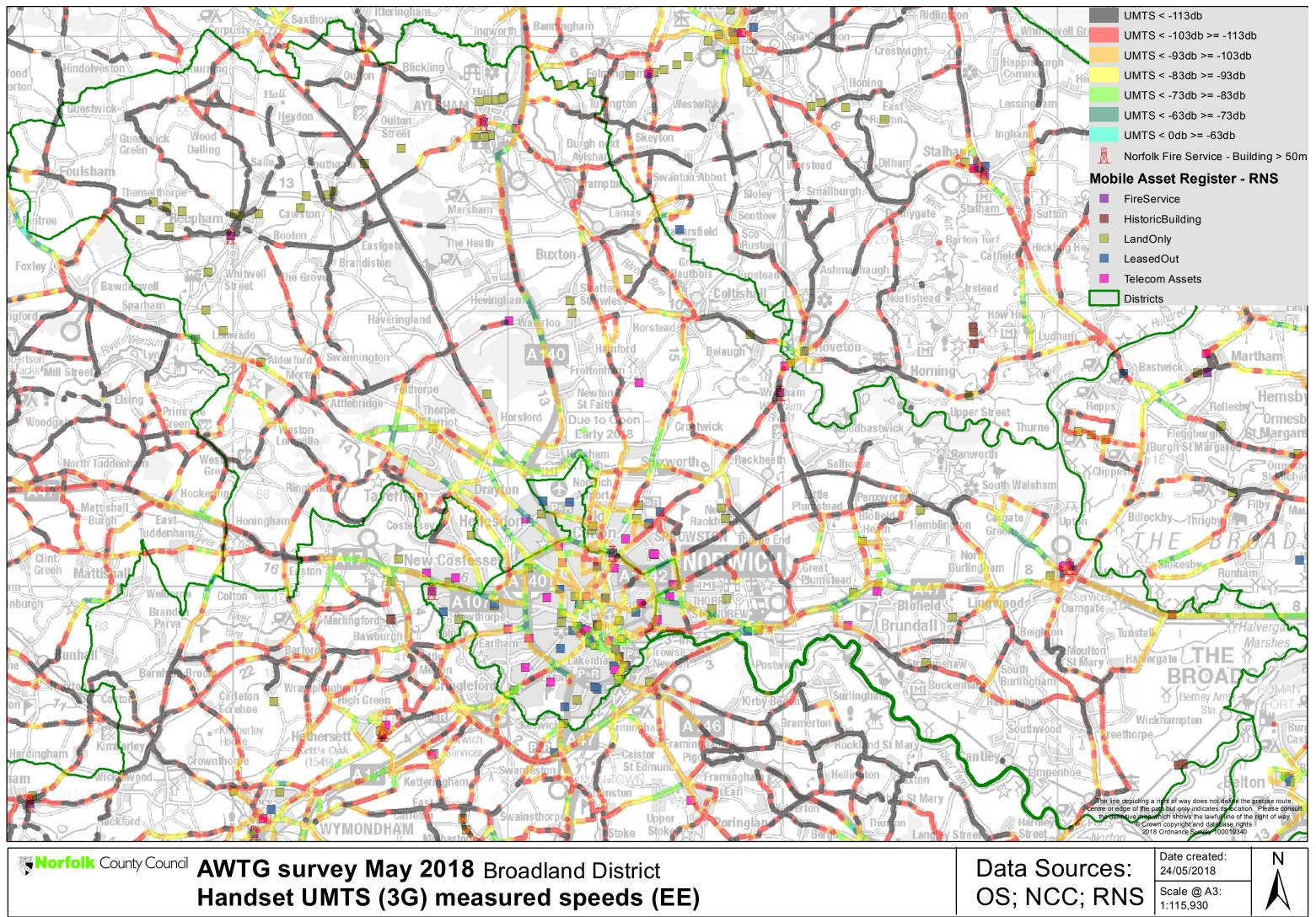


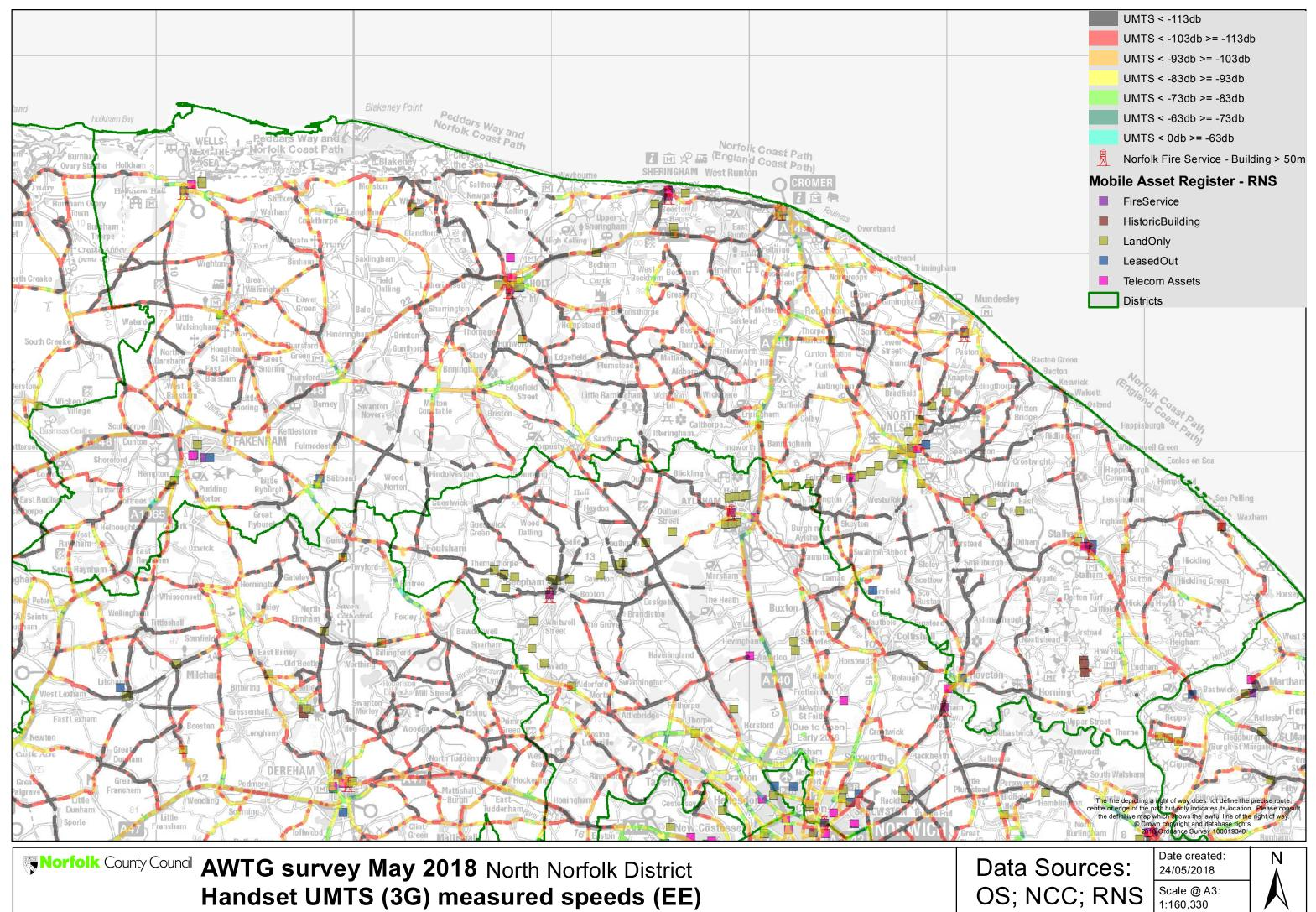




Handset UMTS (3G) measured speeds (EE)







Handset UMTS (3G) measured speeds (EE)